

BOARD OF SUPERVISORS AGENDA ITEM REPORT CONTRACTS / AWARDS / GRANTS

CAward Contract CGrant

Requested Board Meeting Date: April 17, 2018

* = Mandatory, information must be provided

or Procurement Director Award 🗍

*Contractor/Vendor Name/Grantor (DBA):

Arizona State Land Department

*Project Title/Description:

Pima County Fairgrounds Sewer Connection; Acq-0460

*Purpose:

Perpetual Right of Way and Temporary Construction Easement To Construct and Maintain a 4" Sewer Line

*Procurement Method:

Exempt pursuant to Pima County Code 11.04.020.

*Program Goals/Predicted Outcomes:

To provide the legal right to construct and maintain a sewer line

*Public Benefit:

Connected Sewer Line

*Metrics Available to Measure Performance:

Pima County will acquire 6.23 acres in Perpetual Right of Way at a value of \$94,680 and 11.6 acres for a Temporary Construction Easement valued at \$40,485.00, plus associated fees for a total of \$138,005.00. This was paid at auction on 1/30/18.

*Retroactive:

Yes; the perpetual easement is dated to commence September 21, 2017

To: COB - 3.29.18 Ver. 1 195-36

Revised 8/2017

Page 1 of 2 50:01.08 81./62/20 +dat amoond

Contract / Award Information		
Document Type: CTN	Department Code: PW	Contract Number (i.e.,15-123): 18*135
Effective Date: 9/21/2017 Terr	mination Date: 9/20/2042	Prior Contract Number (Synergen/CMS):
Expense Amount: \$*		Revenue Amount: \$ 0.00
*Funding Source(s) required:		
Funding from General Fund?	CYes If Yes \$	%
Contract is fully or partially funded *Is the Contract to a vendor or		☐ Yes ⊠ No
Were insurance or indemnity clau	ises modified?	🗌 Yes 🛛 No
If Yes, attach Risk's approval		
Vendor is using a Social Security	Number?	🗌 Yes 🛛 No
If Yes, attach the required form p		22-73.
		- And the second s
Amendment / Revised Award Ir		
		Contract Number (i.e., 15-123):
		AMS Version No.:
Effective Date:		New Termination Date:
		Prior Contract No. (Synergen/CMS):
		Amount This Amendment: \$
	OYes (No If)	/es \$
*Funding Source(s) required:		
	CYes C No If Y	/es \$ %
Funding from General Fund?		awards) CAward CAmendment
Funding from General Fund? Grant/Amendment Information Document Type:	(for grants acceptance and Department Code:	awards) C Award C Amendment Grant Number (i.e.,15-123):
Funding from General Fund? Grant/Amendment Information Document Type: Effective Date:	(for grants acceptance and Department Code: Termination Date:	awards) C Award C Amendment Grant Number (i.e., 15-123): Amendment Number:
Funding from General Fund? Grant/Amendment Information Document Type: Effective Date:	(for grants acceptance and Department Code: Termination Date:	awards) C Award C Amendment Grant Number (i.e.,15-123):
Funding from General Fund? Grant/Amendment Information Document Type: Effective Date: Match Amount: \$	(for grants acceptance and Department Code: Termination Date: d:	awards) C Award C Amendment Grant Number (i.e., 15-123): Amendment Number: Revenue Amount: \$
Funding from General Fund? Grant/Amendment Information Document Type: Effective Date: Match Amount: \$ *All Funding Source(s) required *Match funding from General F *Match funding from other source	(for grants acceptance and Department Code: Termination Date: d: und? (Yes (No If) rces? (Yes (No If)	awards) C Award C Amendment Grant Number (i.e., 15-123): Amendment Number: Revenue Amount: \$ res \$ %
Funding from General Fund? Grant/Amendment Information Document Type: Effective Date: Match Amount: \$ *All Funding Source(s) required *Match funding from General F *Match funding from other sour *Funding Source:	(for grants acceptance and Department Code: Termination Date: d: und? (Yes (No If) rces? (Yes (No If)	awards) C Award C Amendment Grant Number (i.e., 15-123): Amendment Number: Revenue Amount: \$
Funding from General Fund? Grant/Amendment Information Document Type: Effective Date: Match Amount: \$ *All Funding Source(s) required *Match funding from General F *Match funding from other source	(for grants acceptance and Department Code: Termination Date: d: und? (Yes (No If) rces? (Yes (No If) is funding coming directly	awards) C Award C Amendment Grant Number (i.e., 15-123):
Funding from General Fund? Grant/Amendment Information Document Type: Effective Date: Match Amount: \$ *All Funding Source(s) required *Match funding from General F *Match funding from other sour *Funding Source: *If Federal funds are received, i	(for grants acceptance and Department Code: Termination Date: d: und? Yes No If rces? Yes No If is funding coming directly through other organization	awards) C Award C Amendment Grant Number (i.e., 15-123):
Funding from General Fund? Grant/Amendment Information Document Type: Effective Date: Match Amount: \$ *All Funding Source(s) required *Match funding from General F *Match funding from other sour *Funding Source: 'If Federal funds are received, i Federal government or passed	(for grants acceptance and Department Code: Termination Date: d: und? Yes No If rces? Yes No If is funding coming directly through other organizatio	awards) C Award C Amendment Grant Number (i.e., 15-123):
Funding from General Fund? Grant/Amendment Information Document Type: Effective Date: Match Amount: \$ *All Funding Source(s) required *Match funding from General F *Match funding from other sour *Funding Source: *If Federal funds are received, i Federal government or passed Contact: Neil Konigsberg, Mana	(for grants acceptance and Department Code: Termination Date: d: und? (Yes (No If) rces? (Yes (No If) is funding coming directly through other organization ager vices	awards) C Award C Amendment Grant Number (i.e., 15-123): Amendment Number:
Funding from General Fund? Grant/Amendment Information Document Type: Effective Date: Match Amount: \$ All Funding Source(s) required Match funding from General F Match funding from other sour Funding Source: If Federal funds are received, i Federal government or passed Contact: Neil Konigsberg, Mana Department: Real Property Sen	(for grants acceptance and Department Code: Termination Date: d: und? Yes No If rces? Yes No If is funding coming directly through other organization ager vices Date:	awards) C Award C Amendment Grant Number (i.e., 15-123):

CONTRACT NO. CIN. PW-18-135	
AMENDMENT NO	_

DOCUMENT TITLE: State Land Department Right of Way No. 16-119197

STATE LAND DEPARTMENT STATE OF ARIZONA

2

Right of Way

R/W No. 16-119197

THIS RIGHT OF WAY ("Right of Way") is entered into by and between the State of Arizona (as "Grantor") by and through the Arizona State Land Department and

PIMA COUNTY

("Grantee"). In consideration of payment and performance by the parties of each of the provisions set forth herein, the parties agree as follows:

EXTENT OF DOCUMENT

"Additional Conditions", "Exhibits", and "Appendixes" are an integral part of this document. In case of a conflict between the printed boiler document and the additional conditions, exhibits, or appendixes, the applicable additional condition, exhibit, or appendix shall be considered the governing document and supersede the printed boiler, but only to the extent necessary to implement the additional condition, exhibit, or appendix, and only if the additional condition, exhibit, or appendix does not conflict with governing state or federal law.

ARTICLE 1

SUBJECT LAND

1.1 Grantor grants to Grantee a Right of Way on, over, through, and across the State lands described in Appendix A attached hereto ("Subject Land").

1.2 Grantee makes use of the Subject Land "as is", and Grantor makes no express or implied warranties as to the physical condition of the Subject Land.

ARTICLE 2 TERM

The term of this Right of Way commences on September 21, 2017 2.1 ("Commencement Date"), and runs for a perpetual term ("Expiration Date"), unless sooner canceled or terminated as provided herein or as provided by law. State/Fed/Political Sub//FC R/W 12/05 Rev. 12/2010 1

ARTICLE 3 <u>RENT</u>

. **.** '

3.1 Rental is due in advance for the term of this Right of Way document.

3.2 If the Grantee should fail to pay rental when due, or fail to keep the covenants and agreements herein set forth, the Commissioner, at his option, may cancel said Right of Way or declare the same forfeited in the manner provided by law.

ARTICLE 4 PURPOSE AND USE OF SUBJECT LAND

4.1 The purpose of this Right of Way is the location, construction, operation, and maintenance of:

one (1) 4" underground sewer line

4.2 No material may be removed by Grantee or its contractors without the written approval of the Commissioner.

4.3 Grantee shall not exclude from use the State of Arizona, its lessees or grantees, or the general public the right of ingress and egress over this Right of Way.

4.4 Grantee shall acquire required permits prior to construction, and adhere to all applicable rules, regulations, ordinances, and building codes as promulgated by the local jurisdiction and any applicable State or Federal agencies.

4.5 All use of State land outside the Right of Way must be applied for and authorized in accordance with applicable law.

4.6 Grantee shall not sublet or assign this Right of Way or any portion thereof without the written consent of the Grantor.

4.7 The Grantor retains ownership of the Subject Land. The use of this Right of Way is to be non-exclusive. This Right of Way is sold subject to existing reservations, easements, or rights of way heretofore legally obtained and now in full force and effect.

4.8 When necessary for Grantee's reasonable use of this Right of Way for the purposes for which the grant is made, it shall be deemed to include the rights in, upon, over, and across the described Subject Land to erect, construct, reconstruct, replace, repair, and maintain the facilities authorized by this Right of Way.

4.9 Grantee shall have the right to erect, maintain, and use gates in all fences under the control of the Grantor which now cross or shall hereafter cross said Right of

Way, and to trim, cut, and clear away trees or brush whenever in its judgment the same shall be necessary for the convenient and safe exercise of the right herein provided.

4.10 Grantee shall not fence any portion of this Right of Way unless specifically authorized in the attached additional conditions without prior written consent of Grantor, nor shall Grantee exclude from the use of the surface thereof the State of Arizona or its lessees or grantees as reserved in Paragraph 10.1.

ARTICLE 5 CONFORMITY TO LAW

5.1 This Right of Way is subject to applicable laws and covenants relating to State lands.

ARTICLE 6

CANCELLATION, TERMINATION AND ABANDONMENT

6.1 This Right of Way is subject to cancellation pursuant to A.R.S. § 38-511.

6.2 If at any time the Right of Way ceases to be used for the purpose for which it was granted, it shall become void, and the right to use the Subject Land and all the rights of Grantee hereunder shall revert to the Grantor.

6.3 Upon revocation or termination of the Right of Way, the Grantee shall remove all equipment or facilities and, so far as is reasonably possible, restore and/or rehabilitate the Subject Land to its original condition, and to the satisfaction of the Commissioner.

ARTICLE 7 INDEMNITY

7.1 This provision is pursuant to the July 12, 2000 memorandum issued by the Risk Management Section of the Arizona Department of Administration applicable to all political subdivisions of the State.

Each party (as "indemnitor") agrees to indemnify, defend, and hold harmless the other party (as "indemnitee") from and against any and all claims, losses, liability, costs, or expenses (including reasonable attorneys' fees) (hereinafter collectively referred to as "claims") arising out of bodily injury of any person (including death) or property damage, but only to the extent that such claims which result in vicarious/derivative liability to the indemnitee, are caused by the act, omission, negligence, misconduct, or fault of the indemnitor, its officients, agents, employees, or volunteers.

State/Fed/Political Sub//FC R/W 12/05 Rev. 12/2010

ARTICLE 8 <u>RESERVATIONS; RELINQUISHMENTS</u>

. . .

8.1 Grantor reserves the right to grant other rights in, upon, over, and across the described Subject Land for any purpose whatsoever not inconsistent or incompatible with the use allowed by this indenture, and the Grantee agrees not to exclude the Grantor or its lessees or grantees from the use of the Subject Land herein described.

8.2 Grantor reserves all natural resources, timber, and minerals (including oil or gas) in or upon the described Subject Land, and the right to grant leases, permits, easements, and/or rights of way to extract such resources as provided by law and in a manner not inconsistent or incompatible with Grantee rights hereunder. Where inconsistent or incompatible uses exist, the Grantor will require the applicant therefor to indemnify Grantee for loss it might suffer by reason of such use.

8.3 Grantor reserves the right to relinquish to the United States pursuant to the U.S. Act of August 30, 1890, land needed for irrigation works in connection with a government reclamation project.

ARTICLE 9 LOCATION, CONSTRUCTION AND MAINTENANCE

9.1 Grantee shall ensure full compliance with the terms and conditions of this Right of Way by its agents, employees, and contractors (including sub-contractors of any tier), and the employees of each of them and shall include the terms and conditions in all contracts and sub-contracts which are entered into by any of them.

9.2 Failure or refusal of Grantee's agents, employees, contractors, subcontractors, or their employees to comply with these terms and conditions shall be deemed to be the failure or refusal of Grantee.

ARTICLE 10 NATIVE PLANTS AND CULTURAL RESOURCES

10.1 (a) Pursuant to A.R.S. §§ 41-841 and 41-842, Grantee, Grantee's employees, and Grantee's guests shall not excavate or collect any prehistoric or historic archaeological specimens on the Subject Land without a permit from the Director of the Arizona State Museum and written approval of Grantor pursuant to the terms of this Right of Way. Grantee shall immediately report any unpermitted excavation or collection of archaeological specimens on the Subject Land to the Arizona State Museum and Grantor.

(b) Pursuant to A.R.S. § 41-844, Grantee shall report to the Director of the Arizona State Museum and Grantor any prehistoric or historic archaeological site, or paleontological site, that is discovered on the Subject Land by Grantee, Grantee's employees, or Grantee's guests, and shall, in consultation with the Director of the Arizona State Museum and Grantor, immediately take all reasonable steps to secure the preservation of the discovery.

10.2 (a) Grantee shall not move, use, destroy, cut or remove or permit to be moved, used, destroyed, cut or removed any timber, cactus, native plants, standing trees or products of the land except that which is necessary for the use of the Subject Land, and then only with the prior written approval of Grantor. For undeveloped land, the Grantee must submit a plant survey prior to the removal of any native plant. If the removal or destruction of plants protected under the Arizona Native Plant Law (A.R.S. § 3-901 et seq., or any successor statutes) is necessary to the use of the Subject Land, Grantee shall also obtain the prior written approval of the Arizona Department of Agriculture. In the event the Grantee removes the native plants, the Grantee must pay a vegetation fee to the Grantor and this fee is not a reimbursable improvement.

(b) Grantee is responsible for treatment of all regulated and restricted noxious weeds listed by the Arizona Department of Agriculture.

ARTICLE 11

GRANTEE SHALL PROTECT AND RESTORE THE SUBJECT LAND

11.1 Grantee shall be required, upon completion of Right of Way construction, to make such rehabilitation measures on the State lands, including but not limited to restoration of the surface, revegetation, and fencing as determined necessary by the Grantor.

11.2 Grantee shall conduct all construction and maintenance activities in a manner that will minimize disturbance to all land values including, but not limited to vegetation, drainage channels, and streambanks. Construction methods shall be designed to prevent degradation of soil conditions in areas where such degradation would result in detrimental erosion or subsidence. Grantee shall take such other soil and resource conservation and protection measures on the Subject Land under grant as determined necessary by the Grantor.

11.3 Costs incurred by the Grantee in complying with restoration and rehabilitation requirements, as determined by the Department, on State lands shall be borne by the Grantee.

11.4 Grantee shall conduct its operations on the Subject Land in such a manner as is consistent with good environmental practices. Grantee shall exert reasonable efforts to avoid damage of protected flora, and restore the surface to its condition prior to the occupancy thereof by Grantee.

ARTICLE 12 MISCELLANEOUS

12.1 The described Subject Land shall be used only for the purpose stated in Paragraph 4.1, and as may be further detailed elsewhere in this document.

12.2 This Document is submitted for examination and shall have no binding effect on the parties unless and until executed by the Grantor (after execution by the Grantee), and until a fully executed copy is delivered to the Grantee.

12.3 In the event of a dispute between the parties to this Right of Way, it is agreed to use arbitration to resolve the dispute, but only to the extent required by A.R.S. § 12-1518. In no event shall arbitration be employed to resolve a dispute which is otherwise subject to administrative review by the Department.

12.4 Insurance provisions are intentionally omitted from this Permit pursuant to the July 12, 2000 memorandum issued by the Risk Management Section of the Arizona Department of Administration to all political subdivisions of the State.

12.5 The Grantor does not represent or warrant that access exists over other State lands which intervene respectively between the above Right of Way and the nearest public roadway.

12.6 If for any reason the State of Arizona does not have title to any of the Subject Land described herein, this Right of Way shall be null and void insofar as it relates to the land to which the State has failed to receive title.

12.7 Every obligation of the State under this Right of Way is conditioned upon the availability of funds appropriated or allocated for the payment of such obligation. If funds are not allocated and available for the continuance of this Right of Way, this Right of Way may be terminated by the State at the end of the period for which funds are available. No liability shall accrue to the State in the event this provision is exercised, and the State shall not be obligated or liable for any future payments or any damages as a result of termination under this paragraph.

12.8 The parties agree to be bound by applicable State and Federal rules governing Equal Employment Opportunity, Non-discrimination and Disabilities, including Executive Order No. 2009-09.

12.9 Within 30 days of project completion, Grantee shall submit a completed certificate of construction (copy attached).

State/Fed/Political Sub//FC_R/W 12/05 Rev. 12/2010

ADDITIONAL CONDITIONS 16-119197-00-000 Page 1 of 25

These Additional Conditions are attached to and made a part of the Right of Way boiler plate form (the "Boiler Plate"). The term "Section" when used in these Additional Conditions shall be deemed to refer to the Section numbers of the text in the Boiler Plate. The term "Paragraph" when used in these Additional Conditions shall be deemed to refer to the Paragraph numbers of the text in these Additional Conditions. The term "Right of Way" shall mean the Boiler Plate as supplemented by these Additional Conditions.

1. LEGAL DESCRIPTION, RENT AND PURPOSE

1.1 A legal description and/or a visual depiction of this Right of Way is/are detailed in <u>EXHIBIT A</u> attached hereto. Subject to Grantor's rules and policies then in place, and as a result of construction-related restrictions, Grantor and Grantee may agree to modify the legal description by the Grantee submitting "as built" or "proposed realignment" legal descriptions, depending on the situation, to Grantor for Grantor's review. If approved by Grantor, and additional acreage is impacted, Grantee agrees to pay an appraised or pro-rated charge as Grantor determines is appropriate. No refund will be made for a reduction in acreage.

1.2 Grantor reserves the right to grant additional access rights, or any other rights not in conflict with the rights granted herein, to other parties at the Grantor's sole discretion.

2. CONSTRUCTION, MAINTENANCE AND OPERATION

2.1 Grantee is responsible for complying with all federal, state and local guidelines in regards to the construction, maintenance and operation of this Right of Way grant and its associated appurtenances.

2.2 Prior to construction, and at the request of the Grantor, Grantee shall provide construction plans (no larger than 11" x 17" format) and applicable drainage report(s), engineering infrastructure report(s) or studies, and any Clean Water Act (CWA) Section 401 or 404 documents to the Grantor for the Grantor's review.

2.3 Grantee shall conduct all construction and maintenance activities in a manner that will minimize disturbance to surface features affecting adjacent land values, including, but not limited to, vegetation, drainage channels and stream banks.

2.4 Grantee shall be responsible for controlling noxious weeds as listed by the Arizona Department of Agriculture for the term of this Right of Way. Grantor recommends

ADDITIONAL CONDITIONS 16-119197-00-000 Page 2 of 25

Grantee review Arizona Department of Agriculture website for prohibited and restricted noxious weed rules and regulations.

2.5 Grantee agrees that any rubbish or debris from construction and maintenance work shall be removed and properly disposed of at its expense. Disposal of constructionrelated and maintenance-related materials on State Trust land is strictly prohibited.

2.6 Specific sites where construction and maintenance equipment and vehicles shall not be allowed (e.g. archaeological sites, areas with threatened or endangered species, or fragile watersheds) shall be clearly marked onsite by the Grantee prior to the beginning of any construction, maintenance or other ground disturbing activities. Grantee shall take any and all steps necessary to ensure that these sites are not touched.

2.7 All equipment shall be removed from the site within seven (7) days of project completion.

2.8 Grantee shall be responsible for weed control on disturbed areas within the limits of this Right of Way, and shall be responsible for consultation with the Grantor and/or local authorities for acceptable weed control methods.

2.9 For construction after <u>Commencement Date of this Right of Way</u>: Prior to commencement of construction Grantee shall submit and receive Grantor approval for a plan to restore and rehabilitate disturbed areas remaining once construction has been completed. The plan shall include, but not be limited to, reseeding, reforestation, erosion control, and watershed protection measures.

2.10 For ground disturbance after <u>Commencement Date of this Right of Way</u>: All rock brought to the surface along with topsoil and overburden from the affected State Trust lands shall be salvaged and stockpiled separately in a manner that replacement shall utilize one hundred (100%) percent of the materials upon completion of construction. Excess rock unsuitable for scattering shall be disposed of in a manner and location that is authorized by the Grantor.

2.11 Grantee shall maintain the Right of Way grant area in the manner described above during the term of this easement. Grantee agrees to complete any necessary restoration and rehabilitation to the satisfaction of the Grantor within ninety (90) days of written notification of non-compliance, or such longer period of time as mutually determined to be necessary to restore and/or rehabilitate subject land.

ADDITIONAL CONDITIONS 16-119197-00-000 Page 3 of 25

3. ENVIRONMENTAL MATTERS AND INDEMNITY

The following conditions shall supplement the terms and provisions governing environmental matters as set forth in the Right of Way boiler to which these Conditions are stated below.

3.1 For purposes of this Right of Way, the term "Environmental Laws" shall include but not be limited to any relevant federal, state or local environmental laws, and the regulations, rules and ordinances, relating to environmental matters, and publications promulgated pursuant to the local, state, and federal laws and any rules or regulations relating to environmental matters. For the purpose of this Right of Way, the term "Regulated Substances" shall include but not be limited to substances defined as "regulated substance", "solid waste", "hazardous waste", "hazardous materials", "hazardous substances", "toxic materials", "toxic substances", "insert materials", "pollutants", "toxic pollutants", "herbicides", "fungicides", "rodenticides", "insecticides", "contaminants", "pesticides", "asbestos", "environmental nuisance", "criminal littering", or "petroleum products" as defined in Environmental Laws.

3.2 Grantee shall strictly comply with all Environmental Laws, including, without limitation, water quality, air quality; and handling, transportation, storage, treatment, or disposal of any Regulated Substance on, under, or from the Subject Land. Without limiting the foregoing, compliance includes that Grantee shall: (1) comply with all reporting obligations imposed under Environmental Laws; (2) obtain and maintain all permits required by Environmental Laws, and provide a copy to Grantor within ten (10) business days of receipt of the Right of Way; (3) provide copies of all documentation required by Environmental Laws to Grantor within ten (10) business days of Grantee's submittal and/or receipt of the documentation; (4) during the term of Right of Way, provide copies of all information it receives or obtains regarding any and all environmental matters relating to the Subject Land, including but not limited to environmental audits relating to the Subject Land regardless of the reason for which the information was obtained or whether or not the information was required by Environmental Laws; (5) prevent treatment, storage, disposal, handling or use of any Regulated Substances within the Subject Land without prior written authorization from Grantor.

3.3 Grantee at all times shall employ or designate an existing employee (the "Designated Compliance Officer") who is responsible for knowing all Environmental Laws affecting Grantee and Grantee's business and monitoring Grantee's continued compliance with applicable Environmental Laws. Upon request by Grantor, Grantee shall make the

ADDITIONAL CONDITIONS 16-119197-00-000 Page 4 of 25

. ! •

Designated Compliance Officer available to discuss Grantee's compliance, answer any questions, and provide such reports and confirming information as Grantor may reasonably request.

3.4 At any time, Grantor may request Grantee to provide an environmental audit of the Subject Land performed by an Arizona registered professional engineer or an Arizona registered geologist. Grantee shall pay the entire cost of the audit.

3.5 Hazardous material generated (motor oil, paint, etc.) shall be disposed of properly or used in a way which will minimize impact on vegetation.

3.6 At any time, during the term of the Right of Way, Grantor may require Grantee to obtain one Phase I environmental assessment of the Subject Land performed by an Arizona registered professional engineer or an Arizona registered geologist. If based upon the Phase I environmental assessment or its own independent investigation, Grantor identifies any possible violation of Environmental Laws or the terms of this Right of Way, Grantor may require Grantee to conduct additional environmental assessments as Grantor deems appropriate for the purpose of ensuring that the Subject Land are in compliance with Environmental Laws. The Phase I assessment, or any other assessment required by Grantor, shall be obtained for the benefit of both Grantee and Grantor. A copy of the Phase I report shall be provided both to Grantee and Grantor. Grantor, in its sole discretion, shall have the right to require Grantee to perform additional assessments of any damage to the Subject Land arising out of any violations of Environmental Laws. If Grantee fails to obtain any assessments required by Grantor, Grantee shall pay the entire costs of any and all assessments required by Grantor, notwithstanding the expiration or termination of the Right of Way.

3.7 Prior to the termination of the Right of Way, Grantee shall restore the Subject Land by removing any and all Regulated Substances. In addition, the restoration shall include, but not be limited to, removal of all waste and debris deposited by Grantee. If the Subject Land or any portions thereof are damaged or destroyed from the existence or presence of any Regulated Substance or if the Subject Land or any portions thereof are damaged or destroyed in any way relating to or arising out of the removal, treatment, storage, disposition, mitigation, cleanup or remedying of any Regulated Substance, Grantee shall arrange, at its expense, for the repair, removal, remediation, restoration, and reconstruction to the Subject Land to the original condition existing on the date that Grantee first occupied the Parcel, to the satisfaction of Grantor. In any event, any damage, destruction, or restoration by Grantee shall not relieve Grantee from its obligations and

ADDITIONAL CONDITIONS 16-119197-00-000 Page 5 of 25

liabilities under this Right of Way. Grantee's restoration obligations under this Section shall survive the expiration or the termination of the Right of Way.

3.8 Grantee shall defend, indemnify and hold Grantor harmless from and against any and all liability, obligations, losses, damages, penalties, claims, environmental response and cleanup costs and fines, and actions, suits, costs, taxes, charges, expenses and disbursements, including legal fees and expenses of whatever kind or nature (collectively, "claims" or "damages") imposed on, incurred by, or reserved against Grantor in any way relating to or arising out of any non-compliance with any Environmental Laws, the existence or presence of any Regulated Substance, on, under, or from the Subject Land, and any claims or damages in any way relating to or arising out of the removal, treatment, storage, disposition, mitigation, cleanup or remedying of any Regulated Substance on, under, or from the Subject Land by Grantee, its agents, contractors, or subcontractors.

3.9 This indemnity shall include, without limitation, claims or damages arising out of any and all violations of Environmental Laws regardless of any real or alleged fault, negligence, willful misconduct, gross negligence, breach of warranty, or strict liability on the part of any of the indemnitees. This indemnity shall survive the expiration or termination of this Right of Way and/or transfer of all or any portion of the Subject Land and shall be governed by the laws of the State of Arizona.

3.10 In the event any action or claim is brought or asserted against Grantor which is or may be covered by this indemnity, Grantee shall fully participate, at Grantee's expense, in the defense of the action or claim including but not limited to the following: (1) the conduct of any required cleanup, removal or remedial actions and/or negotiations, (2) the conduct of any proceedings, hearings, and/or litigation, and (3) the negotiation and finalization of any agreement or settlement. Grantor shall retain the right to make all final decisions concerning the defense. Grantee's obligations to participate in the defense under this Section shall survive the expiration or termination of the Right of Way.

4. CULTURAL RESOURCES AND NATIVE PLANTS

4.1 Prior to any ground disturbance in areas not previously subject to a cultural resources survey, Grantee shall arrange for a permittee of the Arizona State Museum to inspect the area for cultural, historical, and paleontological remains and submit two copies and a PDF copy of the inspection report to the Arizona State Land Department Archaeology Section for review and approval.

ADDITIONAL CONDITIONS 16-119197-00-000 Page 6 of 25

2.1

4.2 Provided any cultural resources are discovered, Grantee shall avoid the resource or submit a plan for data recovery. Archaeological surveys and/or site mitigation must be conducted in accordance with the rules and regulations promulgated by the Director of the Arizona State Museum. In the event additional archaeological resources are detected by Grantee after receipt of archaeological clearance, all work shall cease and notification shall be given to the Director of the Arizona State Museum. State Museum, as well as the Arizona State Land Department Cultural Resources Manager. Ground disturbing activities include, but are not limited to; blading, grading, or widening roads, pole replacement, pull-sites, temporary construction easements, or any other activity that will disturb the topsoil.

4.3 In the event that any archaeological, paleontological, or historical site or object, or Human remains or funerary object that is at least fifty years old is discovered during ground disturbing activities, the work shall cease and the grantee shall notify the Director of the Arizona State Museum pursuant to A.R.S. §41-844, and Arizona State Land Department Cultural Resources Section Manager.

4.4 Grantee shall supply Grantor with any documentation required to consult with the State Historic Preservation Office, as required pursuant to the State Historic Preservation Act (A.R.S. § 41-861 et seq).

4.5 Prior to any ground disturbance, and at the request of Grantor, Grantee agrees to conduct and submit a plant inventory/plant salvage plan to the Grantor. Payment will be required prior to any ground disturbance for any flora cut, removed and/or destroyed.

4.6 If vegetation is authorized by Grantor to be removed and/or destroyed, and prior to any ground disturbance, Grantee agrees to file the appropriate Notice of Intent to Clear Land in accordance with A.R.S. § 3-905 <u>Destruction of Native Plants by State</u>.

4.7 Grantee shall preserve or relocate all protected plants, if viable and feasible, on or adjacent to the work site that will not interfere with the work required.

4.8 Grantee shall only remove protected plants when specifically authorized to do so, and avoid damaging vegetation that will remain in place. If the Grantee or its contractors are authorized to remove any protected plants from State Trust land for replanting off of State Trust land, a permit from the Department of Agriculture is required.

ADDITIONAL CONDITIONS 16-119197-00-000 Page 7 of 25

4.9 Grantee shall contact the Arizona Department of Agriculture for further information or permit requirements related to native protected plants.

4.9.1 A survey may be required to determine if protected plants are present and if plants must be salvaged. Grantee shall contact the Arizona Department of Agriculture at least sixty (60) days before commencement of any salvage work.

4.10 Grantee shall minimize the removal of existing vegetation within the project area to the greatest extent possible.

4.11 Grantee shall salvage or replant cactus and other protected plants.

4.12 Grantee is prohibited to blade, scrape or remove any existing vegetation without authorization from Grantor.

5. SERVICE / ACCESS ROADS

4 **5** .

5.1 Grantee shall acquire any permits necessary prior to the construction and maintenance of its service roads. Grantee shall construct new service roads with widths as narrow as possible.

5.2 Material for service road construction and maintenance (i.e. fill dirt, sand and gravel, etc.) may not be acquired from State Trust lands without the proper permits and authorization.

5.3 Service roads shall be maintained in substantially the same condition as they exist at the time the Right of Way is issued except, if not drivable, they may be made drivable.

5.4 Grantee shall not fence nor gate the service roads without the prior written permission of the Grantor.

5.5 The service roads shall only be used by the Grantee in conjunction with said Right of Way grant and associated appurtenances.

5.6 Grantee shall avoid using service roads during wet weather or when too soft to travel over. The soil shall be deemed too wet to adequately support equipment if such equipment creates ruts in excess of six (6) inches deep.

ADDITIONAL CONDITIONS 16-119197-00-000 Page 8 of 25

1

5.7 Maintenance of the service roads may include dust control measures for the term of this Right of Way.

6. TEMPORARY CONSTRUCTION EASEMENTS

6.1 Issuance of this power line Right of Way includes a temporary construction easement ("T.C.E.") associated with the purpose of this Right of Way.

6.2 The use of the T.C.E. (See EXHIBIT B) shall be allowed for a total onsite period of 12 months from Commencement Date.

6.3 The T.C.E. shall expire upon the earlier of a.) the finalization of construction for this Right of Way, or b.) the term use of the site described in Paragraph 8.2 above.

6.4 No equipment will be parked overnight nor any material stored on the T.C.E. without the prior written approval of the Grantor.

6.5 Fencing of the T.C.E. is not allowed without the prior written approval of the Grantor.

6.6 All activity on the T.C.E. will be subject to the provisions of this Right of Way including, but not limited to, restoration of the land impacted by the T.C.E. upon its expiration as detailed in Section 6.3 of the Boiler Plate.

6.7 Grantee must contact the Grantor in writing if the Grantee requires an extension of this T.C.E. Any extension of the T.C.E. may require an additional payment.

7. EXISTING LESSEES

7.1 Grantee shall keep all gates closed and ensure its contractors do the same. Grantor reserves the right to require cattle guards if Grantor determines gates are being left open or fencing has been removed or damaged by the Grantee, its employees or contractors.

7.2 Any grazing-related improvements removed or damaged due to construction, operation and maintenance of this Right of Way shall be replaced and/or reconstructed immediately. Cost of replacement and reconstruction shall be the responsibility of the Grantee.

ADDITIONAL CONDITIONS 16-119197-00-000 Page 9 of 25

7.3 Grantee shall provide Grantor with documentation of the surface lessee's consent prior to making any alterations to existing improvements.

7.4 If construction or maintenance occurs during periods of livestock grazing, Grantee will take necessary measures to insure livestock protection and containment.

7.4.1 Grantee agrees to notify Grazing Lessee(s) 30 days prior to beginning construction or maintenance, and inquire as to the presence/absence of livestock.

8. MISCELLANEOUS

8.1 The Grantee, or its successors or assigns, shall relocate that portion(s) of the underground sewer line, and any associated appurtenances or portion(s) thereof associated with or affecting Rights of Way (together, the "Rights of Way"), if any Lessee, Grantee and/or Permittee of the Leases, Rights of Way and/or Permits determines in its reasonable discretion that relocation is necessary to effectuate the purpose(s) of Leases, Rights of Way and/or Permits during the term of this Right of Way. Grantee shall not be responsible for any costs associated with the relocation of its underground sewer line or any associated appurtenances.

8.2 Grantee shall not alter nor cause ponding, nor any damage up or down stream of any water crossing.

8.3 No altering of existing drainages or drainage structures is authorized under this instrument.

8.4 If any provision or agreement of this Right of Way is found invalid by any tribunal, such invalidity shall not affect the validity of the remaining provisions hereof.

8.5 The following provision shall be deemed added at the end of Section 6.2 of Article 6 of the Right of Way to which these Additional Conditions are attached as if set forth therein verbatim:

"Any violation by Grantee of any of the terms of this Right of Way constitutes a breach. Upon a breach by Grantee which is not cured within sixty (60) days after the date a notice of breach is sent by certified mail to Grantee to the most recent address for Grantee as shown in the files of Grantor, this Right of Way shall become void and the right to use the Subject Land and all of the rights of

ADDITIONAL CONDITIONS 16-119197-00-000 Page 10 of 25

1.1

, † ***

Grantee hereunder shall revert to Grantor at the expiration of the aforesaid sixty (60) day period."

8.6 Attached hereto as <u>EXHIBIT C</u> is an insurance rider which shall supplement the terms and provisions governing insurance as set forth in the Right of Way form to which these Additional Conditions are attached. Grantor reserves the right to amend <u>EXHIBIT C</u> as and when the Arizona Department of Administration requires revisions to the insurance requirements applicable to Arizona State Trust Land.

9. EXHIBITS

9.1 The following exhibits are attached to these Additional Conditions and made a part hereof:

<u>EXHIBIT A</u>	Legal Description and/or Visual Depiction of Right of Way
<u>EXHIBIT B</u>	Legal Description and/or Visual Depiction of Temporary
	Construction Easement
<u>EXHIBIT C</u>	Insurance Rider

Y SIGNATURE BELOW, ALL TERMS ARE AGREED TO AND ACCEPTED BY GRANTEE

By: _____

Title:_____

Date:_____

[Remainder of this page left blank intentionally]

ADDITIONAL CONDITIONS 16-119197-00-000 Page 11 of 25

EXHIBIT A - LEGAL DESCRIPTION AND/OR VISUAL DEPICTION OF RIGHT OF WAY

A 40.00 foot wide strip of land within a portion of Section 34, Township 15 South, Range 15 East, Gila & Salt River Meridian, Pima County, Arizona, said strip being 20.00 feet on each side of the following described centerline:

COMMENCING at a 2" iron cap pipe, stamped "1/4 SEC. 34", at the South quarter corner of said Section 34 to which a 1-1/2" aluminum cap pipe, down 5", stamped "SC TGE - 33|34 -

3

RLS 10848", at the Southwest corner of said Section 34 bears South 89°33'37" West a distance of 2,643.14 feet;

THENCE along the South line of said Section 34 South 89°33'37" West a distance of 227.01 feet;

THENCE North 00°26'23" West a distance of 75.00 feet to the North line of Rocket Stravenue as recorded in Book 15 of Road Maps at Page 66, in the Office of the County Recorder, Pima County, Arizona, said point being the POINT OF BEGINNING;

THENCE North 02°16'37" West a distance of 464.08 feet to a point on a line 20.0' Southwest of and parallel with the Southwest line of Interstate 10 as shown on ADOT Results of Survey, Project #010 PM 265 H6373 OIR, dated 06-10;

THENCE along said parallel line North 54°10'07" West a distance of 1756.14 feet;

THENCE North 35°49'53" East a distance of 20.00 feet to a point on the Southwest line of Interstate 10, to which a 3" AHD aluminum cap survey monument with angle iron marked "650+50" bears North 54°10'07" West a distance of 20.00 feet;

THENCE North 35°49'53" East a distance of 399.99 feet to a point on the Northeast line of said Interstate 10;

THENCE continue North 35°49'53" East a distance of 179.87 feet;

THENCE North 00°28'35" West a distance of 604.09 feet to a point on a line 20.00' East of and parallel with the East line of Lot 11 of Interstate Commerce Park Lots 1 through 12, as recorded in Book 63 of Maps & Plats at Page 22, in the Office of the County Recorder, Pima County, Arizona;

ADDITIONAL CONDITIONS 16-119197-00-000 Page 12 of 25

EXHIBIT A - LEGAL DESCRIPTION AND/OR VISUAL DEPICTION OF RIGHT OF WAY

THENCE continue along said parallel line North 00°28'35" West a distance of 699.62 feet;

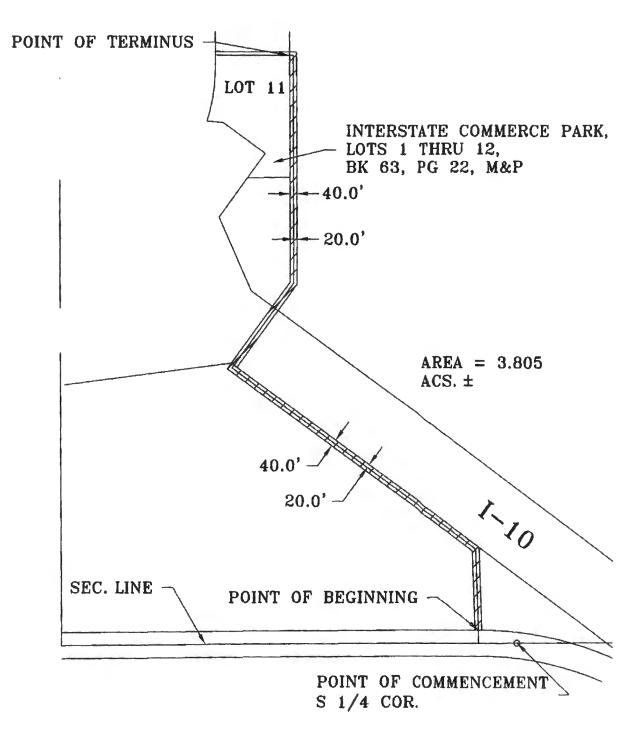
THENCE North 89°59'31" West a distance of 20.00 feet to the POINT OF TERMINUS of said centerline on the East line of said Lot 11;

The sidelines of said 40.00 foot wide strip to be lengthened or shortened to intersect with the North line of said Rocket Stravenue at the Point of Beginning and the East line of said Lot 11 at the Point of Terminus and to meet at all angle points.

ADDITIONAL CONDITIONS 16-119197-00-000 Page 13 of 25

٠¢.,

EXHIBIT A - LEGAL DESCRIPTION AND/OR VISUAL DEPICTION OF RIGHT OF WAY



ADDITIONAL CONDITIONS 16-119197-00-000 Page 14 of 25

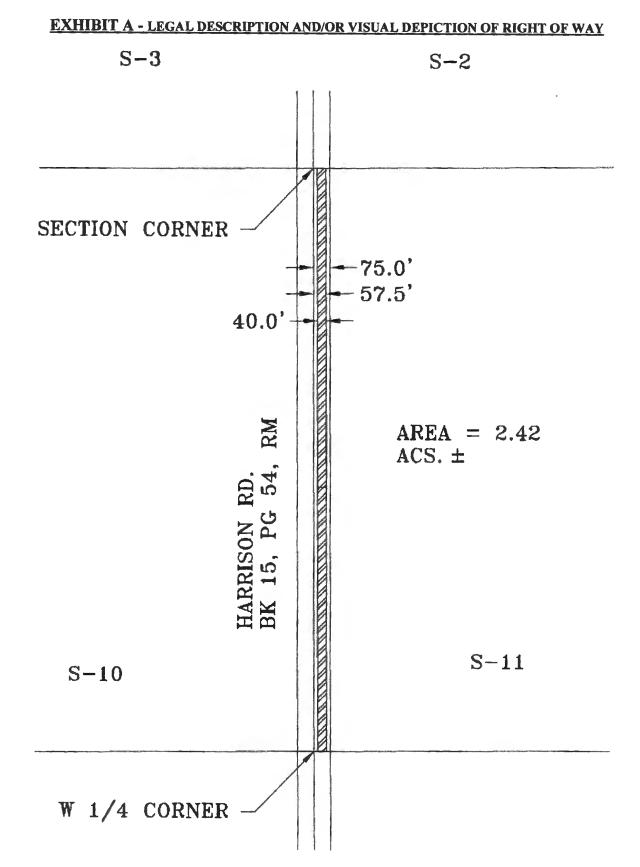
EXHIBIT A - LEGAL DESCRIPTION AND/OR VISUAL DEPICTION OF RIGHT OF WAY

A 40.00 foot wide strip of land within a portion of Harrison Road as recorded in Book 15 of Road Maps at Page 54, in the Office of the County Recorder, Pima County, Arizona, and also within a portion of Section 11, Township 16 South, Range 15 East, Gila & Salt River Meridian, Pima County, Arizona, said strip being more particularly described as follows:

The east 40.00 feet of the west 57.50 feet of the north half of said Section 11.

ADDITIONAL CONDITIONS 16-119197-00-000 Page 15 of 25

٠.



ADDITIONAL CONDITIONS 16-119197-00-000 Page 16 of 25

EXHIBIT B LEGAL DESCRIPTION AND/OR VISUAL DEPICTION OF TEMPORARY CONSTRUCTION EASEMENT

A 80.00 foot wide strip of land within a portion of Section 34, Township 15 South, Range 15 East, Gila & Salt River Meridian, Pima County, Arizona, said strip being 40.00 feet on each side of the following described centerline:

COMMENCING at a 2" iron cap pipe, stamped "1/4 SEC.34", at the South quarter corner of said Section 34 to which a 1-1/2" aluminum cap pipe, down 5", stamped "SC TGE - $\frac{33|34}{3}$ - $\frac{3}{3}$

RLS 10848", at the Southwest corner of said Section 34 bears South 89°33'37" West a distance of 2,643.14 feet;

THENCE along the South line of said Section 34 South 89°33'37" West a distance of 227.01 feet;

THENCE North 00°26'23" West a distance of 75.00 feet to the North line of Rocket Stravenue as recorded in Book 15 of Road Maps at Page 66, in the Office of the County Recorder, Pima County, Arizona, said point being the POINT OF BEGINNING;

THENCE North 02°16'37" West a distance of 464.08 feet to a point on a line 20.0' Southwest of and parallel with the Southwest line of Interstate 10 as shown on ADOT Results of Survey, Project #010 PM 265 H6373 OIR, dated 06-10;

THENCE along said parallel line North 54°10'07" West a distance of 1756.14 feet;

THENCE North 35°49'53" East a distance of 20.00 feet to a point on the Southwest line of Interstate 10, to which a 3" AHD aluminum cap survey monument with angle iron marked "650+50" bears North 54°10'07" West a distance of 20.00 feet;

THENCE North 35°49'53" East a distance of 399.99 feet to a point on the Northeast line of said Interstate 10;

THENCE continue North 35°49'53" East a distance of 179.87 feet;

THENCE North 00°28'35" West a distance of 604.09 feet to a point on a line 20.0' East of and parallel with the East line of Lot 11 of Interstate Commerce Park Lots 1 through 12, as recorded in Book 63 of Maps & Plats at Page 22, in the Office of the County Recorder, Pima County, Arizona, to the POINT OF TERMINUS of said 80 foot wide strip and the BEGINNING of a 60 foot wide strip being 40 feet east of and 20 feet west of the following described centerline;

ADDITIONAL CONDITIONS 16-119197-00-000 Page 17 of 25

44,

EXHIBIT B LEGAL DESCRIPTION AND/OR VISUAL DEPICTION OF TEMPORARY CONSTRUCTION EASEMENT

THENCE continue along said parallel line North 00°28'35" West a distance of 699.62 feet;

THENCE North 89°59'31" West a distance of 20.00 feet to the POINT OF TERMINUS of said centerline on the East line of said Lot 11;

The sidelines of said 80.00 foot wide strip to be lengthened or shortened to intersect with the North line of said Rocket Stravenue, the South and East lines of said Lot 11 and to meet at all angle points.

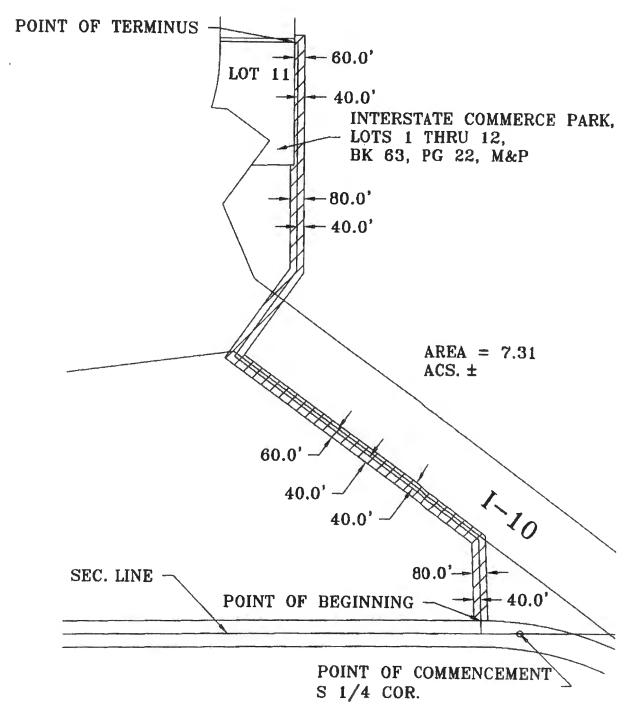
ADDITIONAL CONDITIONS

۰.

16-119197-00-000 Page 18 of 25

EXHIBIT B

LEGAL DESCRIPTION AND/OR VISUAL DEPICTION OF TEMPORARY CONSTRUCTION EASEMENT



ADDITIONAL CONDITIONS 16-119197-00-000 Page 19 of 25

EXHIBIT B

LEGAL DESCRIPTION AND/OR VISUAL DEPICTION OF TEMPORARY CONSTRUCTION EASEMENT

A 75.00 foot wide strip of land within a portion of Harrison Road as recorded in Book 15 of Road Maps at Page 54, in the Office of the County Recorder, Pima County, Arizona, and being within a portion of Section 11, Township 16 South, Range 15 East, Gila & Salt River Meridian, Pima County, Arizona, said strip being more particularly described as follows:

The west 75.00 feet of the north half of said Section 11.

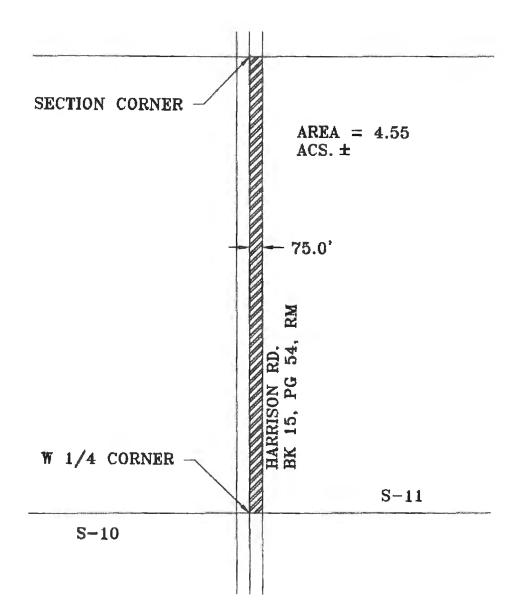
* #₂

ADDITIONAL CONDITIONS 16-119197-00-000 Page 20 of 25

* #

* Ø₁





ADDITIONAL CONDITIONS 16-119197-00-000 Page 21 of 25

٠. 4,

EXHIBIT C INSURANCE RIDER TO STATE LAND DEPARTMENT

This Rider is attached to and made a part of the above-referenced Right of Way as if set forth therein verbatim.

R-1 <u>Indemnity</u>. Each party (as "Indemnitor") agrees to indemnify, defend, and hold harmless the other party (as "Indemnitee") from and against any and all claims, losses, liability, costs, or expenses (including reasonable attorney's fees) (hereinafter collectively referred to as "Claims") arising out of bodily injury of any person (including death) or property damage, but only to the extent that such Claims which result in vicarious/derivative liability to the Indemnitee are caused by the act, omission, negligence, misconduct, or other fault of the Indemnitor, its officers, officials, agents, employees, or volunteers.

In addition, Grantee shall cause its contractor(s) and subcontractors, if any, to indemnify, defend, save and hold harmless the State of Arizona, any jurisdiction or agency issuing any permits for any work arising out of this Agreement, and their respective directors, officers, officials, agents, and employees (hereinafter referred to as "Indemnitee") from and against any and all claims, actions, liabilities, damages, losses, or expenses (including court costs, attorneys' fees, and costs of claim processing, investigation and litigation) (hereinafter referred to as "Claims") for bodily injury or personal injury (including death), or loss or damage to tangible or intangible property caused, or alleged to be caused, in whole or in part, by the negligent or willful acts or omissions of Grantee's contractor or any of the directors, officers, agents, or employees or subcontractors of such contractor. This indemnity includes any claim or amount arising out of or recovered under the Workers' Compensation Law or arising out of the failure of such contractor to conform to any federal, state or local law, statute, ordinance, rule, regulation or court decree. It is the specific intention of the parties that the Indemnitee shall, in all instances, except for Claims arising solely from the negligent or willful acts or omissions of the Indemnitee, be indemnified by such contractor from and against any and all claims. It is agreed that such contractor will be responsible for primary loss investigation, defense and judgment costs where this indemnification is applicable.

R-2 Insurance Requirements for Any Contractors Used by a Party to this Right of Way. (Note: this applies only to Contractors used by a governmental entity, not to the governmental entity itself.) The insurance requirements herein are minimum requirements and in no way limit the indemnity covenants contained in this Right of Way. The State of Arizona in no way warrants that the minimum limits contained herein are sufficient to protect the governmental entity or Contractor from liabilities that might arise out of the performance of the work under this Right of Way by the Contractor, his agents, representatives, employees or subcontractors, and Contractor and the governmental entity are free to purchase additional insurance.

ADDITIONAL CONDITIONS 16-119197-00-000 Page 22 of 25

A. <u>Minimum Scope and Limits of Insurance</u>. Contractor shall provide coverage with limits of liability not less than those stated below.

1. <u>Commercial General Liability - Occurrence Form.</u>

Policy shall include bodily injury, property damage, personal and advertising injury and broad form contractual liability.

General Aggregate:	\$2,000,000.00
Products-Completed Operations Aggregate:	\$1,000,000.00
Personal and Advertising Injury:	\$1,000,000.00
Each Occurrence:	\$1,000,000.00
Blanket Contractual Liability-Written and Oral:	\$1,000,000.00
Damage to Rented Premises:	\$ 50,000.00
Each Occurrence	\$1,000,000.00

The policy shall be endorsed to include the following additional insured language: "The State of Arizona, its departments, agencies, boards, commissions, universities and its officers, officials, agents, and employees shall be named as additional insureds with respect to liability arising out of the activities performed by or on behalf of the Contractor." Such additional insured shall be covered to the full limits of liability purchased by the Contractor, even if those limits of liability are in excess of those required by this Right of Way.

Policy shall contain a waiver of subrogation endorsement in favor of the State of Arizona, its departments, agencies, boards, commissions, universities and its officers, officials, agents, and employees for losses arising from work performed by or on behalf of the Contractor.

2. <u>Business Automobile Liability</u>. Bodily Injury and Property Damage for any owned, hired, and/or non-owned vehicles used in the performance of this Right of Way.

• Combined Single Limit (CSL) \$1,000,000

a. The policy shall be endorsed to include the following additional insured language: "The State of Arizona, its departments, agencies, boards, commissions, universities and its officers, officials, agents, and employees shall be named as additional insureds with respect to liability arising out of the activities performed by or on behalf of the Contractor, involving automobiles owned, leased, hired or borrowed by the Contractor". Such additional insured shall be covered to the full limits of liability purchased by the Contractor, even if those limits of liability are in excess of those required by this Right of Way.

ADDITIONAL CONDITIONS 16-119197-00-000 Page 23 of 25

b. Policy shall contain a waiver of subrogation endorsement in favor of the State of Arizona, its departments, agencies, boards, commissions, universities and its officers, officials, agents, and employees for losses arising from work performed by or on behalf of the Contractor.

c. Policy shall contain a severability of interest provision.

IF GRANTEE HAS CERTIFIED IN THE APPLICATION ADDENDUM FOR THIS RIGHT OF WAY THAT GRANTEE WILL NOT BE ENGAGED IN THE CONDUCT OF BUSINESS WITHIN THE SUBJECT LAND GRANTEE SHALL NOT BE REQUIRED TO CARRY THE FOREGOING BUSINESS AUTOMOBILE LIABILITY INSURANCE.

3. Worker's Compensation and Employers' Liability.

Workers' Compensation	Statutory	
Employers' Liability		
Each Accident	\$ 500,000	
Disease – Each Employee	\$ 500,000	
Disease – Policy Limit	\$1,000,000	

a. Policy shall contain a waiver of subrogation endorsement in favor of the State of Arizona, its departments, agencies, boards, commissions, universities and its officers, officials, agents, and employees for losses arising from work performed by or on behalf of the Contractor.

b. This requirement shall not apply to: Separately, EACH contractor or subcontractor exempt under A.R.S. § 23-901, AND when such contractor or subcontractor executes the appropriate waiver (Sole Proprietor/Independent Contractor) form.

GRANTEE HAS CERTIFIED IN THE APPLICATION ADDENDUM FOR THIS RIGHT OF WAY THAT GRANTEE WILL NOT BE ENGAGED IN THE CONDUCT OF BUSINESS WITHIN THE SUBJECT LAND GRANTEE SHALL NOT BE REQUIRED TO CARRY THE FOREGOING WORKER'S COMPENSATION AND EMPLOYERS' LIABILITY INSURANCE.

B. <u>Additional Insurance Requirements</u>. The policies are to contain, or be endorsed to contain, the following provisions:

1. The Contractor's policies shall stipulate that the insurance afforded the Contractor shall be primary insurance and that any insurance carried by the Department, its agents, officials, employees or the State of Arizona shall be excess and not contributory insurance, as provided by A.R.S § 41-621 (E).

2. The Contractor's insurance shall apply separately to each insured against whom claim is made or suit is brought, except with respect to the limits of the insurer's liability. Coverage provided by the Contractor shall not be limited to the liability assumed

ADDITIONAL CONDITIONS 16-119197-00-000 Page 24 of 25

under the indemnification provisions of its Contract with the other governmental entity(ies) party to this Right of Way.

C. <u>Notice of Cancellation</u>. With the exception of (10) day notice of cancellation for non-payment of premium, any changes material to compliance with this Right of Way in the insurance policies above shall require (30) days written notice to the State of Arizona. Such notice shall be sent directly to the Arizona State Land Department, 1616 W. Adams, Phoenix, Arizona 85007, and shall be sent by certified mail, return receipt requested.

D. <u>Acceptability of Insurers</u>. Contractors insurance shall be placed with companies duly licensed in the State of Arizona or hold approved non-admitted status on the Arizona Department of Insurance List of Qualified Unauthorized Insurers. Insurers shall have an "A.M. Best" rating of not less than A- VII or duly authorized to transact Workers' Compensation insurance in the State of Arizona. The State of Arizona in no way warrants that the above-required minimum insurer rating is sufficient to protect the Contractor from potential insurer insolvency.

E. <u>Verification of Coverage</u>. Contractor shall furnish the State of Arizona with certificates of insurance (ACORD form or equivalent approved by the State of Arizona) as required by this Right of Way. The certificates for each insurance policy are to be signed by an authorized representative.

All certificates and endorsements are to be received and approved by the State of Arizona before work commences. Each insurance policy required by this Right of Way must be in effect at or prior to commencement of work under this Right of Way and remain in effect for the duration of the project. Failure to maintain the insurance policies as required by this Right of Way, or to provide evidence of renewal, is a material breach of contract.

All certificates required by this Right of Way shall be sent directly to the Arizona State Land Department, 1616 W. Adams, Phoenix, Arizona 85007. The Right of Way number and project description are to be noted on the certificate of insurance. The State of Arizona reserves the right to require complete, certified copies of all insurance policies required by this Right of Way at any time.

F. <u>Subcontractors</u>. Contractor's certificate(s) shall include all subcontractors as insureds under its policies or Contractor shall furnish to the State of Arizona separate certificates for each subcontractor. All coverages for subcontractors shall be subject to the minimum requirements identified above.

G. <u>Approval</u>. Any modification or variation from the insurance requirements in this Right of Way must have prior approval from the State of Arizona Department of

ADDITIONAL CONDITIONS 16-119197-00-000 Page 25 of 25

ŧ,

Administration, Risk Management Division, whose decision shall be final. Such action will not require a formal Right of Way amendment, but may be made by administrative action.

H. <u>Exceptions</u>. In the event the Contractor or sub-contractor(s) is/are a public entity, then the Insurance Requirements shall not apply. Such public entity shall provide a Certificate of Self-Insurance. If the contractor or sub-contractor(s) is/are a State of Arizona agecy, board, commission, or university then none of the above shall apply.

APPENDIX A			
STATE OF ARIZONA LAND DEPARTMENT 1616 W. ADAMS PHOENIX, AZ 85007		RUN DATE: RUN TIME: PAGE:	7 March 2018 11:36 AM 1
KE-LEASE# 016-119197 AMENDMENT#: 0	7-00-000 APPTYPE: NEW		
₽₽₩₽₽¥S¤\$S₽₽₽₽₽\$S₽₽₽₽₽₽₽			ažvetodzojastatkoso
LAND#	LEGAL DESCRIPTION	AU	IS ACREAGE
15.0-S-15.0-E-34-10-009-9023	PARCEL "A" (1.75AC) M&B THRU W2SENW	0.0	3.810
	PARCEL "B" (2.06AC) M&B THRU S2SW		
16.0-S-15.0-E-11-10-015-9020	E 40FT OF W 57.5 FT OF NW	0.0	2.420
	TOTALS	0.0	6.230

٩,

г й 1 IN WITNESS HEREOF, the parties hereto have signed this Right of Way effective the day and year set forth previously herein.

STATE OF ARIZONA, GRANTOR Arizona State Land Commissioner

ŧ,

PIMA COUNTY GRANTEE

By:	Date	Authorized Signature	Date
(SEAL)		Title	<u>↓</u>
		Address	
		City	State Zip

State/Fed/Political Sub//FC R/W 12/05 Rev. 12/2010

Approved and accepted by Pima County:

Richard Elias, Chairman, Board of Supervisors

Attest:

Julie Castaneda, Clerk of Board of Supervisors

Recommended to the Board of Supervisors and the Board of Directors for Approval:

Neil J. Konigsberg, Manager

Real Property Services

Carmine DeBonis Jr., Deputy County Administrator Public Works

Approved As To Form:

Tobin Rosen, Deputy County Attorney

Date:____

Date:_____

Date: 3/23/18

Date:_**3/27/18**

Date:_3/16/18

GRANTEE'S CERTIFICATE OF CONSTRUCTION

RIGHT OF WAY NUMBER:
NAME OF GRANTEE:
DATE ISSUED:
PERMITTED USE:
LAND DEPARTMENT ADMINISTRATOR:
DATE CONSTRUCTION STARTED:
DATE CONSTRUCTION COMPLETED:

I hereby certify that the facilities authorized by the State Land Commissioner, were actually constructed and tested in accordance with the terms of the grant, in compliance with any required plans and specifications, and applicable Federal and State laws and regulations.

Grantee's Signature

Date

Title_____

Return To: Arizona State Land Department R/W Section 1616 W. Adams Street Phoenix, AZ 85007

State/Fed/Political Sub/ADOT/FC R/W 12/05 Rev. 12/2010