

#### BOARD OF SUPERVISORS AGENDA ITEM REPORT CONTRACTS / AWARDS / GRANTS

Requested Board Meeting Date: October 18, 2016

or Procurement Director Award

Contractor/Vendor Name (DBA): CMID Groundwater Savings Facility Participants

#### **Project Title/Description:**

Tres Rios WRF Effluent Interconnect Pipeline Project IGA

#### Purpose:

Implement a permitted groundwater savings facility and deliver effluent from PCRWRD Tres Rios WRF.

#### Procurement Method:

Exempt - IGA with BOS Approval & Execution

#### Program Goals/Predicted Outcomes:

Delivery of effluent for irrigation use

#### Public Benefit:

Conserve groundwater and expand use of reclaimed water

#### Metrics Available to Measure Performance:

Volume of reclaimed water delivered to GSF

#### Retroactive:

#### No

Original Information				
Document Type: CTN Department Code: WW		Contract Number (i.e.,15-123): 17*64		
Effective Date: 10/18/16 Termination Date: 03/25/19		Prior Contract Number (Synergen/CMS):		
Expense Amount: \$ 0		Revenue Amount: \$ 0		
Funding Source(s): None				
Cost to Pima County General Fund: \$0				
		□ Yes		
Contract is fully or partially funded with Fe	derai Funds?	_	No No	Not Applicable to Grant Awards
Were insurance or indemnity clauses mod	ified?	🗌 Yes	🛛 No	Not Applicable to Grant Awards
Vendor is using a Social Security Number?		🗌 Yes	🛛 No	Not Applicable to Grant Awards
If Yes, attach the required form per Administrative Procedure 22-73.				
Amendment Information				
Document Type: Departm	ent Code:	(	Contract I	Number (i.e.,15-123):
Amendment No.:		AMS Version No.:		
Effective Date: New Termination Date:				
Expense Revenue Increase Decrease		Amount This Amendment: \$		
Funding Source(s):				
Cost to Pima County General Fund:				

To: COB . 9.28.16. (4) Ver. - 1 PJS. . 108

Contact: Kathleen Chavez	
Department: Office of Sustainability & Conservation	Telephone: 724-6588
Department Director Signature/Date:	19/26/13,
Deputy County Administrator Signature/Date:	1. Sul, 9/26/16
County Administrator Signature/Date: (Required for Board Agenda/Addendum Items)	duttering 9/27/16



## **Board of Supervisors Memorandum**

October 18, 2016

#### Intergovernmental Agreement for the Tres Ríos Water Reclamation Facility Effluent Interconnect Pipeline Project

#### Introduction

The Metropolitan Domestic Water Improvement District (MDWID), Cortaro-Marana Irrigation District (CMID) and the US Bureau of Reclamation (Reclamation) wish to enter into an agreement with Pima County to develop and implement a pilot Groundwater Savings Facility (GSF) to deliver effluent for irrigation use in return for groundwater recharge credit.

The proposed pilot project is known as the "Tres Ríos WRF Effluent Interconnect Pipeline Project" because it would re-establish a pipeline alignment on Pima County property at Tres Ríos Water Reclamation Facility (WRF) connecting to the existing CMID water delivery system. The pilot project would have a delivery volume of approximately 2,000 acre-feet annually; a more permanent second phase following the pilot could deliver up to 7,000 acre-feet annually. An Intergovernmental agreement (IGA) is required among the GSF partners for the project to proceed.

CMID owns over 60 miles of pipeline and canals that deliver irrigated water to 12,000 acres of farmland in Marana, Avra Valley and Cortaro. The Cortaro Water Users' Association (CWUA) is an agent for CMID. The proposed project would deliver effluent treated to high quality reclaimed water standards through CMID infrastructure to a permitted GSF in CMID's service area.

The Tres Ríos WRF produces approximately 34,000 acre-feet per year of effluent discharged to the Santa Cruz River authorized by an Arizona Pollution Discharge Elimination System permit. Effluent from Tres Ríos flows into the Lower Santa Cruz Managed Recharge Project (LSCMRP), which earns long-term storage credits at 50 percent of effluent discharged between Ina Road and Trico Road. Following Regional Optimization Management Plan (ROMP) upgrades, Tres Ríos produces high-quality reclaimed water.

MDWID is the municipal water provider to a 23-square mile service area in northwest Tucson as well as service areas in the southwest and other locations. Groundwater is the sole source of MDWID delivery, though the District does have an annual 13,460 acre-foot Central Arizona Project (CAP) allocation, which is stored underground at the Avra Valley Recharge Project. MDWID seeks to enhance its renewable water resources by increasing effluent longterm storage credits from its share of effluent received pursuant to the 2000 City of Tucson-Pima County Supplemental Effluent IGA.  The Honorable Chair and Members, Pima County Board of Supervisors
 Re: Intergovernmental Agreement for the Tres Ríos Water Reclamation Facility Effluent Interconnect Pipeline Project
 October 18, 2016

Page 2

Similarly, Reclamation receives effluent from both Tres Ríos and Agua Nueva WRFs as a resource available to the Secretary of Interior to use in implementing the Southern Arizona Water Rights Settlement Act (Act), and its effluent share of 28,200 acre-feet is released into the managed recharge projects of the Santa Cruz River to earn effluent long-term storage credits. These credits are utilized to firm CAP supplies or sold to support the Reclamation's Cooperative Fund, to benefit the Tohono O'odham Nation and meet Reclamation's obligations under the Act.

In order to encourage use of renewable water supplies, the Arizona Department of Water Resources (ADWR) permits Groundwater Savings Facilities - the direct delivery of effluent or CAP water to crops on an existing farm instead of pumping groundwater. Effluent delivered to a GSF receives 100 percent credit for the entity storing water instead of the 50 percent credit earned in a managed recharged project.

In this case, the proposed effluent interconnect project serves the interests of MDWID and Reclamation by providing full credit for their share of effluent delivered for agricultural irrigation to CMID while replacing the pumping of groundwater. Pima County is currently precluded from using its effluent in this GSF by A.R.S. §45-812.01(B)(5) because we provided effluent to CMID in the past. Should the ADWR change its restriction on our participation in the future, Pima County could elect to store a portion of its metropolitan effluent share in the GSF. In such a case, the IGA allows Pima County to opt into the GSF by contributing a proportional share of the capital expenditures, subject to an amendment to this IGA. At this time, there are no costs to Pima County to participate in this collaborative project.

This effort conserves groundwater and meets the regional goal of increasing beneficial use of effluent, such as stated in the City/County Water & Wastewater Infrastructure, Supply and Planning Study (WISP). Expanding use of reclaimed water is increasingly important as a means to augment regional water supplies.

During the public comment period for Reclamation's draft Environmental Assessment (EA), the Pima County Regional Flood Control District expressed concern that removal of effluent from the Santa Cruz River channel will impact established aquatic and riparian habitat. Reclamation addressed these comments in the final EA, noting it had conducted a streamside riparian vegetation analysis, had evaluated the riparian community and analyzed the potential environmental impacts associated with construction of the project. The project also underwent a Section 7 consultation with the US Fish and Wildlife Service. After a public comment period, on August 23, 2016, Reclamation released the attached Finding of No Significant Impact (FONSI) and Final EA stating it "has determined that the proposed action will not significantly impact the environment."

 The Honorable Chair and Members, Pima County Board of Supervisors
 Re: Intergovernmental Agreement for the Tres Ríos Water Reclamation Facility Effluent Interconnect Pipeline Project
 October 18, 2016
 Page 3

#### **Recommendation**

I recommend the Board of Supervisors approve the attached Intergovernmental Agreement, which gives Pima County authority to cooperate with the parties in the planning, construction and operation of the Tres Ríos Water Reclamation Facility Effluent Interconnect Pipeline Project.

Respectfully submitted,

C. Hardreltera

C.H. Huckelberry County Administrator

CHH/anc - September 27, 2016

#### Attachments

c: John Bernal, Deputy County Administrator for Public Works Nanette Slusser, Assistant County Administrator for Public Works Jackson Jenkins, Director, Regional Wastewater Reclamation Department Suzanne Shields, Director, Regional Flood Control District United States Department of the Interior Bureau of Reclamation Lower Colorado Region Phoenix area Office

### Finding of No Significant Impact for the Construction of a Temporary Project to Reuse up to 7,000 Acre Feet Annually of Effluent at a Groundwater Savings Facility in Pima County

Approved:\_

Leslie A Meyers, Area Manager Phoenix Area Office Bureau of Reclamation Date\_\_\_\_\_

FONSI No. 13-06

August 2016

#### INTRODUCTION

In accordance with the National Environmental Policy Act (NEPA) of 1969 (Public Law 91-90), Council on Environmental Quality regulations implementing NEPA (40 CFR §§ 1500-1508), Department of the Interior NEPA regulations (43 CFR Part 46), the Bureau of Reclamation (Reclamation) has issued a final Environmental Assessment (EA) to disclose the potential environmental impacts that would result from implementation of a proposal to construct a temporary project to reuse up to 7,000 Acre-Feet Annually (AFA) at a Groundwater Savings Facility (GSF). The final EA is incorporated by reference.

#### BACKGROUND

The purpose of the Proposed Action is to construct a temporary project to obtain 100% long term storage credit (LTSC) to meet Reclamation's firming obligations. The credits could also be sold to provide revenue for the Cooperative Fund set up by the Arizona Water Settlements Act (AWSA) to provide for water deliveries. The credits could also be used for recovery purposes.

The project is needed because Reclamation is required to meet firming obligations under the Southern Arizona Water Rights Settlement Act (SAWRSA) and the AWSA. Reclamation must continue to find new ways to efficiently meet its firming obligations; and obtaining 100% credit for its effluent is one way to accomplish this.

#### ALTERNATIVES CONSIDERED

Reclamation considered the "no action" and the proposed action in the EA.

<u>No Action.</u> Under the No Action Alternative, the temporary project would not be implemented. All of the effluent in the proposed action would continue to discharge to the Santa Cruz River. There would be no construction of a pipeline, Reclamation would continue to receive 50% LTSC for managed recharge, to be used for water deliveries or sold to obtain money for the Cooperative Fund. Reclamation would have substantially less money for the Fund. Further, Reclamation could fail to meet its legal requirements under SAWRSA and the ASWA. Reclamation would continue to try to meet its firming requirements through alternative methods.

<u>Proposed Action.</u> Under the proposed action, Reclamation would construct and implement a temporary project for the annual reuse of up to 7,000 acre feet of effluent, produced at the Pima County Tres Rios WRF. The effluent would be delivered through the project to a state permitted GSF. Reclamation would receive a long term storage credit from the Arizona Department of Water Resources for each acre-foot of water delivered to the GSF through the temporary project. The temporary project is located on Ina Road within the Tres Rios WRF. There would be construction of approximately 1,100 linear feet of piping that connects to an existing manhole for transmission to a GSF. The EA also evaluated the impacts of several inter-governmental agreements and partnerships needed to implement the project. The long-term storage credits can be used or sold to meet water delivery and firming obligations to the Tohono O'odham Nation

under SAWRSA. Any proposal for permanent reuse of effluent would be evaluated in a future National Environmental Policy Act (NEPA) analysis.

#### CONSULTATION, COORDINATION, AND PUBLIC INVOLVEMENT

The draft EA was issued in January 2016, and comments were solicited until January 22, 2016. At the request of the public, the comment period was extended until February 2, 2016. Several comments were received, which are addressed in the final EA.

#### FINDING

Based on the analysis of the environmental impacts as described in the final EA and on thorough review and consideration of the public comments received, Reclamation has determined that implementing the proposed action will not have a significant effect on the quality of the human environment. Therefore, an environmental impact statement is not warranted.

#### MAJOR CONSIDERATIONS

The following issues have been taken into consideration in Reclamation's deliberation whether a Finding of No Significant Impact is appropriate, or an environmental impact statement should be prepared.

- 1. The EA demonstrates that there will be no significant adverse or beneficial impacts on the quality of the human environment including water, air, land use, soil, and cultural and biological resources.
- 2. Land use will not be affected, there is no change expected in the use of the GSF or in the infrastructure site and conveyance system.
- 3. There would be archaeological monitoring of ground-disturbing activities within the project area where two historic properties are known. If cultural deposits were encountered, they would be treated according to the provisions contained within the monitoring and discovery plan, in compliance with the National Historic Preservation Act (NHPA).
- 4. The Proposed Action would not affect Indian Trust Assets.
- 5. There would be no impacts to unique ecological areas or rare characteristics of the landscape.
- 6. There are no expected long-term or permanent adverse impacts to any threatened or endangered species as a result of the Proposed Action.
- 7. The Proposed Action is not related to other actions, and when viewed cumulatively with regard to past, present, or foreseeable future actions, impacts are not significant.

- 8. There are no low income or minority populations that would be affected by this action. There are no environmental health and safety risks and no children would be disproportionately affected a result of the Proposed Action. The socio-economic impacts were reviewed in accordance with Executive Orders 12898 and 13045, 40 CFR 1508.8, and 46 CFR part 46.230.
- 9. The Proposed Action is not highly controversial and does not involve unresolved conflicts concerning alternative uses of available resources. The action will not have highly uncertain environmental impacts and does not include unknown risks to human health and the natural environment.
- 10. The Proposed Action does not establish a precedent for future action and it does not represent a decision in principle about future actions.



IN REPLY REFER TO. PXAO-1500 ENV-6.00

### United States Department of the Interior

BUREAU OF RECLAMATION Lower Colorado Region Phoenix Area Office 6150 West Thunderbird Road Glendale, AZ 85306-4001

AUG 2 3 2016

#### MEMORANDUM

To: All Interested Persons, Organizations, and Agencies

Leslie A. Meyers Lisira. Muyers From: Area Manager

Subject: Finding of No Significant Impact (FONSI) and Final Environmental Assessment (EA) for the Construction of a Temporary Project to Reuse up to 7,000 Acre-Feet Annually (AFA) of Effluent at a Groundwater Savings Facility (GSF)

The Bureau of Reclamation has determined that the proposed approval of a temporary construction project to divert a maximum of 7,000 AFA from the Tres Rios Water Reclamation Facility to a GSF is not a major federal action significantly affecting the quality of the human environment. This determination has been recorded in a FONSI. The final EA and FONSI can be viewed at www.usbr.gov/lc/phoenix.

A Notice of Availability for the draft EA was issued on January 13, 2016 with comments due on February 5, 2016. After considering public comments, Reclamation has determined that the proposed action will not significantly impact the environment.

For additional information regarding this matter, please contact Ms. Kimberly Musser at 623-773-6216.

# RECLAMATION Managing Water in the West

Final Environmental Assessment for the Construction of a Temporary Project to Reuse up to 7,000 Acre Feet Annually of Effluent at a Groundwater Savings Facility in Pima County





U.S. Department of the Interior Bureau of Reclamation Phoenix Area Office Glendale, AZ 85306

## **Mission Statements**

The mission of the Department of the Interior is to protect and provide access to our Nation's natural and cultural heritage and honor our trust responsibilities to Indian Tribes and our commitments to island communities.

The mission of the Bureau of Reclamation is to manage, develop, and protect water and related resources in an environmentally and economically sound manner in the interest of the American public.

Acronyms	
Acronym	Explanation
ADWR	Arizona Department of Water Resources
AFA	Acre Feet Annually or Per Year
AGFD	Arizona Game and Fish Department
ANWRF	Agua Nueva Water Reclamation Facility
AWSA	Arizona Water Settlements Act
AZDEQ	Arizona Department of Environmental Quality
CAP	Central Arizona Project
CEQ	President's Council on Environmental Quality
CFR	Code of Federal Regulations
CMID	Cortaro-Marana Irrigation District
CWA	Clean Water Act
DOI	Department of Interior
EA	Environmental Assessment
EPA	Environmental Protection Agency
ESA	Endangered Species Act
FONSI	Finding of No Significant Impact
FWS or USFWS	U.S. Fish and Wildlife Service
GIS	Geographical Information Systems
GSF	Groundwater Savings Facility
IGA	Intergovernmental Agreement
ITA	Indian Trust Assets
LTSC	Long Term Storage Credit
MBTA	Migratory Bird Treaty Act
MDWID or Metro	Pima County and Metropolitan Domestic Water Improvement
Water	District
mg/L	milligrams per liter
NAAQS	National Ambient Air Quality Standards
NEPA	National Environmental Policy Act
NHPA	National Historic Preservation Act
NRCS	Natural Resources and Conservation Service
P.L.	Public Law
Reclamation	Bureau of Reclamation
SAWRSA	Southern Arizona Water Rights Settlement Act
SCR	Santa Cruz River
Secretary	Secretary of the Interior
TES	Threatened and Endangered Species
TRWRF	Tres Rios Water Reclamation Facility
TSS	Total Suspended Solids
USGS	United States Geological Survey
WRF	Water Reclamation Facility
WRRC	Water Resources Research Center
YBC	Yellow-Billed Cuckoo

#### Acronyms

•

•

### **Table of Contents**

.

•

1.0	Introductio	on1		
1.1 1.2 1.3	Purpose a	nd		
1.5				
2.0	Descriptio	on of the Proposed Action and Alternatives8		
2.1 2.2		Action		
3.0	Affected E Effects	Environment, Environmental Consequences and Cumulative		
3.1		s Eliminated from Further Study10		
3.2 3.3	-	y		
3.4	Biological	Resources - Vegetation		
3.5 3.6	•	Resources - Fish and Wildlife		
3.0 3.7		Resources-Threatened and Endangered Species (TES)23 and Soils		
3.8	Water Re	sources		
3.9 3.10		v Current Condition		
0.10	Galtara			
4.0	List of Pre	eparers		
5.0	Persons a	Ind Agencies Consulted51		
5.1 5.2		Consulted:51 Consulted:51		
6.0	Reference	e List53		
Apper		Summary Environmental, Rules, Regulations,and Instructions		
Apper	idix B	SHPO ConcurrenceB-1		
Appen	ndix C	USFWS ConsultationC-1		
Appen	Appendix D Comments ReceivedD-			

### 1.0 Introduction

The Bureau of Reclamation (Reclamation) has prepared an Environmental Assessment (EA) to analyze the potential environmental impacts associated with the construction of a temporary project would reuse up to 7,000 acre-feet annually (AFA) of effluent from Pima County's Tres Rios Water Reclamation Facility (WRF) to a Groundwater Savings Facility (GSF). The temporary project would deliver an initial quantity of 2,200 AF with a maximum delivery of 7,000 AF of effluent annually through 1100 linear feet of new pipeline and an existing CMID pipeline to the GSF. Reclamation would receive Long Term Storage Credits (LTSC) from the Arizona Department of Water Resources (ADWR) for each acre-foot of effluent delivered through the temporary project. The project includes approximately 1100 linear feet of new pipeline which would be covered with soil. The EA also evaluates the impacts of several inter-governmental agreements and partnerships needed to implement the project. The Proposed Action is a temporary project that will assist Reclamation in meeting some of its obligations under current water settlement laws.

The Secretary of the Interior (Secretary) and the City of Tucson entered into a contract to provide for delivery of 28,200 AFA of reclaimed water in October 1983 as part of SAWRSA (307(a)(1)(A)). This effluent is a resource available to the Secretary to use in implementing the SAWRSA. To date, the primary use of the effluent has been storage and accrual of State issued LTSC, which can be utilized for Firming, or be sold to support the Cooperative Fund.The contract is the basis for the Secretary to meet firming obligations

In order to meet legal obligations Reclamation must examine a full range of projects and alternatives. A permanent solution will be developed in the future so that Reclamation can meet its firming requirements. However, the scope and timing of any future project has not yet been determined. Any proposal for a permanent reuse of effluent must comply with the National Environmental Policy Act (NEPA).

This EA was prepared in accordance with the NEPA, Council on Environmental Quality (CEQ) regulations implementing NEPA (40 CFR 1500-1508), and Department of the Interior (DOI) NEPA regulations (43 CFR 46). Reclamation is the lead Federal agency as defined in 43 CFR 46.225-46.230.

#### 1.1 Background

In 1982, Congress passed the Southern Arizona Water Rights Settlements Act (P.L. 93-293, as amended) (SAWRSA), then in 2004 the Arizona Water Settlement Act (P.L. 108-451) (AWSA) which restated and amended the original settlement. As a result, the SAWRSA and the AWSA require Reclamation to finance the annual delivery of up to 66,000 AFA of Central Arizona Project (CAP) water to the Tohono O'odham Nation (Nation) and to "firm" 28,200 AFA of CAP Non-Indian Agricultural priority water. Through the settlements the Cooperative Fund, which finances CAP deliveries to the Nation, was authorized and established.

Under Arizona's groundwater code, there are various methods to store water underground and accrue LTSC:

- A Managed Underground Storage Facility (USF) allows for water to be discharged to a naturally water-transmissive area such as a streambed that allows the water to percolate into the aquifer without the assistance of a constructed device. Effluent stored at a Managed Underground Storage Facility currently receives credit for 50% for what is recharged.
- A Constructed (USF) allows for water to be stored in an aquifer by using some type of constructed device, such as an injection well or percolation basin. Effluent stored at a Constructed Underground Storage Facility currently receives credit for 100% of what is recharged
- A Groundwater Savings Facility (GSF) is the direct delivery of water to crops on an existing farm instead of pumping groundwater (ADWR 2015). Effluent stored at a GSF currently receives credit for 100% of "in lieu" water used.

The "Firming Program" is described in Section 105 of the AWSA. The program ensures that 60,648 AFA of the non-Indian agricultural priority water, including 28,200 AFA to the Nation, will be delivered during water shortages in the same manner as CAP Municipal and Industrial priority water. Firming is defined as long term storage that may be used to mitigate the impacts of Colorado River shortages. Storing effluent in a GSF is one example of a method that can be used to meet these obligations. Currently the primary method employed for firming is managed underground storage and accrual of State issued LTSC. The stored water (credits) can be recovered and delivered during a shortage. Additional mechanisms being evaluated by Reclamation in the development of a comprehensive firming program include, but are not limited to; LTSC exchange rather that water delivery, fallowing options, lease or lease options of higher priority water for delivery during shortage or dry-year lease options of NIA water to be firmed as well as acquisition of supplies not subject to shortage.

Reclamation obtained a permit (No. 73-545943.0200) to store about 4,650 acre-feet a year into the Upper Santa Cruz River Managed USF. The Lower Santa Cruz River Managed Recharge Project USF (Permit No.71-591928.0000). These managed Underground Storage Facilities are contiguous sections of the Santa Cruz River, where Reelamation and others recharge effluent to earn LTSC. Reclamation could earn up to 50% credits for effluent recharge at these managed facilities, however due to low infiltration rates recent credit accrual has been less.

Reclamation has obtained a permit in 2014 for of storing the water in a GSF (No. 73-538100.0800), and would earn 100% long term storage credit for the GSF water since it's used 'in lieu' of pumping groundwater.

The State of Arizona has grown rapidly in recent decades, with most of that growth concentrated in the Sun Corridor which connects Tucson, Phoenix, and central Yavapai County. Current projections suggest that Pima County will grow by approximately 1.3 million by 2035 with expectations that most of the growth will be within the City of Tucson and the Towns of Marana and Sahuarita (Pima County 2014). With growth brings land and road developments and greater demands for water that will result in future loss, degradation, and fragmentation of wildlife habitat. Water resources within the southwest U.S. continue to be stressed at record levels, and other non-federal entities within the Tucson area are currently evaluating the reuse of their effluent within the Santa Cruz River

Reclamation will need to continue to pursue ways to firm the required 28,200 AFA non-Indian Agriculture water to be delivered in accordance with the SAWRSA and the AWSA. Currently, Reclamation has no planned projects to remove any more of its effluent from the Tres Rios WRF. However, since the legal obligations remain, a future project could be needed to effectively comply. If such an event were to occur, it would be necessary to conduct appropriate NEPA as part of the planning and decision making process.

#### 1.2 Purpose and Need for the Proposed Action

The purpose of the Proposed Action is to construct a temporary project to obtain 100% long term storage credit to meet Reclamation's firming obligations. The credits could also be sold to provide revenue for the Cooperative Fund set up by the AWSA to provide for water deliveries. The credits could also be used for recovery purposes.

The project is needed because Reclamation is required to meet firming obligations under SAWRSA and the AWSA. Reclamation must continue to find new ways to efficiently meet its firming obligations; and obtaining 100% credit for its effluent is one way to accomplish this.

#### 1.3 Project Location

The Proposed Action is located at the Tres Rios WRF in Pima County near Interstate 10 and Ina Road. Instead of discharging to the Santa Cruz River, the effluent would leave the facility on the northwest side using the temporary pipeline and connect to an existing manhole South of Ina Road. The manhole connects to an existing pipeline that leads to the Cortaro-Marana Irrigation District (CMID) canal, and ultimately to the GSF. The water would cross Ina Road and flow toward Interstate 10 where it crosses the highway near West Massingale Road and discharges into the canal. Figures 1.1 and 1.2 show the Project Location and construction areas.

Effluent Reuse at a Groundwater Savings Facility Final EA 1.0 - Introduction



5

Figure 1.1 Project Location

Effluent Reuse at a Groundwater Savings Facility Final EA
1.0 - Introduction

This page intentionally left blank

•

.

Effluent Reuse at a Groundwater Savings Facility Final EA 1.0 - Introduction

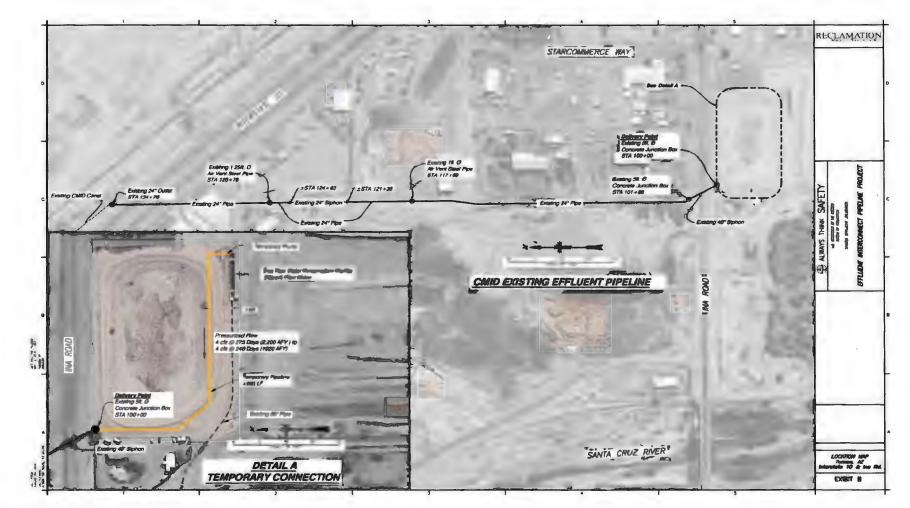


Figure 1.2 Proposed Construction Area

## 2.0 Description of the Proposed Action and Alternatives

#### 2.1 Proposed Action

Reclamation proposes to enter into Inter-Governmental Agreements (IGAs) with CMID, Pima County, and Metro Water as a partnership to provide effluent to a GSF. The temporary project would begin delivering approximately 2,200 AFA and which may eventually be increased to 7,000 AFA to CMID. The temporary project would last no longer than 5 years. The effluent is currently discharged into the Santa Cruz River but the proposal would divert it directly from the Tres Rios WRF, and deliver it to a GSF north of the water reclamation facility.

The IGAs include cost sharing, operation, and maintenance responsibilities for the construction of approximately 1,100 linear feet of pipeline to deliver the effluent from the WRF to an existing manhole. In consultation with Pima County regarding the proposed pipeline, the County expressed concerns that the pipeline would be vandalized if left exposed on the surface. They proposed that Reclamation cover the pipeline using material (soil) they would be removing from Emergency Overflow Basin #4 as part of an independent County project to reline the basin. Because the material from Emergency Overflow Basin #4 was generated from storm events and sheet wash there would be no new excavation below the existing depth of the retention basin.

The 1100 feet of new pipe will connect to an irrigation pipeline that flows to the CMID canal and directly to the GSF Reclamation has obtained a permit (No. 73-538100.0800) from ADWR to store the water at the GSF. The Facility Permit authorizes CMID to accept effluent in lieu of pumping groundwater on a gallon-for-gallon substitute pursuant to A.R.S. § 45-852. Reclamation would obtain LTSCs using its established account (LTS #70-411200.0000). The IGAs designate who amongst the Parties would provide Operation and Maintenance, and describes the responsibilities of all parties involved. Reclamation would need to decide upon the best course of action to meet legal requirements under SAWRSA and AWSA. It is possible that planning for a future project to uphold our legal commitments would need to occur. At this time no project has been identified. Therefore, this EA is written with the caveat that future projects could occur and appropriate NEPA analysis would be required to plan and execute them.

#### 2.2 No Action Alternative

Under the No Action Alternative, the temporary project would not be implemented. All of the effluent in the proposed action would continue to discharge to the Santa Cruz River. There would be no construction of a pipeline, Reclamation would continue to receive 50% LTSC for managed recharge, to be used for water deliveries or sold to obtain money for the Cooperative Fund. Reclamation would have substantially less money for the Fund. Further, Reclamation could fail to meet its legal requirements under SAWRSA and the ASWA. Also under the no action alternative, Metro Water and Pima County could construct the project without assistance from Reclamation, and the same impacts would occur.

,

## 3.0 Affected Environment, Environmental Consequences and Cumulative Effects

The Council on Environmental Quality regulations provides direction on conducting the NEPA process. The regulations require that all Federal actions are examined within the context of past, present, and foreseeable future actions to determine overall impacts to the human environment. This directive can be found in 40 CFR 1508.7, 1508.25, and the DOI regulation 43 CFR part 46.115, and Reclamation 516 Departmental Manual 14.

#### 3.1 Resources Eliminated from Further Study

Some resources were eliminated from further study in this EA because they were not present or there were no impacts to them as a result of the implementation of the proposed action. Those resources and the reason for elimination are detailed below and include Socio-Economics, Indian Trust Assets, and Wild and Scenic Rivers.

#### Socio-Economics and Environmental Justice

Executive Order 12898 provides protection to low income and minority populations against disproportionately high and adverse human health or environmental effects of Federal actions. The proposed action would not take place in areas where minorities and low-income populations and communities could realize disproportionate health or environmental effects. Therefore, this topic has been eliminated from further analysis.

#### Indian Trust Assets

Indian Trust Assets (ITAs) are legal interests in assets held in trust by the U.S. Government for Native American tribes or individual Native Americans. These assets can be real property or intangible rights including but not limited to lands, minerals, water rights, hunting rights, money and other natural resources. The trust responsibility is that all Federal agencies take actions reasonably necessary to protect ITAs. There are no known ITAs within the Proposed Action area. Therefore, ITAs have been eliminated from further study in this EA.

#### Wild and Scenic Rivers

The Wild and Scenic Rivers Act of 1968 (P.L. 90-542) designated the initial components of the National Wild and Scenic River System and established procedures for including other rivers or reaches that possess outstandingly remarkable scenic, recreational, geologic, fish and wildlife, historic, cultural or other similar values and preserve them in a free-flowing condition. The Act applies to waters designated, or eligible for designation as wild and scenic. The Santa Cruz River is an effluent dominated ephemeral stream and is not designated as a Wild and Scenic River. Therefore, the resource was eliminated from further study in this EA.

#### <u>Wetlands</u>

Executive order 11990 requires Federal agencies, in carrying out their land management responsibilities to take action that would minimize the destruction, loss, or degradation of wetlands; and take action to preserve and enhance the natural and beneficial values of wetlands. Within this EA wetlands are categorized as a different biological community known as riparian habitat, which are identified by the National Wetlands Inventory as Freshwater Forested/Shrub Wetlands. Impacts to riparian habitat are evaluated and discussed starting under Section 3.3.2.

#### Floodplain and Floodplain Management

Executive Order (EO) 13690 which replaced EO 11988 requires Federal agencies to avoid development in floodplain where practicable alternatives are available. Federal agencies are required to reduce the risk of flood loss; minimize the impacts of floods on human safety, health, and welfare, restore, and preserve the natural and beneficial values served by floodplains. Within this EA floodplains are categorized as riparian habitat, which are identified and discussed in Section 3.3.2.

#### 3.2 Air Quality

Congress established much of the basic structure of the Clean Air Act in 1970, and made major revisions to the Act in 1977 and again in 1990. As a result of the law, the Environmental Protection Agency established the National Ambient Air Quality Standards (NAAQS) for criteria pollutants. The EPA issued a draft plan for revising the NAAQS on April 19, 2016, soliciting comments that are due June 23, 2016.

#### 3.2.1 Air Quality Current Conditions

The project area is considered non-attainment on some days for large particulate matter called  $PM_{10}$ .  $PM_{10}$  refers to particulates that are larger than ten microns, but can still be inhaled into the respiratory system causing harm to humans and animals; an example is dust. The Proposed Action is expected to have some ground disturbance, and require an air permit.

#### 3.2.2 Air Quality Environmental Consequence

As part of the IGAs with all the Parties, the contract will be administered by Metro Water, and Reclamation has reviewed the specifications for the contract and provided input. The contractor would be responsible for obtaining all permits necessary, including an air permit for  $PM_{10}$  if required. Best management practices would need to be put into place in accordance with the permit requirements, in order to minimize air quality impacts. A typical best management to improve air quality is to have a water truck keep the soils damp, so they stay in place, and lessen impacts to the surrounding air. However, it should be noted that the contractor would have to conform to whatever the permit requires.

#### 3.2.3 Air Quality No Action Alternative

Under the No Action Alternative, other projects in the direct vicinity would continue to take place, and Reclamation would not accrue 100% LTSCs for the temporary project. Further, Metro Water and Pima County could construct the project without Reclamation involvement, and the impacts to air quality would be the same. Therefore, the no action alternative does not meet the purpose and need of the proposed action.

#### 3.3 Climate Change

CEQ released revised draft guidance for public comment that describes how Federal departments and agencies should consider the effects of greenhouse gas emissions and climate change in their NEPA reviews on December 18, 2014. The revised draft guidance emphasizes that agency analyses should be commensurate with projected greenhouse gas emissions and climate impacts, and should employ appropriate quantitative or qualitative analytical methods to ensure useful information is available to inform the public, and the decision-making process in distinguishing between alternatives and mitigations. It recommends that agencies consider 25,000 metric tons of carbon dioxide equivalent emissions on an annual basis as a reference point for quantitative analysis of greenhouse gas. The proposed temporary project would not exceed the 25,000 metric tons of carbon dioxide.

#### 3.3.1 Climate Change Current Condition

The Bureau of Reclamation's mission is to manage, develop, and protect water and related resources in an environmentally and economically sound manner in the interest of the American public. Climate change poses a fundamental challenge to Reclamation's mission. Changes occurring now are altering the historical weather and streamflow patterns that framed the development of water and power systems across the west. Communities across the west are facing increasing problems with water availability and drought, flooding, and increased risks of forest fires (Reclamation 2014). As a result of the SAWRSA and the AWSA, Reclamation is charged with firming water supplies in order to manage water resources for future use.

#### 3.3.2 Climate Change Environmental Consequence

The Proposed Action would assist Reclamation keep diversity and flexibility in its water management capabilities, while capitalizing on the reuse of effluent and successful partnerships to increase the longevity and security of water resources. Therefore, while difficult to actually quantify the effects of the removal up to 7,000 acre-feet annually from the Santa Cruz River on overarching climate change, the reuse of effluent has been identified by Reclamation as a reliable method of sustaining water resources for the future. The proposed action would not measurably contribute to overall greenhouse gas emissions or climate change.

#### 3.3.3 Climate Change – No Action Alternative

Under the No Action Alternative, the water would remain in the Santa Cruz River, which is an effluent driven ephemeral river. It is also likely that the other Parties to the IGAs would construct the project without Reclamation, and the impacts would be the same, however Reclamation would not receive any of the LTSCs and could become unable to meet its legal obligations under SAWRSA and the AWSA.

#### 3.4 Biological Resources - Vegetation

The proposed project would begin at 2,200 AFA, and could reuse up to 7,000 AFA of treated effluent currently discharged into the Lower Santa Cruz River which supports and provides habitat for a variety of wildlife and plant species. The effluent-dependent reach is dominated by cottonwood-willow and sustains roughly 300 acres of riparian woodland. Open water, weedy fields, and abundant natural vegetation make this part of the river an important stop-over for migrating birds, including waterfowl and raptors, and provides habitat for bird species that have declined in other parts of Pima County due to past land-use change.

#### 3.4.1 Vegetation Current Conditions

The Project Area encompasses three primary vegetation communities: a) Arizona Upland Subdivision Sonoran Desertscrub; b) Lower Colorado River Subdivision Sonoran Desertscrub; and c) riparian habitats. Descriptions are provided below and follow Brown (1994) and other sources. Pima County uses a variation of Brown's (1994) biotic communities where some of the names are different and the vegetation mapping is more refined (Novak Environmental, Inc. 2001).

#### Arizona Upland Subdivision of the Sonoran Desertscrub

The Arizona Upland Subdivision of the Sonoran Desert is also known as the Arizona Desert, Paloverde Cacti Desert, and *Cercidium-Opuntia* Desert. Approximately 90% of the Arizona Upland Subdivision is on slopes, broken ground, and multi-dissected sloping planes (Brown 1994). Average annual precipitation ranges between 7 and 16 inches. Summer rainfall accounts for 30 to 60 percent of the annual total. Winter precipitation ranges from 10 to 40 percent of the annual total. The vegetation of the Arizona Upland Subdivision most often takes on the appearance of a scrubland or low woodland of leguminous trees with intervening spaces held by one to several open layers of shrubs and perennial succulents and columnar cacti (Brown 1994). Vegetation within the subdivision includes its characteristic trees: foothill palo verde (*Cercidium microphyllum*), blue palo verde (*Parkensonia florida*), mesquite (*Prospois* spp.), and catclaw acacia (*Acacia greggii*). Cacti in this subdivision include several species of cholla (*Opuntia* spp.), saguaro (*Canegiea gigantean*), and pincushion (*Mammillaria* spp.), to name a few.

#### Lower Colorado River Subdivision of the Sonoran Desertscrub

#### Effluent Reuse at a Groundwater Savings Facility Final EA 3.0 – Affected Environment, Environmental Consequences and Cumulative Effects

The Lower Colorado River Subdivision is the largest and most arid of the Sonoran Desert subdivisions, but it also makes contact with the remaining subdivisions as well as the Mohave Desert and with California coastal scrub. Average annual precipitation ranges between 1.4 to 11.3 inches (Brown 1994). The combination of high temperature and low precipitation creates intense competition between plants for scarce water resources. Plant growth is typically both open and simple and is often found scattered along drainages. The numerous and irregular shaped drainages often give an illusion of trees and shrubs forming a homogeneous community (Brown 1994). Commonly found species include western honey mesquite (*Prosopis glandulosa* var. torreyana), blue palo verde, ironwood (*Olneya tesota*), and desert willow (*Chilopsis linearis*). Species in more arid parts of the subdivision include creosotebush (*Larrea tridentate*), ocotillo (*Fouquieria splendens*), brittlebush (*Encelia farinose*) and white bursage (*Ambrosia dumosa*).

#### **Riparian** Communities

Portions of the project area fall within and alongside the Santa Cruz River which is categorized by Pima County as an Important Riparian Area (Pima County 2011). Most of the river is categorized as ephemeral with a few reaches exhibiting perennial characteristics because of effluent releases at various locations. Desert riparian communities are found along perennial stream and river systems; and are considered the most productive ecosystem in North America (Zaimes et al. 2007). In the southwest United States, they are found on less than 2% of the total land area with only an estimated 113,000 hectares found in Arizona (Pase and Layser 1977; Ffolloitt et al. 2004). While they cover such a small portion of the landscape, 80% of all vertebrates rely on riparian ecosystems at some stage of their life (DeBano et al. 2003). They serve a variety of important roles such as: 1) act as movement corridors and habitat for wildlife, 2) enhance fish habitat, 3) filter and retain sediments and nutrients from runoff and floods, 4) stabilize stream banks, 5) store water and recharge subsurface aquifers, and 6) reduce runoff (DeBano et al. 2003; Zaimes et al. 2007).

Xeroriparian communities are similar but are associated with ephemeral streams and rivers. Ephemeral systems only flow in response to storm events but function in a manner similar to perennial systems (Zaimes et al. 2007). Xeroriparian communities typically contain species found in adjacent upland habitats, but they are larger and occur at higher densities. Pima County categorizes xeroriparian habitat into classifications A, B, C, and D which is based on the total volume of vegetation; Xeroriparian A has the greatest volume (Pima County 2011).

#### Santa Cruz River Area – Riparian Vegetation

Historically, the Santa Cruz River functioned as a natural ephemeral and perennial system that is now perennial at various reaches due to discharges of treated effluent from three treatment plants within the US and Mexico. A study by Harris Environmental Group, Inc. (2013) evaluated herbaceous and woody vegetation along the lower Santa Cruz River to determine baseline conditions prior to sewage treatment improvements. Surveys spanned 40-kilometers (25-miles) from a reach adjacent to Columbus Park to

just south of Trico-Marana Road. Through the study area the width of the main channel ranged from 8-10 meters (26-66 feet) with a floodplain that spans 80-500+ m (262-1640+ ft.) wide. Embankments are found at various locations along the river and were typically constructed of man-made soil cement that constricts the width of the floodplain to approximately 100 m (HEG 2013).

#### Results of Site Visits July 2-14, 2015

During site visits in July 2015, growth of cottonwood-willow riparian vegetation along with forbs and grasses showed a noticeable improvement in their condition near Ina Road. Prior to improvements in water quality, vegetation structure was approximately 10% forest and 90% open (HEG 2013). A follow up survey of the area some time later may yield different results with open areas being replaced by grasslands, shrublands, and woodlands. It is believed that infiltration improved growing conditions at that location by making water more accessible by saturating the soil. Existing riparian habitat and other areas suitable for growing are primarily close to the channel because infiltration of effluent percolates down into the aquifer rather than out into the floodplain.

Among the eight sites that were surveyed, an average of 18.88 species were documented per site during streamside herbaceous surveys, 10.96 per transect, and 3.49 per quadrant (HEG 2013). Species richness varied across all sites with the least observed at the Columbus Dry site (Control Site) and the most at the Sunset Road site. If the Columbus Dry site is excluded then species richness ranges from 11 to 12.67 species per transect. The Columbus Dry site was selected as the control site because it is not influenced by treated wastewater. Within woody belt-transects a total of 13 herbaceous species were observed, including five species not observed in streamside surveys (HEG 2013). The average Wetland Indicator Status (WIS) for all sites was 3.38. The Tangerine Road site had the lowest WIS at 2.67 while the Columbus Dry site had the highest at 4.93. A low WIS indicates a higher number of species adapted to wetland conditions were observed. The Columbus Dry site which is not influenced by effluent had the most upland species present (HEG 2013).

The depth to ground water along the river from Ina Road to Trico Road varies but has recorded depths that currently range from 107 to 208 ft., which is too deep for trees and other vegetation. Typical ground water depth for cottonwood-willow systems are less than 5 meters (16.4 feet) while saltcedar can reach a depth of 9 meters (30 feet) (Stromberg 1993; USDA 2012). Existing riparian vegetation along portions of the river channel may remain stable and possibly improve or even become established in open areas as long as adequate soil moisture is within 5 meters of the surface, particularly during the growing season

When analyzing for woody species, Goodding's willow (*Salix gooddingii*) was observed having the highest average plant and stem density of all species across all sites with estimates of just under 5,000 plants/ha and just over 5,000 stems/ha. The observed data collected on the site visits indicate the density could be somewhat misleading because it was a result of hundreds of 6-inch tall single stemmed saplings observed at the Sunset

Road site, many which will never reach maturity (HEG 2013). The second highest was saltcedar (*Tamarix ramosissima*) with estimates of approximately 300 plants/ha and >1000 stems/ha. The singlewhorl burrorbush (*Hymenoclea monogyra*) was found to have the highest density of shrubby plants with 825 plants/ha (HEG 2013). When data was analyzed by functional groups, the highest density observed was by upland and facultative wetland species with estimates of 1473 and 1426 plants/ha. By stem density, facultative wetland species had the highest with 1550 stems/ha followed by upland species with 1250 stems/ha (HEG 2013).

Gooding's willow was observed to have the greatest basal area at  $3.7 \text{ m}^2$ /ha followed by saltcedar with  $1.2 \text{ m}^2$ /ha. Saltcedar also had the greatest dead species basal area with  $0.04 \text{ m}^2$ /ha followed by Gooding's willow with  $0.03 \text{ m}^2$ /ha. By functional groups, facultative wetland species had the greatest basal area with  $3.9 \text{ m}^2$ /ha while facultative upland species had the least with  $0.9 \text{ m}^2$ /ha (HEG 2013).

Across all sites the highest average percent of canopy closure was by Athel tamarix (*Tamarix aphylla*) with 6.1%, followed by Gooding's willow and *T. ramosissima* with 4.04 and 3.69% (HEG 2013). When analyzing the data by strata, open areas covered 68.4% of the total survey area, followed by shrublands with 17.5%, grasslands with 9.1%, woodlands with 3.8%, and forests with 1.3%. Open areas had the highest percent structure type at all but one site, while forest cover was only observed at the Ina Road site (HEG 2013).

The reported results vary across all sites and some may not provide a clear picture of conditions through the study area, and the influence of effluent discharge on plant diversity, stem density, and basal area. By evaluating the results and understanding that it is an effluent dominated system, it is not surprising to see that riparian habitat along the river is highly fragmented (non-contiguous) and variable. At times there are locations along the river where vegetation is either absent or extremely sparse, which was observed along the 25-mile study area (HEG 2013). That can be a result of various factors such as water quality, topography, flow, and ground infiltration.

#### 3.4.2 Vegetation - Environmental Consequences and Cumulative Effects

Most of the pipeline alignment from the water treatment facility to the existing manhole occurs on previously disturbed areas and/or a dedicated Right-of-Way with little to no vegetation that is beneficial to wildlife. Directing up to 7,000 AFA of effluent for LTSC to a GSF and not discharged into the Santa Cruz River would shift the volume of water in the river. The volume of water within the river has already shifted significantly in recent years since the quality of effluent has substantially improved (Table 3.1) (Galyean 1996; ACE 2010; Pima County 2012).

In 2014, the approximate volume of effluent recorded at the Cortaro Road and Trico Road gauge stations was 40,500 and 10,000 AFA. In early March 2014, the Trico Road gauge started recording a decline in surface flow that quickly transitioned to a complete absence of flow (0 CFS/Cubic Feet Per Second)(Figure 3.1). Since then, surface flow has become periodic with the last steady flow concluding at the end of January 2015. Recent flows recorded at the Trico Road gauge have primarily been the result of storm events. Data from 2013 was excluded because facility upgrades that changed the quality and volume of discharged effluent made it unreliable.

The 2014 effluent flow distance estimates (Table 3.2) were generated by comparing annual and monthly average infiltration rates. The various infiltration rates were calculated by dividing the amount of effluent that had infiltrated between the Ina Road and Trico Road gage by the estimated distance of 17.9 miles. When flows did not reach the Trico Road stream gage, the calculated infiltration rate was lower than the actual infiltration rate. Without frequent and accurate records of flow distances a precise calculation of the infiltration rate is not possible.

There are no expected differences in flow distance for January, November, and December because no effluent deliveries are anticipated to be made during those months. Flow distance slightly varies for the remaining nine months with an average base flow distance of 20.4 miles and an average decrease in distance of approximately 5.04 miles if the full 7,000 AFA is diverted. This EA evaluates the maximum capacity of the pipeline in order to record the maximum impact possible to the environment. In order to evaluate impacts as best as possible under natural conditions, a surface flow end point recorded approximately 14.65 miles downstream of the Tres Rios WRF during June 2015 was selected. The end point was chosen after surveying the river and recording the front of the surface flow and a transition between healthy to dead riparian vegetation. Selecting an end point further up or downstream would not provide a realistic analysis of potential impacts. Riparian vegetation north of the selected end point was not included in the analysis because it was already dead.

The riparian vegetation along the Santa Cruz River was mapped (Figure 3.2) from the Tres Rios WRF to the selected endpoint. Riparian vegetation was only mapped if it was: 1) within 30 feet of primary and secondary channels, and 2) was part of a continuous tract of riparian vegetation that started within 30 feet of a channel. Riparian vegetation that was mapped mostly includes cottonwood, willow, saltcedar, and mesquite. The total area of riparian vegetation along the effluent dominated reach was calculated to be approximately 141.5 acres. That reach of the river can be broken up into two parts, the 5-mile Impact Zone which was calculated to contain 78.8 acres of riparian habitat and the Upstream Intact Zone which contains 62.7 acres. The Impact Zone identifies the area expected to be impacted from the reuse of effluent. The Upstream Intact Zone is the area expected to remain intact after the effluent is reused.

While the impact zone is only approximately 5.04 miles in length, it contains 57% of riparian habitat along the 14.65 mile effluent dominated reach of the river. The Impact Zone contains broad channels that support continuous wide patches of habitat. Along the Upstream Impact Zone, habitat is more narrow and patchy with 3.75 miles of the river almost void of tall woody vegetation. It is unknown why that reach of the river does not support as much riparian habitat since the channel morphology appears to be similar. Historically it may have had lower rates of infiltration when compared to the Impact Zone, or the soils are in some way less suitable for growth.

Pima County and Tucson Water are evaluating the feasibility of diverting 6,000 AFA of effluent from the Agua Nueva WRF to an artificial recharge facility. Utilizing a recharge facility would allow the continuation of well pumping to meet peak demand while banking their water resources for future system needs. This action could adversely affect vegetation along the river by decreasing the amount of available water and contributing to a reduction in the density of vegetation.

	Tres Rios WRF	Trico Road Outflow	
2012	42,750 AFA	19,500 AFA	
2014	40,500 AFA	10,000 AFA	
2015	36,000 AFA	0 AFA	

## Table 3.1 Effluent flow and losses from reuse, infiltration,evapotranspiration, and diversions

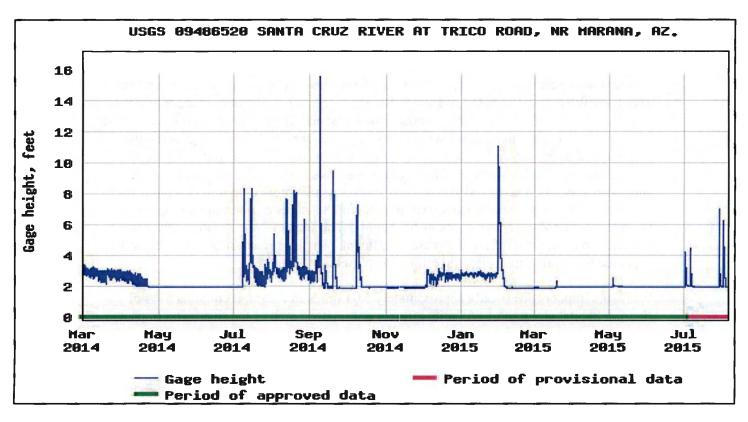


Figure 3.1 Recorded surface flows at the USGS gauge at Trico Road

	2014 Estimate (mi)	7,000 AFA Diversion (mi)	Difference (mi)
January	37.85	37.85	0.00
February	31.26	26.16	5.11
March	25.35	20.41	4.94
April	19.35	14.54	4.81
May	15.94	10.78	5.16
June	16.28	11.37	4.91
July	19.68	14.52	5.16
August	21.11	15.38	5.73
September	17.97	12.91	5.06
October	17.09	12.57	4.52
November	16.35	16.35	0.00
December	18.85	18.85	0.00

## Table 3.2 Average length of surface flow past Ina Road in 2014 and an estimated difference when 7,000 AFA is diverted elsewhere

,



#### Figure 3.2 Riparian vegetation recorded from the outlet of the Tres Rios WRF to the surface flow end point

#### 3.4.3 No Action Alternative Vegetation

Under the No Action alternative, Reclamation would not remove up to 7,000 AFA and the vegetation would likely stay the same. Other owners of effluent on coming from the WRF would remove their portions and cause the same impacts as Reclamation's Proposed Action. Therefore, impacts to vegetation would occur with or without the temporary project.

#### 3.5 **Biological Resources - Fish and Wildlife**

#### 3.5.1 Wildlife Current Conditions

Common bird species that may occur in the Project area include the mourning dove (Zenaida macroura), red-winged blackbird (Agelaius phoeniceus), killdeer (Charadrius vociferus), yellow warbler (Setophaga petechia), song sparrow (Melospiza melodia), and cooper's hawk (Accipiter cooperii). In addition to resident species, the Sonoran Desert provides wintering and migratory habitat for various bird species including the lazuli bunting (Passerina amoena), western kingbird (Tyrannus verticalis), and orange-crowned warbler (Oreothlypis celata).

The Sonoran Desert also exhibits a wide diversity of mammal species. Three rabbit species occur throughout this region: the desert cottontail (*Sylvilagus audubonii*), blacktailed jackrabbit (*Lepus californicus*), and antelope jackrabbit (*Lepus alleni*). Other typical desert mammals include the highly desert-adapted Merriam's kangaroo rat (*Dipodomy merriami*), ubiquitous white-throated woodrat (*Neotoma albigula*), coyote (*Canis latrans*), and collared peccary (*Pecari tajacu*).

Common lizards in the Project area include the zebra-tailed lizard (*Callisaurus draconoides*), tiger whiptail (*Aspidoscelis tigris*) and side-blotched lizard (*Uta stansburiana*). The variety of small mammals provides an abundant prey source for snakes including the coachwhip (*Masticophis flagellum picues*), western diamond-back rattlesnake (*Crotalus atrox*), and gophersnake (*Pituophis catenifer*). Amphibians known to the area include the western spadefoot toad (*Spea hammondii*), bullfrog (*Rana catesbeiana*), and Colorado River toad (*Bufo alvarius*).

#### Wildlife Movement Corridors and Linkages

As a result of population growth and development in Arizona, identifying and preserving wildlife movement corridors have become a priority. In 2011, the Pima County Wildlife Connectivity Workgroup held a workshop where stakeholders and experts in wildlife management and land-use planning mapped important wildlife linkages and areas of known wildlife movement (AGFD 2012). Data acquired from the workshop was used to develop The Pima County Wildlife Connectivity Assessment: Report on Stakeholder Input (AGFD 2012). This report identified the Santa Cruz River as a riparian movement area for bats, birds, bobcats (*Lynx rufus*), mountain lions (*Puma concolor*), raccoons (*Procyon lotor*), and deer (*Odocoileus hemionus*). This movement area also provides

suitable habitat and migratory movements for many other species. Current and future threats include agriculture, exotic species, residential development, and lining the river with concrete (AGFD 2012).

#### Santa Cruz River Area – Aquatic Macroinvertebrate Community

A study by Aquatic Consulting and Testing (ACT 2013) evaluated the structure and function of the aquatic macroinvertebrate community within the lower Santa Cruz River prior to sewage treatment improvements. Four monitoring sites were selected to assess a variety of conditions such as stream and habitat characterization, the Hilsenhoff Biotic Index, water quality, and periphyton community diversity (ACT 2013). The channel stability of all four sites was characterized as good, but they had a habitat rating that ranged from 11.5 to 18.54 indicating impaired conditions. Periphyton community diversity was categorized as low with only seven genera of algae found at three of the four monitoring sites. The Hilsenhoff Biotic Index was extremely high at all sites indicating severe organic pollution and the Biological Integrity Index also indicated impaired conditions (ACT 2013).

#### 3.5.2 Environmental Consequences and Cumulative Effects to Fish and Wildlife

The reuse of 7,000 AFY of effluent is expected to impact existing riparian vegetation and the resident and migratory wildlife that rely on it. Birds and other species that are capable of migrating long distances would be impacted the least because they can attempt to find suitable habitat elsewhere. Populations of species that are less mobile such as small mammals, reptiles, and amphibians will be impacted the greatest and will substantially decline or disappear.

While not protected under the ESA, there is a colony of 7,000 to 20,000 cave myotis (*Myotis velifer*) and Mexican free-tailed bats (*Tadarida brasiliensis*) that roost under the Ina Road Bridge. The bridge is scheduled to be replaced in 2016 by an ADOT/FHA project because it is structurally unsound. The new bridge will incorporate bat boxes that will provide the same roosting conditions that are found in the existing bridge. To temporarily mitigate the loss of roosting habitat, two bat boxes will be installed under the nearby Cortaro Road Bridge.

Both bat species are insectivorous and a loss of riparian habitat further downstream may result in a decline of available food. That loss may be compensated by foraging in neighboring washes, residential areas, golf courses, parks, or the agricultural fields found further north and west. Mexican free-tailed bats are known to travel 25 km in an evening to forage (McWilliams 2005). It is not known how far cave myotis will travel to forage, but individuals of a large colony may have to travel long distances because of competition for daily food (Kunz 1974).

The proposed temporary project is expected to cause minor and not significant impacts to wildlife and their habitat. Its contribution to cumulative impacts will be minimal but incremental to greater impacts brought on by current and future population growth and development. Human development and disturbance can impact wildlife by causing direct

loss or degradation of habitat. Those impacts will be compounded with current and future water demands, and climate change is anticipated to make things worse. There could be indirect or cumulative affects due to foreseeable future projects and other agencies removing water from the Santa Cruz River.

#### 3.5.3 No Action Alternative Fish and Wildlife

Under the No Action Alternative Reclamation would not remove up to 7,000 AFA from the Santa Cruz River. Effluent would continue to be discharged into the Santa Cruz River and fish and wildlife and riparian vegetation would continue to benefit. If the No Action Alternative was chosen, there would be no direct impacts to migratory birds and other wildlife by Reclamation. However, it is possible that other owners of Tres Rios WRF effluent could remove their portions and cause impacts to wildlife.

#### 3.6 Biological Resources-Threatened and Endangered Species (TES)

When Congress passed the Endangered Species Act (ESA) in 1973, the purpose was to protect and recover imperiled species. There are recognized TES within the project area. The yellow-billed cuckoo is the only species covered by ESA that has been found where Ina Road crosses the lower Santa Cruz River, but recently detected individuals were recorded as migratory and not residents.

#### 3.6.1 TES Current Conditions

The Endangered Species Act (ESA) provides protection for plants and animals that are currently in danger of extinction (endangered) and those that may become extinct in the foreseeable future (threatened). Section 7 of this law requires federal agencies to ensure that all federally associated activities do not have adverse impacts on the continued existence of threatened or endangered species or designated critical habitat that are important in conserving those species.

A compilation of federally listed, proposed, and candidate species that occur in Pima County (Table 3.3) was retrieved from the U.S. Fish and Wildlife Service (FWS 2015). Pima County lists 19 species as endangered or threatened, 1 candidate, and 2 which have Conservation Agreements. Section 7 of the ESA requires consideration of only listed and proposed species.

Table 5.5 - Federally I	steu, prop	osed and candidate TES	
1			
k - ·	* _ · ·	<b>.</b>	. · · · · · · · · · · · · · · · · · · ·
		MAMMALS	
Jaguar	E	Found in Sonoran	Unlikely to occur. The project
(Panthera onca)		desertscrub up through	area does not provide suitable
		subalpine conifer forest.	habitat and appropriate prey
			densities.
Lesser long-nosed	E	Desert scrub habitat with	Unlikely to occur. Project area
bat		agave and columnar cacti	does not support columnar
(Leptonycteris	1	present as food plants.	cacti and agave. The closest
curasoae		-	foraging area is approximately
yerbabuenae)			6-miles east.
Ocelot	E	Desert scrub in Arizona.	Unlikely to occur. The species
(Leopardus pardalis)		Humid tropical and	is extremely rare and the
		subtropical forests, and	project area does not provide
		savannahs in areas south	suitable habitat.
		of the U.S.	
Sonoran pronghorn	E	Broad intermountain	Unlikely to occur. The project
(Antilocapra		alluvial valleys with	area does not provide suitable
americana		creosote-bursage and palo	habitat and is well outside of
sonoriensis)		verde-mixed cacti	its current range.
		associations.	<u> </u>
O all'fa an i a la sait tana		BIRDS	Liplication and The ended
California least tern	E	Open, bare or sparsely	Unlikely to occur. The project
(Sterna antillarum brownî)		vegetated sand, sandbars,	area is within an ephemeral river that does not provide
Drown)		gravel pits, or exposed flats along shorelines of	suitable habitat.
		inland rivers, lakes,	Sultable Habitat.
		reservoirs, or drainage	
		systems.	
Masked bobwhite	E	Desert grasslands with	Unlikely to occur. The project
(Colinus virginianus		diversity of dense native	area does not fall within desert
ridgewayi)		grasses, forbs, and brush.	grasslands.
Mexican spotted owl	Т	Nests in canyons and	Unlikely to occur. The project
(Strix occidentalis		dense forests with	area is not within a canyon or
Ìucida)		multilayered foliage	dense old growth forests.
		structure.	
Southwestern	E	Cottonwood/willow and	May occur. There is no large
willow flycatcher		tamarisk vegetation	block of dense riparian
(Empidonax traillii		communities along rivers	vegetation consisting of
extimus)		and streams.	cottonwood, willow, or
			saltcedar. Closest breeding
			population is 37-miles away
			on the San Pedro River.
Yellow-billed	Т	Large blocks of riparian	May occur. Individuals were
Cuckoo		woodlands (cottonwood,	recorded 5.5 and 8-miles north
(Coccyzus		willow, or tamarisk	and 4 to 13-miles south of the
americanus)		galleries).	project area.
<b>D</b>		FISH	
Desert pupfish	E	Shallow springs, small	Unlikely to occur. There are no
(Cyprinodori		streams, and marshes.	springs or other suitable water
macularius)			sources in the project area.

#### Table 3.3 - Federally listed, proposed and candidate TES

# Effluent Reuse at a Groundwater Savings Facility Final EA 3.0 – Affected Environment, Environmental Consequences and Cumulative Effects

•

.

(H +"			
		-	
<u> </u>	·	Tolerates saline and warm	
		water.	
Gila chub	E	Pools, springs, cienegas,	Unlikely to occur. There are no
(Gila intermedia)		and streams.	springs or other suitable water
(Ona micrimouna)	1		sources in the project area.
Gila topminnow	E	Small streams, springs,	Unlikely to occur. There are no
(Poeciliopsis		and cienegas vegetated	springs or other suitable water
occidentalis		shallows.	sources in the project area.
occidentalis)			
	A	MPHIBIANS and REPTILES	
Chiricahua leopard	T	Restricted to springs,	Unlikely to occur. There are no
frog	1.	livestock tanks, and	springs or other reliable water
(Lithobates		streams in upper portion of	sources free from nonnative
chiricahuensis)		watersheds that are free	predators.
oninioanacholog	1	from nonnative predators	predators.
	]	or where marginal habitat	
		for nonnative predators	
		exists.	
Northern Mexican	T	Cienegas, stock tanks,	Unlikely to occur. There are no
Gartersnake	( '	large-river riparian	springs or large-river riparian
(Thamnophis eques		woodlands and forests,	woodlands and adjacent areas
(megalops)	ļ	streamside gallery forests.	have been heavily disturbed or
		genery recercit	developed. The last record on
	ļ.		the Santa Cruz River near the
			project area was in 1912.
Sonoyta mud turtle	С	Ponds and streams.	Unlikely to occur. They
(Kinosternon	1		depend on permanent water
sonoriense			and the nearest population is
longifemorale)	1		in Organ Pipe Cactus National
			Monument.
	L	PLANTS	
Acuna cactus	E	Well drained knolls and	Unlikely to occur. Primarily
(Echinomastus		gravel ridges in Sonoran	found associated with palo-
erectocentrus var.	ł	desertscrub.	verdes and saguros on slopes
acunensis)	ļ		up to 30%.
Huachuca water	E	Cienegas, perennial low	Unlikely to occur. No springs
Umbel	1	gradient streams,	are found within or near the
(Lilaeopsis		wetlands.	project area
schaffneriana ssp.			
recurva)			
Kearney's blue star	E	West-facing drainages in	Unlikely to occur. Found in the
(Amsonia		the Baboquivari	Baboquivari Mountains on the
kearneyana)		Mountains.	Tohono O'odam Nation.
Nichol Turk's head	E	Unshaded microsites in	Unlikely to occur. Historically
cactus		Sonoran desertscrub on	found along the Vekol and
(Echinocactus		dissected alluvial fans at	Waterman Mountains.
horizonthalonius		the foot of limestone	
var. nicholii)		mountains and on inclined	
		terraces and saddles on	
·		limestone mountain sides.	

#### Effluent Reuse at a Groundwater Savings Facility Final EA 3.0 – Affected Environment, Environmental Consequences and Cumulative Effects

5		0 (1.0.5 (0.0.5 (0.0.5 (0.0.5 (0.0.5 (0.0.5 (0.0.5 (0.0.5 (0.0.5 (0.0.5 (0.0.5 (0.0.5 (0.0.5 (0.0.5 (0.0.5 (0.0.5 (0.0.5 (0.0.5 (0.0.5 (0.0.5 (0.0.5 (0.0.5 (0.0.5 (0.0.5 (0.0.5 (0.0.5 (0.0.5 (0.0.5 (0.0.5 (0.0.5 (0.0.5 (0.0.5 (0.0.5 (0.0.5 (0.0.5 (0.0.5 (0.0.5 (0.0.5 (0.0.5 (0.0.5 (0.0.5 (0.0.5 (0.0.5 (0.0.5 (0.0.5 (0.0.5 (0.0.5 (0.0.5 (0.0.5 (0.0.5 (0.0.5 (0.0.5 (0.0.5 (0.0.5 (0.0.5 (0.0.5 (0.0.5 (0.0.5 (0.0.5 (0.0.5 (0.0.5 (0.0.5 (0.0.5 (0.0.5 (0.0.5 (0.0.5 (0.0.5 (0.0.5 (0.0.5 (0.0.5 (0.0.5 (0.0.5 (0.0.5 (0.0.5 (0.0.5 (0.0.5 (0.0.5 (0.0.5 (0.0.5 (0.0.5 (0.0.5 (0.0.5 (0.0.5 (0.0.5 (0.0.5 (0.0.5 (0.0.5 (0.0.5 (0.0.5 (0.0.5 (0.0.5 (0.0.5 (0.0.5 (0.0.5 (0.0.5 (0.0.5 (0.0.5 (0.0.5 (0.0.5 (0.0.5 (0.0.5 (0.0.5 (0.0.5 (0.0.5 (0.0.5 (0.0.5 (0.0.5 (0.0.5 (0.0.5 (0.0.5 (0.0.5 (0.0.5 (0.0.5 (0.0.5 (0.0.5 (0.0.5 (0.0.5 (0.0.5 (0.0.5 (0.0.5 (0.0.5 (0.0.5 (0.0.5 (0.0.5 (0.0.5 (0.0.5 (0.0.5 (0.0.5 (0.0.5 (0.0.5 (0.0.5 (0.0.5 (0.0.5 (0.0.5 (0.0.5 (0.0.5 (0.0.5 (0.0.5 (0.0.5 (0.0.5 (0.0.5 (0.0.5 (0.0.5 (0.0.5 (0.0.5 (0.0.5 (0.0.5 (0.0.5 (0.0.5 (0.0.5 (0.0.5 (0.0.5 (0.0.5 (0.0.5 (0.0.5 (0.0.5 (0.0.5 (0.0.5 (0.0.5 (0.0.5 (0.0.5 (0.0.5 (0.0.5 (0.0.5 (0.0.5 (0.0.5 (0.0.5 (0.0.5 (0.0.5 (0.0.5 (0.0.5 (0.0.5 (0.0.5 (0.0.5 (0.0.5 (0.0.5 (0.0.5 (0.0.5 (0.0.5 (0.0.5 (0.0.5 (0.0.5 (0.0.5 (0.0.5 (0.0.5 (0.0.5 (0.0.5 (0.0.5 (0.0.5 (0.0.5 (0.0.5 (0.0.5 (0.0.5 (0.0.5 (0.0.5 (0.0.5 (0.0.5 (0.0.5 (0.0.5 (0.0.5 (0.0.5 (0.0.5 (0.0.5 (0.0.5 (0.0.5 (0.0.5 (0.0.5 (0.0.5 (0.0.5 (0.0.5 (0.0.5 (0.0.5 (0.0.5 (0.0.5 (0.0.5 (0.0.5 (0.0.5 (0.0.5 (0.0.5 (0.0.5 (0.0.5 (0.0.5 (0.0.5 (0.0.5 (0.0.5 (0.0.5 (0.0.5 (0.0.5 (0.0.5 (0.0.5 (0.0.5 (0.0.5 (0.0.5 (0.0.5 (0.0.5 (0.0.5 (0.0.5 (0.0.5 (0.0.5 (0.0.5 (0.0.5 (0.0.5 (0.0.5 (0.0.5 (0.0.5 (0.0.5 (0.0.5 (0.0.5 (0.0.5 (0.0.5 (0.0.5 (0.0.5 (0.0.5 (0.0.5 (0.0.5 (0.0.5 (0.0.5 (0.0.5 (0.0.5 (0.0.5 (0.0.5 (0.0.5 (0.0.5 (0.0.5 (0.0.5 (0.0.5 (0.0.5 (0.0.5 (0.0.5 (0.0.5 (0.0.5 (0.0.5 (0.0.5 (0.0.5 (0.0.5 (0.0.5 (0.0.5 (0.0.5 (0.0.5 (0.0.5 (0.0.5 (0.0.5 (0.0.5 (0.0.5 (0.0.5 (0.0.5 (0.0.5 (0.0.5 (0.0.5 (0.0.5 (0.0.5 (	
Pima pineapple Cactus (Coryphantha scheeri var. robustispina)	E	Sonoran desertscrub or semi-desert grassland communities.	Unlikely to occur. Mostly found on flat ridgetops and areas with less than 10-15% slope. Hilly areas, drainages, and riparian areas are considered unsuitable habitat.
Gooddings onion ( <i>Allium gooddingii</i> )	CA	Shaded sites on north trending drainages, on slopes, or in narrow canyons, within mixed conifer and spruce fir forests.	Unlikely to occur. The project area is not found within or near a conifer and spruce-fir zone.
		INVERTEBRATES	
San Xavier Talussnail (Sonorella eremita)	CA	Inhabits a deep, northwest facing limestone rockslide.	Unlikely to be occur. Known to only be found on a single hill called Mineral Hills in Pima County.
· · · · · · · · · · · · · · · · · · ·		CRITICAL HABITAT	
Southwestern willow flycatcher	E		No critical habitat for the SWFL is found within the action area. Critical habitat is found further south on the Santa Cruz River in Santa Cruz County.
Yellow-billed Cuckoo	Т		No critical habitat has been designated. The closest proposed critical habitat on the Santa Cruz River is approximately 51 miles south in Santa Cruz County.

**CA:** Conservation Agreement. To implement the means for protection and long-term viability through a proactive conservation program.

C: Candidate. Plant and animal taxa considered for possible addition to the List of Endangered and Threatened Species. These are taxa for which the Fish and Wildlife Service has on file sufficient information on biological vulnerability and threat(s) to support issuance of a proposal to list, but issuance of a proposed rule is currently precluded by higher priority listing actions.
 E: Endangered. Any species which is in danger of extinction throughout all or a significant portion of its range.

**T**: Threatened. Any species which is likely to become an endangered species within the foreseeable future throughout all or a significant portion of its range.

#### 3.6.2 Yellow-billed Cuckoo (YBC) Current Conditions

The YBC was listed as Threatened on October 3, 2014 (79 FR 59991) by the U.S. Fish and Wildlife Service. It is a medium-sized bird about 30 cm in length, and weighing about 60 grams. It has a slender, long-tailed profile, with a fairly stout and slightly down-curved bill, which is blue-black with yellow on the basal half of the lower mandible (FWS 2001). Plumage is grayish-brown above and white below, with rufous primary flight feathers. The tail feathers are boldly patterned with black and white below. The legs are short and bluish-gray, and adults have a narrow, yellow eye-ring. Juveniles resemble adults, except the tail patterning is less distinct, and the lower bill may have little or no yellow. Males and females differ slightly, as males tend to have a slightly larger bill (FWS 2001).

They are riparian obligates that nest primarily in willows and prefer to forage in cottonwoods but also utilize stands of saltcedar. Along the lower Colorado River and the Bill Williams River, cuckoos preferred habitat patches in excess of 120-m in width and 10-ha in area with dense understory foliage and high humidity (Gaines and Laymon 1984). In Arizona cuckoos are generally found along lowland drainages that support a combination of cottonwood, willow, velvet ash, Arizona walnut, mesquite, and saltcedar that form multi-structured woodlands (Corman 2005).

Their historic range extended from southern British Columbia to the Rio Grande River in northern Mexico, and east to the Rocky Mountains. They migrate north in late June and early July after wintering in South America from Venezuela to Argentina. Like other riparian obligate species, their range has severely been reduced during the past 80 years, and is extirpated from British Columbia, Washington, Oregon, and possibly Nevada (Reclamation 2008).

Current threats to the cuckoo are the continued loss, degradation, and fragmentation of riparian habitat in the western United States (FWS 2001). It is estimated that 90-95% of riparian habitat in Arizona has been lost, 90% in New Mexico, 90-99% in California, and more than 70% nationwide (FWS 2001). Individuals were recorded in 2002, 2007, 2010, and 2011 at distances of 5.5 and 8 miles north of the project area and 4.0, 4.3, and 13.3 miles south, but riparian vegetation at those locations and nearby do not meet the minimum criteria for suitable breeding habitat. Records indicate they were likely migrating through the area (Sabra Tonn, Arizona Game and Fish Department [AGFD], pers. comm. 2014; and Susan Sferra, U.S. Fish and Wildlife Service [FWS], pers. comm. 2015).

### 3.6.3 Yellow-billed Cuckoo - Environmental Consequences and Cumulative Effects

The YBC is known to have utilized two locations within the action area as migratory stop over habitat. The proposed project which would divert up to 7,000 AFA of effluent would cause the loss of 78.8 acres of riparian habitat along a distance of approximately 5.04 miles. While dead trees along that stretch of the river would remain in place for a number of years, they would still provide migratory habitat for YBCs and other species, but it would be poor quality habitat until succession by upland vegetation occurs. Until that happens, YBCs migrating through the proposed project area would either use the area briefly or avoid it altogether.

The action area is not found within proposed critical habitat, and therefore will not adversely affect any proposed critical habitat. Construction activities associated with the project will be located away from the river and will not result in any physical harm to YBCs. Therefore, Reclamation has determined that the proposed project may affect, but will not likely adversely affect the YBC. A Biological Assessment (BA) was submitted to the USFWS to request concurrence with this determination. The BA has been analyzed and results of the consultation are available before in Appendix C of this document.

#### 3.6.4 Southwestern Willow Flycatcher - Current Conditions

The southwestern subspecies of the willow flycatcher (SWFL) was listed as endangered, effective March 29, 1995 (60 FR 10694). Critical Habitat designation was made on July 22, 1997 (62 FR 39129), with a correction on August 20, 1997 (62 FR 44228). On May 11, 2001, the 10th Circuit Court of Appeals set aside designated Critical Habitat. In 2003, the 10th Circuit Court ruled that USFWS must re-propose critical habitat within a year and complete a final designation by September 30, 2005 (Memorandum Opinion, U.S. District Court, New Mexico, September 2003). Critical Habitat was re-proposed on October 12, 2004 (69 FR 60706), with comments due by May 31, 2005. Critical habitat was designated on October 19, 2005 (70 FR 60886). There is no critical habitat in the project area.

The SWFL is a neotropical migrant that breeds in the southwestern United States and migrates to Mexico, Central America, and possibly northern South America during the non-breeding season (Phillips 1948; Stiles and Skutch 1989; Ridgely and Tudor 1994; Howell and Webb 1995). Declines in the distribution and abundance of flycatchers in the Southwest are attributed to habitat loss and modification caused by impacts of dams and reservoirs, stream diversions and groundwater pumping, channelization and bank stabilization, riparian vegetation control, livestock grazing, agricultural development, urbanization, and recreation (USFWS 2002).

In Arizona, the historical range of the willow flycatcher included all major watersheds. Recent surveys have documented SWFLs along the Big Sandy, Bill Williams, Colorado, Gila, Hassayampa, Little Colorado, Salt, San Francisco, San Pedro, Santa Cruz, Santa Maria, Tonto Creek, and Verde River systems (FWS 2002).

The SWFL breeds in riparian habitats along rivers, streams, or other wetlands, where patchy to dense trees and shrubs are established, usually near or adjacent to surface water or saturated soil (USFWS 2002). Plant species composition and height vary across the geographical range of this species, but occupied habitat usually consists of a mosaic of dense patches of vegetation, often interspersed with small openings, open water, or shorter/sparser vegetation. Dense vegetation usually occurs within the first 10 to 13 feet above ground. Willow flycatchers can occupy habitat within 3 to 5 years of a flood event (Paradzick and Woodward 2003). Periodic flooding and habitat regeneration are important to the recovery of this species.

In Arizona, SWFLs now nest predominantly in saltcedar. Saltcedar-dominated stands mimic the riparian woodlands structure of willow in many areas where willow has declined (FWS 2002). Ninety percent of SWFL nests found between 1993 and 2000 in Arizona were in saltcedar (Paradzick and Woodward 2003). Of 462 willow flycatcher nests monitored in Arizona in 2004, 298 were in saltcedar, 129 were in Goodding willow, 24 were in Fremont cottonwood, and the remaining nests were in other tree species (Munzer et al. 2005).

#### 3.6.5 Southwestern Willow Flycatcher – Environmental Consequences and Cumulative Effects

There have been no detections of SWFLs on the Santa Cruz River near the project area. The closest known breeding population is 37-miles away on the San Pedro River (Sabra Tonn, Arizona Game and Fish Department [AGFD], pers. comm. 2014). While riparian vegetation on the river does not provide ideal conditions, it is considered good migratory habitat for SWFLs. When the existing riparian vegetation dies it will end up becoming poor quality habitat, but still usable for migrating individuals. Eventual succession by upland vegetation will be slow but it will provide migratory habitat of a reasonable quality.

Construction activities will not occur near the river channel or any riparian habitat. The action area is not within critical habitat and there will be no adverse effect or potential for physical harm to SWFLs. Therefore, Reclamation has determined that the proposed project may affect, but will not likely adversely affect the SWFL. The SWFL was included in the consultation with the USFWS and a response is expected by final publication of this EA. Cumulative effects could include other Tucson Water projects and general housing developments in the action area.

### 3.6.6 No Action Alternative

Under the No Action Alternative, the beneficial effects of effluent discharge into the Santa Cruz River would continue. There would not be a reduction in effluent discharged into the Santa Cruz River that would result is the decline and degradation of riparian habitat by Reclamation. However, other owners of Tres Rios WRF effluent could remove their portions of effluent, causing effects to TES. Section 7 or 10 consultation would have to occur should that become a reality.

## 3.7 Land Use and Soils

### 3.7.1 Land use Current Conditions

The Santa Cruz River has perennial and intermittent stream flow for more than 22 miles through 3,500 acres of hydro-mesoriparian habitat, a deciduous riparian forest, and a mesquite bosque. The project area is effluent dominated, receiving discharges from both the Agua Nueva WRF and the Tres Rios WRF.

The river is associated with a wide variety of land uses which include grazing, mining, urbanization, and groundwater pumping (Weedman, 1996). Land uses around the Santa Cruz River from Avra Valley Road to Trico Road include a major transportation corridor, Interstate 10 and the railroad, an active and a closed landfill, industrial area and agriculture. In addition, a number of facilities, both upstream and downstream from Tucson, have NPDES permits allowing discharges into the Santa Cruz River (Pima Assoc of Governments, 2002).

Much of the Santa Cruz River is also channelized and bank protected, and is crossed by numerous bridges. Future plans for this resource should take into consideration that other demands for this water, such as increased reuse, may decrease the amount available for additional proposed uses (Pima Assc. Of Governments, 2002).

### 3.7.2 Land Use Environmental Consequences and Cumulative Effects

The Proposed Action will capture water from the water reclamation facility in order to deliver it to a GSF to be used on existing agricultural fields in lieu of groundwater. The land use associated with the property will not change. The Proposed Action could result in riparian habitat loss, adversely affecting the quality of recreation, such as wildlife and bird watching activities.

### 3.7.3 Land Use No Action Alternative

If the No Action Alternative is chosen there would be no change in land use. Groundwater pumping in the area would not be offset. Subsequent impacts as a result of the No Action Alternative could lower ground water levels to an unattainable depth, and could also increase subsidence in the area.

### 3.7.4 Soils Current Conditions

The Tucson basin is a broad alluvial valley bounded by mountain ranges. Regional topography is dominated by basin-margin mountains and alluvial fans which have developed along their boundaries. The higher alluvium areas grade gradually into flat lands as they near the center of the basin. The Project is in the proximity of the Santa Cruz River, which lies east of the Tucson Mountains at the base of an adjoining alluvial fan, and continues northwesterly along the center of the basin.

The term soil is used to describe material on the 'thin skin of the Earth's crust and that has been under the influence of certain physical and biological processes" (Hindricks, 1985). Soils have four main constituents: "mineral and organic matter, air and water" (Hindricks, 1985).

In his book, *Arizona Soils*, Hindricks discusses soil classifications, and indicates that the United States Department of Agriculture Soil Conservation Service developed soil surveys between 1951 and 1975. This classification system is now used universally across the United States because "expanding soil survey programs demanded more precise definitions of soil properties than were possible with previous soil classification systems" (Hindricks, 1985). Since the time of the first soil surveys, the National Conservation Resource Service (NRCS) has expanded and provided much more detail and a publically accessible web soil survey database. This EA used the online web soil survey to classify and evaluate soils. The Geographical Information Systems (GIS) database can be found:

http://websoilsurvey.sc.egov.usda.gov/App/HomePage.htm

The Custom Soil Resource Report for the Tucson-Avra Valley Area, Arizona Proposed Construction Site can be found in its entirety in the administrative record and is available upon request. Soil surveys are made to provide information about the soils in specific areas to aid in the planning of projects in the area. Soil scientists conducted the reviews and observed steepness, length and shape of slopes, patterns of drainages; the kinds of crops and native plants and the types of bedrock. The proposed project construction site delineated 3 separate soil types. Brazito sandy loam (Bt) makes up 1.2% of the area, Comoro sandy loam (Cm) makes up 3.3% of the project area, and Grabe loam (Gh) accounts for 95.4% of the construction area. Grabe loam, is by far the dominant soil found in the proposed project construction area. This soil is typically found on flood plains, is moderately alkaline, well drained and considered by be good farmland if irrigated and either protected from flooding or not frequently flooded during the grown season. A map of the soil types is below in figures 3.3.

#### 3.7.5 Soils Environmental Consequences and Cumulative Effects

In consultation with Pima County regarding the proposed pipeline, the County expressed concerns that the pipeline would be vandalized if left exposed on the surface. They proposed that Reclamation cover the pipeline using material (soil) they would be removing from Emergency Overflow Basin #4 as part of an independent County project to reline the basin. Because the material from Emergency Overflow Basin #4 was generated from storm events and sheet wash there would be no new excavation below the existing depth of the retention basin would occur. There will be no adverse effects to any soils as a result of removing this material and transporting it for use on the project, since it is already sitting on the surface, it would be a reuse of material.

A small portion of soil would come from a commercial source for stabilization. It is anticipated that some grading or smoothing of areas and the built up of others to ensure proper flow of the water through the pipeline would be necessary, but these effects would be temporary and short term. A Storm Water Pollution Prevention Plan and implementation of the plan to prevent soil storm water runoff would be required. The plan would require best management practices that prevent soils from escaping the project area and the site. An example of a common best management practice is the use of silt fencing prior to soil movement to ensure that soils do not escape from the area. Therefore, no significant environmental impacts to soil are expected as a result of the proposed action.

#### 3.7.6 Soils No Action Alternative

Under the no action alternative, no soil would be disturbed, and therefore there would be no impacts to soils. However, it is possible that other owners of Tres Rios WRF effluent would implement the same project. Soil disturbance in the project area would continue to occur from the WRF operations, ADOT construction, and Pima County maintenance activity for the site. Impacts to soil would be the same with or without the temporary project. However, with the No Action alternative, Reclamation could fail to meet its legal requirements under SAWRSA and the AWSA.

Effluent Reuse at a Groundwater Savings Facility Final EA 3.0 – Affected Environment, Environmental Consequences and Cumulative Effects



		Tucson-Avra Valley Area,	
Map U Symbol		Acres in AOI	Percent of AOI
Bt	Brazito sandy loam	0.2	1.2
Cm	Comoro sandy loam	0.4	3.35
Gh	Grabe loam	12.6	95.49
Totals for Area of Interest		13.2	100.05

Figure 3.3 - Map of Project Area (NRCS 2014)

#### 3.8 Water Resources

The Santa Cruz River (SCR) is located in southern Arizona and northern Mexico within the Basin and Range Province. Its headwaters originate in the San Rafael Valley between the Coronado National Forest's Canelo Hills to the north, the Patagonia Mountains to the west and the Huachuca Mountains to the east. The Santa Cruz River flows south for approximately 14 miles to the Mexico border near Lochiel, Arizona. After entering Mexico the river continues south, but then turns 180 degrees to the north, and re-enters the United States 5 miles east of Nogales. The river continues on a northerly route to its confluence with the Gila River, just northwest of Maricopa, Arizona (AZDEQ/EPA, 2014).

Historically, portions of the SCR flowed perennially or year round. Agricultural surface water diversions, associated erosion, and groundwater pumping ultimately dried up the SCR in the Tucson region making it an ephemeral stream, flowing in response to storm events. In the Tucson region, ADEQ designates the SCR as an effluent dependent river. SCR surface water flows and habitat are heavily dependent on treated effluent discharges from the Agua Nueva and the Tres Rios WRFs. Wastewater treatment is regulated by ADEQ and treated effluent must meet established standards prior to discharge to the river.

The U.S. Geological Survey (USGS) maintains two stream gages that measure flow on the SCR in the vicinity of the proposed project. The USGS 09486500 SCR at Cortaro, Arizona stream gage is located upstream from the WRF and the USGS 09486520 SCR at Trico Road, near Marana, Arizona stream gage is located downstream. Over the past 10 years, annual average SCR stream flows at the Cortaro gage ranged from 74 cfs to 139 cfs. SCR flow is dependent on treated effluent releases from the WRFs and flow rates fluctuate diurnally based on regional water use.

#### 3.8.1 Water Quality Current Conditions

The Clean Water Act (P.L. 92-500) passed in 1970 established the basic structure for regulating discharges of pollutants into the Nation's rivers, lakes, estuaries, and coastal waters. Under Section 404 of the Clean Water Act, the U.S. Army Corps of Engineers regulates the discharge of dredged and/or fill material into waters of the U.S. including wetlands. There will be no discharges and the transfer and storage of the effluent will use existing infrastructure. Effluent is being diverted directly from the WRF, therefore the Clean Water Act and compliance under section 404 is not required.

Approximately 30 days of water quality data was acquired before and after the Tres Rios and Agua Nueva WRFs underwent upgrades (Tom Berry, Pima County Regional Wastewater Reclamation Department, pers. comm 2014). It is difficult to compare differences in parameter results because of changes in testing requirements and changes the facilities underwent. A notable parameter that can be compared is total suspended solids (TSS) which is the entire amount of organic and inorganic particles dispersed in water. The Tres Rios WRF recorded a TSS monthly mean of 5.72 mg/L before upgrades and 0.56 mg/L after. While the Agua Nueva WRF recorded a TSS monthly mean of 8.89 mg/L and 0.77 mg/L before and after upgrades. Total Suspended Solids can include various materials such as silt, decaying plant and animal matter, industrial wastes, and sewage. High TSS can impact aquatic environments by reducing clarity, clogging pores, reducing photosynthesis, clogging gills of aquatic organisms, and rapidly absorbing and holding heat. The reduction in TSS shows a significant improvement in effluent that is discharged into the Santa Cruz River.

Quality of treated effluent discharged into the Santa Cruz River was evaluated because of its possible association with reducing infiltration of surface water by clogging channel sediments. This is a problem that has been seen and remedied in artificial recharge basins and injection wells where clogging was caused by: 1) suspended particles becoming lodged in interstitial pore spaces, 2) the dense growth of macrophytes enhancing accumulation of fine sediments (Wharton et al. 2006), or 3) the growth of biofilms produced by microorganisms (Wharton et al. 2006). Clogging results in low-hydraulic conductivity which indicates that infiltration of surface water is being impeded.

The surface of saturated sediments can accumulate and promote the growth of microorganisms such as algae and bacteria (Case 2012). Their buildup can result in the accumulation of cell biomass, extracellular polysaccharides (biofilms), and metabolic waste products that reduce permeability of the surface layer. Biofilms develop when bacteria and other microorganisms attach to the surface by building an extracellular polysaccharide matrix, which can form continuous impenetrable layers and/or fill interstitial spaces within sediment (Baveye and Valocchi 1989; Case 2012). Their growth, composition, and activity are influenced by environmental factors such as dissolved oxygen, organic carbon, nutrients, and ions (Storey et al. 1999).

As part of a Master's Thesis, a study by Case (2012) found that reaches of the Santa Cruz River with low nutrient concentrations were shown to have conductivity that was 1.4-3.1

#### Effluent Reuse at a Groundwater Savings Facility Final EA 3.0 – Affected Environment, Environmental Consequences and Cumulative Effects

times higher than reaches with elevated concentrations, and that infiltration rates increased further away from treatment plants. Observations attributed the clogging to microbial/biofilm growth, physiochemical properties, and accumulation of fine sediments in interstitial spaces. The strongest correlation to clogging was percent fine sediment, but improved water quality would also help infiltration (Case 2012).

Under ordinary conditions, flows along the Santa Cruz River near Tucson have been approximately 40-km long, but only 6-km long following storm events (Lacher 1996). The sudden infiltration following storm events is likely a result of high velocity and turbid flows that scour the surface and disrupt clogged sediments. Scouring of the surface and drought helps improve infiltration but clogging can quickly resume once normal effluent flows return (Eisenmann et al. 1999). An impact believed to be related to clogging along the river was a multi-species tree die-off in 2005 (Case 2012). While little is known about the die-off, the lack of infiltration during the hot summer months along with drought may have deprived the trees of much needed water.

Poor water quality and reduced infiltration is what led to the establishment of over 20 miles of discontinuous riparian habitat. Since water quality improved, there has been a die off from the USGS gauge at Trico Road to the current flow end point found northwest of North Sanders Road. While water quality has improved, there will continue to be events where infiltration is reduced and surface flows travel further downstream, but those events will likely be much shorter and more infrequent. Improved infiltration where surface water is present may help offset habitat losses further downstream by stimulating growth of new riparian vegetation where it is marginally present or absent.

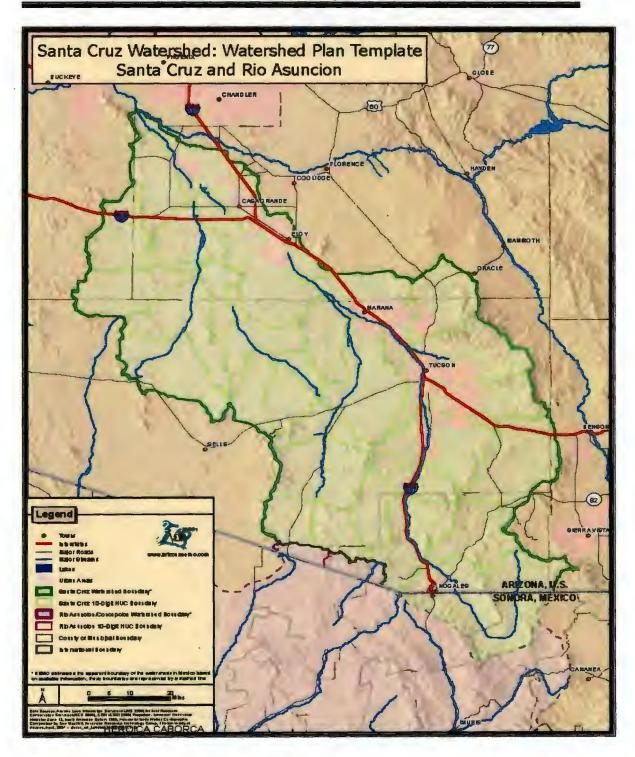
#### 3.8.2 Water Quality Environmental Consequences and Cumulative Effects

The Arizona Department of Water Resources (ADWR) encourages the use of renewable water supplies, particularly Arizona's entitlement to Colorado River water, instead of groundwater through a flexible and effective regulatory program for the underground storage, savings and replenishment of water. Using renewable supplies helps reduce groundwater pumping which has significantly depleted some aquifers. The recharge program restricts the type of direct reuse of reclaimed water based on its class. Class A reclaimed water can have a direct reuse for various practices such as irrigating food crops, recreational impoundments, and fire protection systems. Class B reclaimed water can be used for surface irrigation on an orchard or vineyard, golf course irrigation, and dust control. Pima County received an Aquifer Protection Permit that reclassified the Class B+ effluent at the Tres Rios WRF to Class A+ on June 15, 2016 and is approved to last the life of the project. This will allow the effluent to be used on any crop, including food crops. The effluent could not be used on any food crop if the quality testing fails. Therefore, there would be no change to water quality as a result of the proposed project.

#### 3.8.3 Water Quality - No Action Alternative

Under the No Action Alternative, there would be no impacts to water quality and the water would continue to discharge from the Tres Rios WRF to the Santa Cruz River. However, Metro Water and Pima County could complete the project without Reclamation, and we would continue to receive 50% LTSC for managed recharge, to be used for water deliveries or sold to obtain money for the Cooperative Fund.

#### Effluent Reuse at a Groundwater Savings Facility Final EA 3.0 – Affected Environment, Environmental Consequences and Cumulative Effects



### Figure 3.4 - Map of Santa Cruz Watershed

http://www.epa.gov/region9/water/watershed/pdf/map-santa-cruz.pdf

## 3.9 Hydrology Current Condition

This section characterizes the hydrology conditions of the lower Santa Cruz River. The information below is based primarily on a report titled "Water in the Tucson Area: Seeking Sustainability" prepared by the Water Resources Research Center (WRRC 1999) of the University of Arizona and several reports prepared by the Pima Association of Governments for the Pima County Comprehensive Plan (Pima County 2014) and the Sonoran Desert Conservation Plan (Pima County 2001).

#### The Tucson Basin and the Santa Cruz River

Nearly all of the city of Tucson and its surrounding communities are located within the Tucson Basin. This broad valley is ringed by a number of mountain ranges that provide the origins for the numerous watercourses that transect the basin. Many of these rivers, creeks, and washes become tributaries that lead to the Santa Cruz River. Originating in Mexico and entering the state of Arizona approximately 65 miles south of downtown Tucson near the city of Nogales, the Santa Cruz River is one of the few rivers in the region that flows in generally a south to north direction. The water of the river has long served as a vital source of life for people, wildlife, and a robust riparian plant community. This green ribbon that traverses the Sonoran Desert has historically been the primary artery for sustaining life and economic development in the Tucson Basin. Located in the eastern portion of the Tucson Basin, Pantano Wash originates as Rincon Creek draining the Rincon Mountains. Tanque Verde Creek runs westward through the valley that separates the Rincon Mountains and the Santa Catalina Mountains. Pantano Wash and Tanque Verde Creek join near Craycroft Road to form the Rillito River, one of the largest tributaries of the Santa Cruz River. The Rillito River connects with the Santa Cruz River inside the study area, near Orange Grove Road. An additional waterway, the Canada del Oro Wash also joins the Santa Cruz River slightly further to the north. The Santa Cruz River, the Rillito River, and the Canada del Oro Wash combine to drain a majority of the flows within the Tucson Basin.

The Santa Cruz River is now an ephemeral stream that flows mainly as a result of seasonal storm events. Occasionally, during years of heavy precipitation, some water in the Santa Cruz River can flow north to reach the Gila River west of Phoenix, then continue to the Colorado River and the Gulf of California. As the Santa Cruz River flows past the study area to north, the channel gradient diminishes somewhat, with the channel eventually becoming a series of braided and discontinuous channels. As a result, during most years, flood flows spread out and deposit sediments before reaching the Gila River. Two water treatment facilities are located on the Santa Cruz River within the study area, the Agua Neuvo WRF and the Tres Rios WRF. The Agua Nueva WRF was established in 1951 and serves the urban Tucson area that lies southerly of the Rillito Creek. The Tres Rios WRF was established in 1977 and serves the northern parts of the Tucson metropolitan area, Oro Valley, and a major portion of the Town of Marana. Effluent released from the facilities provides a perennial source of flow in a portion of the Santa Cruz River.

#### Effluent Conditions and Losses

Infiltration rates for 2012 and 2014 were determined as a function of reach length in miles to be approximately 4.0 af/mile/day (ACE 2010), while evaporation was estimated by multiplying the average annual evaporation rate of 6.3 feet/year by the open water surface area (Galyean 1996). Consumptive use was based on the area of existing cottonwood-willow and riverbottom wetland areas by consumptive rates of 8.0 feet/year and 6.0 feet/year respectively. Total infiltration rate for 2012 and 2014 was 25,500 af and 31,000 af at approximately 52% and 68% (Figure 3.5 and 3.6). The total infiltration rate for 2015 is estimated to be up around 89% at approximately 7af/mi/day.

In 2012 effluent discharges at the Agua Nueva and Tres Rios WRFs were approximately 24,500 AFA each (Pima County 2012). Both WRFs recently underwent upgrades and expansion to improve effluent quality while changing treatment capacity at Tres Rios to 50 million gallons a day (from 37.5 mgd) and to 32 mgd (from 41 mgd) at Agua Nueva. A plant interconnect pipeline was constructed between both facilities allowing transfer of effluent to Tres Rios where sufficient excess capacity exists. The plant interconnect will also be used to transfer raw sludge to Tres Rios for treatment.

Other entities evaluating the withdrawal of their effluent from the Santa Cruz River present a foreseeable impact to wildlife and their habitat. The extent of that impact depends on how much effluent they can reuse and what will be left in the river to maintain habitat. Currently Pima County and Tucson Water are evaluating the feasibility of diverting 6,000 AFA of effluent from the Agua Nueva WRF to an artificial recharge facility. Utilizing a recharge facility will allow them to continue their current management practices of using well pumping to meet peak demand while banking their water resources for future system needs. Effluent from the Agua Nueva WRF now only makes it to the Cortaro Road gage during January, February, and December with an approximate flow of 10.2 af/day. The remainder of the year the flow stops approximately 5.03 miles downstream from the Agua Nueva WRF, which is 0.56 miles upstream of the Ina Road Bridge. Future discharges from that water reclamation facility will continue to maintain the 5.03 miles of surface flow. Currently Pima County and Tucson water only plan to remove the 6,000 AFY of effluent when there is excess above that base flow, expecting to maintain the existing 35.9 acres of riparian habitat along that reach of the river (Figure 3.7). However, there is no agreement that guarantees the existing surface flow will be maintained within the river. Future conditions may change causing Pima County and Tucson Water to divert more effluent away from the river. If that would happen the quantity and quality of riparian habitat between the Agua Nueva WRF would decrease

The planned reuse of effluent would actually make some positive impact because it would replace groundwater pumping. Unfortunately, that small positive impact is outweighed by the inevitable loss of riparian habitat. While that reach of the Santa Cruz River functions as a non-natural perennial system, the discharge of effluent into the river for the past several decades has created hundreds of acres of quality riparian habitat. Resident and migratory wildlife that utilize those areas will either be forced elsewhere or they will eventually decline or disappear. Over time as the lack of water takes its toll, biotic conditions along the impacted areas would transition to an upland community as was seen at the non-effluent dependent Columbus Dry site (HEG 2013).

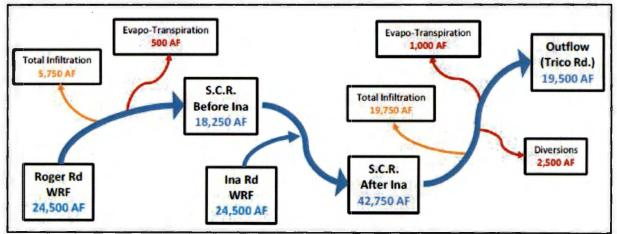


Figure 3.5 Flow conditions and losses along the lower Santa Cruz River in 2012

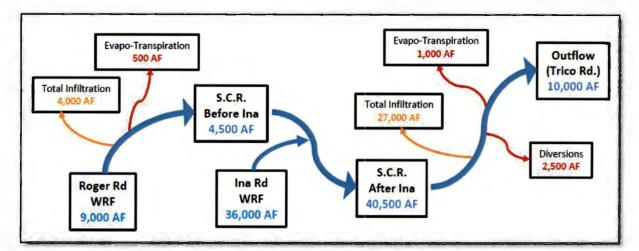
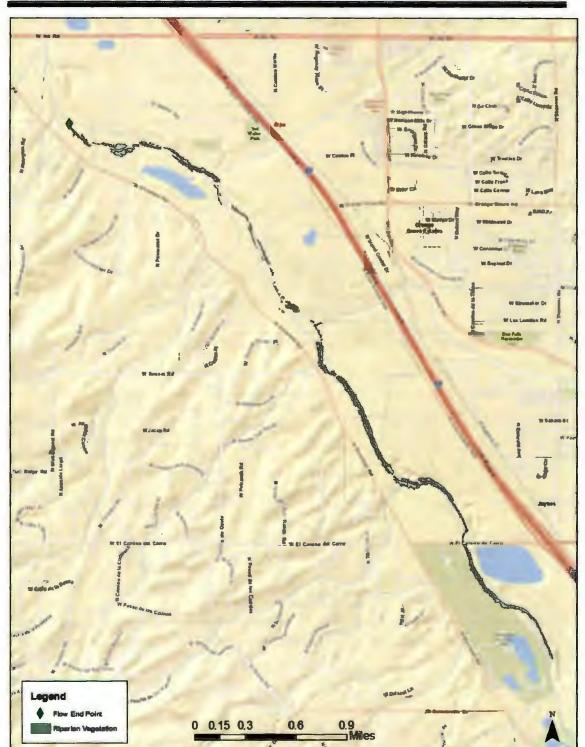


Figure 3.6 - Flow conditions and losses along the lower Santa Cruz River in 2014



Effluent Reuse at a Groundwater Savings Facility Final EA 3.0 – Affected Environment, Environmental Consequences and Cumulative Effects

Figure 3.7 - Riparian vegetation recorded from the outlet of the Agua Nueva WRF to the surface flow end point.

#### **Groundwater** Aquifers

The Tucson Basin can be divided into four geologic units, the Pantano Formation, Tinaja Beds, Fort Lowell Formation, and recent surficial deposits. These four units are hydrologically connected to varying degrees and are the units that form the main aquifer in the Tucson Basin. Surficial deposits consist of clay, sand, and rock that have washed from the surrounding mountains and accumulated over the past several thousands of years. Groundwater is stored in the open spaces between the particles of sand and rock within these formations. The alluvial basin fill deposits contain the groundwater supply throughout the region. It is this groundwater aquifer that supplies the metropolitan and rural water needs in the area including domestic, industrial, and agricultural water demands.

Surficial alluvial deposits in the river along Ina Road consist of unconsolidated sand, sandy gravel, and gravel that generally reach a depth of less than 100 feet. In channel deposits serve as infiltration paths for storm water flows to recharge the deeper basin-fill units. Areas outside of the main river channel typically consist of over-bank flood deposits made of silty-clayey to gravelly sandy loams. These over-bank flood deposits generally range from 10 to 20 feet thick. Over-bank flood deposits adjacent to the river channel contribute little to the infiltration and recharge of the basin fill units. The hydraulic characteristics of these surficial alluvial deposits are important for any potential recharge and habitat restoration efforts. The Fort Lowell Formation consists of unconsolidated to moderately consolidated silty sands to clayey silts that are 300 to 400 feet thick throughout most of the basin. These deposits thin towards the margins of the basin. No outcrops of this formation are found within the study area. The Fort Lowell Formation is a highly permeable unit which supplies most of the groundwater used in the Santa Cruz River Basin. Well yields from this formation typically range from 500 to 1,500 gallons per minute. The Tinaja Beds form a major part of the aguifer in the Santa Cruz River Basin and range from sandstones and conglomerates to clayey siltstones and mudstones. At the edges of the basin the Tinaja Beds range from several hundred feet to at least 2,000 feet thick. In the center of the basin, the beds may be as much as 5,000 feet thick. Well yields from within this formation range from less than 100 gallons per minute in the finer-grained layers to over 600 gallons per minute from the more permeable coarse-grained layers.

The Pantano Formation consists of well- to poorly consolidated sandstones, conglomerates, silty sandstones, mudstones, and gypsiferous mudstones in the Santa Cruz River Basin. Because of the great depth to this formation in the center of the basin as well as relatively low well yields, the Pantano Formation is not widely used as a source of groundwater. Those wells that have been completed within the Pantano Formation typically yield several hundred gallons per minute. The distance from land surface to the water table is termed "depth to water." The present depth to water in the Tucson area ranges from less than 50 feet to more than 700 feet. In certain parts of the Tucson Mountains, it is as much as 900 feet. Groundwater movement in the subbasin is from the mountain-front recharge areas towards the central axis of the valley, continuing on towards the north and northwest, parallel to the Santa Cruz River flow channel. The flow rate is on average only about a few hundred feet per year, or a foot or two per day.

Since 1940, groundwater levels have declined more than 200 feet in portions of the Tucson Basin. Groundwater levels have declined over 150 feet in the southern Avra Valley, near the northern portion of the Tres Rios del Norte study area. Groundwater levels continue to decline at a rate of four to five feet per year in some portions of the basin. Water levels near Ina Road currently range from approximately 100 to 250 feet below the land surface, but are shallowest south of Avra Valley Road and deepest further north. Extensive groundwater pumpage for irrigation and municipal uses has caused long-term groundwater-level declines throughout much of the Santa Cruz River Basin. Recently, replacement of agricultural pumping with Central Arizona Project (CAP) water has resulted in water level rises north of Avra Valley Road. However, when compared to historic data, the water table has shown a net decline. These long-term water-level declines have resulted in aquifer compaction and associated land subsidence of up to 0.5 feet in the Santa Cruz River Basin.

#### 3.9.1 Hydrology and Water Resources Environmental Consequences and Cumulative Effects

As mentioned previously, the Santa Cruz River is perennial at various reaches due to discharge of treated effluent from two treatment plants. The factors that have the greatest influence on flow within those reaches are the locations of wastewater reclamation facilities and their discharge, infiltration of effluent within the river, vegetation consumption use, and evapotranspiration. The diversion of additional effluent would decrease the volume of water and the extent of surface flows. This would not only lead to the loss of riparian vegetation that is reliant on those flows, but the wildlife that is also dependent on that habitat.

### 3.9.2 Hydrology and Water Resources No Action Alternative

Under the No Action Alternative, no additional effluent would be diverted from the river. However, there are other owners of effluent discharged from the Tres Rios WRF, and Reclamation could lose an opportunity to assist with meeting our firming obligations under the SAWRSA and AWSA.

### 3.10 Cultural Resources

The Natural Historic Preservation Act (NHPA) (P.L. 89-665) of 1966, as amended, establishes a program for the preservation of historic properties throughout the United States. It preserves our Nation's historic heritage and cultural foundations. Section 106 of the NHPA stipulates that agencies must take into account the effect of any proposed Federal or federally assisted undertaking on any district, site, building, structure, or object that is included in or eligible for inclusion in the National Register of Historic Places.

#### 3.10.1 Cultural Resources Current Conditions

Reclamation conducted a Class I literature review of to identify previous projects and recorded cultural resources within a half mile of the proposed project area (Jelinek 2015). The literature review identified 57 archaeological projects and 27 archaeological sites within a half-mile of the proposed project. Two archaeological sites were identified within the boundary of the project area, the Costello-King Site (AZ AA:12:503[ASM]) and Las Capas (AZ AA:12:111[ASM]).

The Costello-King Site is described as a prehistoric agricultural site dating primarily to the San Pedro phase of the Late Archaic period (ca. 1200-800 B.C.). The site consists of numerous deeply buried pits, hearths, and canals. In addition, human remains have been previously recorded at the site. The Costello-King Site has been determined eligible for inclusion in the National Register of Historic Places under Criterion D.

In 1998 and 1999, Statistical Research conducted Phase I data testing and Phase II data recovery in the main portion of the site north of Ina Road, frequently called the Ina-Trico locus or parcel. Statistical Research excavated 1,180 m of trench and identified 17 features during Phase I data testing excavations (Riggs 1998). During Phase II data recovery, Statistical Research investigated a channel feature and excavated an additional two trenches, identifying ten more features (Riggs et al. 2000).

The pipeline for this proposed project is situated partly within the western leg of the Costello-King Site. It begins at an existing manhole south of Ina road and runs 65 ft to the end of the site's southern boundary. This portion of the site has been heavily disturbed by the construction and widening of Ina Road, as well as continued urban development.

Las Capas is described as a prehistoric occupation site dating primarily to the San Pedro phase of the Early Agricultural period (ca. 1200-800 B.C.). The site consists of numerous pithouses, pits, hearths, canal segments, and activity areas. In addition, human remains have been recorded at the site. Las Capas has been determined eligible for inclusion in the National Register of Historic Places under Criterion D.

Las Capas was first recorded in 1979 as part of the Canada del Oro Sewer Project (1976-1.ASM) and has been rerecorded during survey a total of six times. Las Capas also has been subjected to six testing projects, three data recovery projects, and six monitoring projects. Most recently, the site was investigated intensely as part of Pima County's Ina Road Regional Wastewater Reclamation Facility Expansion and Upgrades Project (Vint and Nials 2015; Whitney et al. 2015). Between 2008 and 2009, and again between 2012 and 2013, Desert Archaeology conducted Phase I and Phase II data recovery as Las Capas (Vint and Nials 2015). Excavations across the site resulted in the identification of more than 5,500 features, of which 3,455 were excavated or tested, as well as the recovery of approximately 113,000 artifacts and 7,300 samples. The proposed project area is situated partly within the very western portion of Las Capas and runs along the boundary of Locus I, where the retention basin is located. In October 2009, Desert Archaeology excavated eight trenches within Locus I; however, only T303 and T306 yielded any cultural material. A pit (F25002) was identified on the eastern end of T303, with a biface nearby, while flaked stone was recovered in the western edge of the trench (Whitney et al. 2015). A second pit was identified in T306 (F25001).

Following completion of Phase I investigations at Locus I, and consultation with affiliated Tribes and the Arizona State Historic Preservation Office (SHPO), the Pima County archaeologist recommended archaeological monitoring for future excavations within the retention basin (Locus I). Locus I was not subjected to Phase II data recovery (Whitney et al. 2015). In June 2010, Desert Archaeology monitored mechanical excavation of the retention basin (Locus I). Two additional features were identified during this undertaking, a roasting pit (F25003) and a possible canal (F25004) (Whitney et al. 2015).

#### 3.10.2 Cultural Resources Environmental Consequences and Cumulative Effects

Because the project is taking place within the boundaries of two known archaeological sites, Reclamation determined that this project will have an adverse effect on historic properties. Given the scale of disturbance at the southern margin of the Costello-King Site, the previous investigations at Las Capas, the limited amount of cultural deposits identified during Phase I investigations in Locus I (the retention basin), the recommendations of the Pima County archaeologist, and the previous concurrence of the Arizona SHPO, Reclamation will require monitoring of all ground disturbing activities in areas where undisturbed soils may be present during the construction of the proposed pipeline.

Monitoring will be conducted following Arizona state guidelines and regulations. A project-specific permit from the Arizona State Museum will be obtained prior to construction, referencing Pima County's repository agreement, as any artifacts recovered during monitoring would be from County land. Given that ground disturbance will be limited; Reclamation does not anticipate that any subsurface deposits will be encountered. However, should cultural remains be identified during construction, ground disturbing activities will be halted until the monitor assesses the discovery and records it. The monitor will notify the Bureau of Reclamation, Pima County, and the Arizona State Museum of the discovery within 24 hours. In the event that the discovery is small, such as an artifact(s), a pit, or a hearth, the monitor shall excavate the discovery entirely and document the results so that construction may proceed. A monitoring report shall be provided to the Bureau of Reclamation, Arizona State Museum, Pima County, Arizona StHPO, and affiliated Tribes following completion of the project.

In the event that human remains are encountered, construction shall cease and Reclamation, Arizona State Museum, and Pima County will be notified so that cultural groups who claim cultural affinity to them can make appropriate arrangements for the disposition and reburial of the remains. The human remains will be removed from the site by a professional archaeologist pending consultation and review with the Arizona State Museum, Pima County, and affiliated groups.

Reclamation submitted a report to the Arizona SHPO with its preliminary findings and received concurrence on November 13, 2015. Pima County also agreed with these findings in their November 16, 2015 letter. Additionally, Reclamation sent consultation letters regarding its recommendations to the following culturally affiliated Tribes: Ak-Chin Indian Community, Gila River Indian Community, Hopi Tribe, San Carlos Apache Tribe, Salt River Pima-Maricopa Indian Community, Tohono O'odham Nation, White Mountain Apache Tribe, and Pascua Yaqui Tribe. The Tohono O'odham Nation, the Hopi Tribe, and the White Mountain Apache Tribe provided comments and did not object to monitoring.

In consultation with Pima County regarding the proposed pipeline, the County expressed concerns that the pipeline would be vandalized if left exposed on the surface. They proposed that Reclamation cover the pipeline using material (soil) they would be removing from Emergency Overflow Basin #4 as part of an independent County project to reline the basin. Because the material from Emergency Overflow Basin #4 was generated from storm events and sheet wash and no new excavation below the existing depth of the retention basin shall occur, there will be no adverse effects to any cultural resources as a result of removing this material and transporting it for use on the project.

The agreement to bury portions of the pipeline resulted in changes to the project design and expansion of the area that would be excavated within and adjacent to the archaeological sites. Reclamation submitted a revised Class I report for consultation to all parties on February 4, 2016, addressing these changes and requesting monitoring as a mitigation strategy. Reclamation received concurrence with these findings and recommendations from Pima County on February 26, 2016 and positive responses from the Hopi Tribe on February 9, 2016, the White Mountain Apache Tribe and the San Carlos Apache Tribe on February 16, 2016, and the Gila River Indian Community on March 10, 2016. The Arizona SHPO contacted Reclamation to request a revision to their finding of "adverse effect" to "no adverse effect pending the results of archaeological monitoring." Reclamation complied with this request and received concurrence from the Arizona SHPO on March 16, 2016. Reclamation has retained the services of a cultural resources contractor to conduct archaeological monitoring during project construction.

#### 3.10.3 Cultural Resources No Action Alternative

If the No Action Alternative is chosen as the best decision, Reclamation would not need to consult with the SHPO or the Tribes, because there would be no ground disturbance and the water would continue to be discharged into the river. No adverse impacts to cultural resources would occur under the No Action alternative.

# 4.0 List of Preparers

Kimberly Musser, Environmental Protection Specialist (NEPA), Department of the Interior, Bureau of Reclamation; Lower Colorado Region, Phoenix Area Office.

Thomas Bommarito, Wildlife Biologist, Department of the Interior, Bureau of Reclamation, Lower Colorado Region, Phoenix Area Office.

Danny Falcon, P.E. Civil Engineer Department of the Interior, Bureau of Reclamation Lower Colorado Region, Phoenix Area

Eve Halper, PhD., Geography, Program Development Division, Department of the Interior, Bureau of Reclamation Lower Colorado Region, Phoenix Area Office

Frank (Eric) Holler, P.E. Civil Engineer, (retired) Program Development Division, Department of the Interior, Bureau of Reclamation Lower Colorado Region, Phoenix Area Office.

Lauren Jelinek, PhD, Archaeologist, Environmental Division, Department of the Interior Bureau of Reclamation

Nathan Lehman, Civil Engineer, Program Development Division, Department of the Interior, Bureau of Reclamation, Lower Colorado Region, Phoenix Area Office

Lawrence Marquez, Program Manager, Native American Affairs, Department of the Interior, Bureau of Reclamation, Phoenix Area Office

Jeff Riley, P.E. Supervisor, Engineering Division, Department of the Interior, Bureau of Reclamation Lower Colorado Region, Phoenix Area Office

# 5.0 Persons and Agencies Consulted

## 5.1 **Persons Consulted:**

John McGlothlen, (retired) Environmental Protection Specialist, Bureau of Reclamation Alexander Smith, Deputy Area Manager, Bureau of Reclamation Katherine Verburg, (retired) Department of the Interior Solicitor

## 5.2 Agencies Consulted:

An electronic copy of this final EA and FONSI have been posted for public viewing and comment on reclamation's Phoenix Area Office website at <u>www.usbr.gov/lc/phoenix</u>. Emails of the Notice of Availability and EA were distributed to the following entities:

- 1. Arizona Department of Water Resources
- 2. Bureau of Indian Affairs
- 3. Central Arizona Water Conservation District
- 4. Arizona Game and Fish Department
- 5. U.S. Fish and Wildlife Service
- 6. City of Tucson
- 7. Metropolitan Domestic Water Improvement District
- 8. Cortaro Marana Irrigation District

## 6.0 Reference List

- 40 CFR Part 1500-1508 Regulations for the Implementation of the National Environmental Policy Act. (2005). (Original Work Published 1970, amended 1986).
- 43 CFR Part 46 Department of the Interior Office of the Secretary. Implementation of the national Environmental Policy Act (NEPA) of 1969. (2008).
- AGFD (Arizona Game and Fish Department). (2012). The Pima County Wildlife Connectivity Assessment: Report on Stakeholder Input.
- Aquatic Consulting and Testing. (2013). Santa Cruz River Macroinvertebrate Study. Tempe, Arizona, USA.
- Arizona Water Settlements Act, P.L. 108-451. (2004, December)
- Audubon Organization Yellow-billed Cuckoo. (2014, September). Coccyzua americanus. http://birds.audubon.org/birds/yellow-billed-cuckoo
- Baveye, P. and A. Valocchi, (1989). An evaluation of mathematical models of the transport of biologically reacting solutes in saturated soils and aquifers. Water Resources Research 25:413-1421.
- Baveye, P. P. Vandevivere, B. Hoyle, P. DeLeo & D. de Lozada, (1998).
   Environmental impact and mechanisms of the biological clogging of saturated soils and aquifer materials. Critical Reviews in Environmental Science and Technology. 28:123-191.
- Berry, T. 2014. Pima County Regional Wastewater Reclamation Department. Personal communication. (2014 September).
- Bouwer, H. (2002). Artificial recharge of groundwater: hydrogeology and engineering. Hydrogeology Journal 10:121-142.
- Brown, D.E. (1994). Biotic Communities, Southwestern United States and Northwestern Mexico. University of Utah Press.
- Case, N. (2012). Environmental Controls on Clogging in Effluent-Dominated Waterways. MS Thesis, Arizona State University, Tucson, Arizona, USA.
- Corman, T.E (2005). Yellow-billed cuckoo. In: Corman, T. E., and Wise-Gervais (editors), The Arizona Breeding Bird Atlas. University of New Mexico Press, Albuquerque, USA.

- Debano, L.F., J.N. Rinne, and M.B. Baker, Jr. (2003). Management of natural resources in riparian corridors. Journal of the Arizona-Nevada Academy of Science. 35:58-70
- Eisenmann, H., P. Burgherr & E. Meyer, (1999). Spatial and temporal heterogeneity of an epilithic streambed community in relation to the habitat templet. Canadian Journal of Fisheries and Aquatic Sciences 56:1452-1460.
- Ffolliott, P.F., M.B. Baker, Jr., L.F. DeBano, and D.G. Neary. (2004). Introduction. In: Baker M.B. et al. (eds.), Riparian areas of the Southwestern United States: Hydrology, ecology and management. CRC Press. Boca Raton, FL. pp. 1-9.
- Galyean, K. 1996. Infiltration of Wastewater Effluent in the Santa Cruz River Channel, Pima County, Arizona. Water-Resources Investigations Report 96-4021, U.S. Geological Survey, Tucson, Arizona.
- Gebler, J., (1998). Water Quality of Selected Effluent-Dependent Stream Reaches in Southern Arizona as Indicated by Concentrations of Periphytic Chlorophyll and Aquatic-Invertebrate Communities. Water-Resources Investigations Report 98-4199, USGS.
- Gaines, D. and Laymon, S.A. (1984). Decline, status and preservation of the yellowbilled cuckoo in California. Western Birds 15:49-80.
- HEG (Harris Environmental Group). (2013). Lower Santa Cruz River Riparian Vegetation 2013 Survey Report. Tucson, Arizona, USA.

Hindricks, David M. (1985). Arizona Soils, College of Agriculture University of Arizona.

- Jelinek, Lauren E. 2015.Cultural Resources Clearance for the Construction of a Temporary Project to Reuse Effluent for Tres Rios' Water Reclamation Facility at a Ground Water Savings Facility, Tucson, Pima County, Arizona. DI-BR-PXAO-ICRS-2015-029. Ms on file at Bureau of Reclamation, Phoenix Arizona Office, Glendale, Arizona.
- Lacher, L, (1996). Recharge characteristics of an effluent dominated stream near Tucson, Arizona. Doctoral dissertation, Dept. of Hydrology and Water Resources, University of Arizona, Tucson, Arizona, U.S.A.
- Novak Environmental, Inc.(2001). Regulated Riparian Habitat Mitigation Standards and Implementation Guidelines. Supplement to Title 16, Chapter 16.54 of the Watercourse and Riparian Habitat Protection and Mitigation requirements. Prepared for Pima County Department of Transportation and Flood Control District.

- Pase, C.P. and E.F. Layser. (1977). Classification of riparian habitat in the southwest. In: R.R. Johnson and D.A. Jones (tech. coord.). Importance, Preservation and Management of Riparian Habitat: a Symposium. USDA Forest Service General Technical Report RM-43. Tucson, AZ. pp. 5-9.
- Pima County Association of Governments. (2002, April). The Water Quality of Priority Streams in Pima County Prepared for the Pima County Comprehensive Plan and Sonoran Desert Conservation Plan. <u>http://rfcd.pima.gov/reports/pdfs/wqpriority\_streams.pdf</u>
- Pima County. (2001). Sonoran Desert Conservation Plan. Pima County, Arizona, USA.
- Pima County. (2011). Protecting our land, water, and heritage: Pima County's votersupported Conservation Efforts. Pima County, Arizona, USA.
- Pima County. (2012). Effluent Generation and Utilization Report: Pima County Regional Wastewater Reclamation Department. Pima County, Arizona, USA.
- Pima County. (2014). Pima County Comprehensive Plan. Pima County, Arizona, USA.
- Riggs, C. R., (1998) Archaeological Testing at the Ina/Trico Locus of the Costello-King Site (AZ AA:12:503[ASM]). Technical Report 98-37. Statistical Research, Tucson, Arizona.
- Riggs, C. R., W. L. Deaver, and J. A. Ezzo, (2000). The Structure of a Late Archaic Agricultural Field: Data Recovery at the Ina-Trico Locus of the Costello-King Site (AZ AA:12:503[ASM]). Technical Report 00-55. Statistical Research, Tucson, Arizona.
- Sferra, S. (2015, October). Western yellow-billed cuckoo lead, U.S. Fish and Wildlife Service. Personal communication October.
- Stromberg, J. (1993). Fremont Cottonwood-Goodding Willow Riparian Forests: A review of their ecology, threats, and recovery potential. Jornal of the Arizona-Nevada Academy of Science 27:97-110.
- Storey R., R. Fulthorpe & D. Williams, (1999). Perspectives and predictions on the microbial ecology of the hyporheic zone. Freshwater Biology 41:119-130.
- Tonn, S. (2014, July). Heritage Data Management System Program Supervisor, Arizona Game and Fish Department. Personal communication July.

# Effluent Reuse at a Groundwater Savings Facility Final EA 6.0 – Reference List

- United States. Army Corps of Engineers (ACOE).(2010, January). Tres Trios del Norte, Draft Feasibility Report, Ecosystem Restoration Feasibility Study. Los Angeles District.
- United States Department of Agriculture (USDA). (2012). Field Guide for Managing Saltcedar in the Southwest. Southwestern Region, Albuquerque, New Mexico, USA.
- United States Department of the Interior, Bureau of Reclamation Departmental Manual Part 516. (1998). Protection and Enhancement of Environmental Quality.
- United .States Department of the Interior, Bureau of Reclamation NEPA Handbook. (2002, February).
- United States Department of the Interior, Bureau of Reclamation. (2012, April). Enhanced Recharge Demonstration Project, Increasing Treated Effluent Recharge Rates in the Santa Cruz River, Tuscon, Arizona.
- United States Department of the Interior Bureau of Reclamation. (2008). Species Accounts for the Lower Colorado River Multi-Species Conservation Program. Available at: <u>http://www.lcrmscp.gov/reports/2008/species\_accounts\_sep08.pdf</u>
- United States Department of the Interior Bureau of Reclamation. (2014). Bureau of Reclamation's Climate Change Strategy.
- United Department of the Interior, United States Fish and Wildlife Service (USFWS). (2001). General Species Information. Yellow- Billed Cuckoo. Empidonax traillii extimus.
- United States Geological Survey.(2015, March). Santa Cruz River at Trico Road, NR Marana, AZ. <u>http://waterdata.usgs.gov/az/nwis/current?type=flow</u>
- Vint, James M. and Fred L. Nials (editors) (2015). The Anthropogenic Landscape of Las Capas, an Early Agricultural Irrigation Community in Southern Arizona. Anthropological Papers No. 50. Archaeology Southwest, Tucson, Arizona.
- Weedman, D., (1996). Status Review of Gila Chub, *Gila intermedia*, in the United States and Mexico, Technical Report 91, Nongame and Endangered Wildlife Program, Arizona Game and Fish Department
- Wharton, G., J. Cotton, R. Wotton, J. Bass, C. Heppell, M. Trimmer, I. Sanders & L. Warren, (2006). Macrophytes and suspension-feeding invertebrates modify flows and fine sediments in the Frome and Piddle catchments, Dorset (UK). Journal of Hydrology 330:171-184.

- Whitney, Gregory J., Robert J. Sinensky, George L. Tinseth, Barry Price-Steinbrecher, and Jessica Smith (2015). Las Capas Archaeological Project: Field Methods, the Retention Basin, and Extramural Feature Descriptions. Technical Report No. 2014-01. Desert Archaeology, Tucson, Arizona.
- WRRC (Water Resources Research Center). (1999). Water in the Tucson Area: Seeking Sustainability. University of Arizona Press, Tucson, Arizona, pp. 1-55.
- Zaimes, G., M. Nichols, and D. Green. . Crimmins, M., D. Green, M. Nichols, and G. Zaimes (editors). (2007). Defining Arizona's Riparian Areas and 1-69.

# Appendix A Summary Environmental, Rules, Regulations, and Instructions Considered

#### National Environmental Policy Act of 1969, as amended (NEPA) (P.L. 91-190)

This law requires Federal agencies to evaluate the potential consequences of major Federal actions. An action becomes "Federalized" when it is implemented by a Federal agency, wholly or partially funded with Federal monies, or requires authorization from a Federal agency. The intent of NEPA is to promote consideration of environmental impacts in the planning and decision-making processes prior to project implementation. NEPA also encourages full public disclosure of the proposed action, any action alternatives, potential environmental effects, and mitigation. This EA was made available for public comment and public comments were considered prior to making the decision to issue a Finding of No Significant Impact.

#### Fish and Wildlife Coordination Act (FWCA) (P.L. 85-624)

The FWCA provides a procedural framework for the consideration of fish and wildlife conservation measures in federal water resource development projects. Coordination with the Fish and Wildlife Service (FWS) is required on all federal water development projects. The effects of the CAP were originally addressed in an amended FWCA report prepared by the FWS in 1989. This proposed project results in no new water diversions or impoundments, nor does it result in development of or diversion of water into a water body. No further coordination pursuant to the FWCA is anticipated.

#### Endangered Species Act of 1973 (ESA) (P.L. 93-205)

The ESA provides protection for plants and animals that are currently in danger of extinction (endangered) and those that may become extinct in the foreseeable future (threatened). Section 7 of this law requires federal agencies to ensure that all federally associated activities do not have adverse impacts on the continued existence of threatened or endangered species or designated areas (critical habitat) that are important in conserving those species. Reclamation has concluded the Proposed Action would not affect any federally listed species and that a separate Biological Assessment does not need to be prepared.

#### The Migratory Bird Treaty Act (MBTA) of 1918, as amended

The MBTA implements various treaties and conventions between the United States and Canada, Japan, Mexico, and the former Soviet Union for the protection of migratory birds. The MBTA prohibits the take, possession, import, export, transport, selling, or purchase of any migratory bird, their eggs, parts, or nests. No migratory bird species are anticipated to be affected adversely as part of this action.

#### Wild and Scenic Rivers Act of 1968 (P.L. 90-542)

This law designated the initial components of the National Wild and Scenic River System. It established procedures for including other rivers or reaches of rivers that possess outstanding scenic, recreational, geologic, fish-and-wildlife, historic, cultural, or other similar resources, and preserving these rivers in a free-flowing condition. The Act applies to waters designated, or eligible for designation, as wild and scenic. The Santa Cruz River is not designated as wild and scenic.

#### Wilderness Act of 1964 (P.L. 88-577, as amended)

This act established the National Wilderness Preservation System to be comprised of federally owned areas designated by Congress as "wilderness areas," to be administered for the use and enjoyment of the American people in such manner as will leave them unimpaired for future use and enjoyment as wilderness, and provide for the protection of these areas and preserve the wilderness character. The project area contains no areas that are designated wilderness areas, or are eligible for designation.

#### Clean Water Act (CWA) (P.L. 92-500, as amended)

This law established the basic structure for regulating discharges of pollutants into the nation's rivers, lakes, estuaries, and coastal waters. Under Section 404 of the CWA, the U.S. Army Corps of Engineers (Corps) regulates the discharge of dredged and/or fill material into waters of the U.S. including wetlands. In addition, a Section 401 water quality certification and 402 Arizona Pollutant Discharge Elimination System permit are required for activities that discharge pollutants to waters of the U.S. The project will not discharge any effluent directly into a water of the U.S., therefore CWA 401 water quality certification and 402 or 404 permits are not required. Further, there will be no changes to current ongoing agricultural activities which would be subject to compliance under the CWA.

#### National Historic Preservation Act of 1966, as amended (NHPA) (P.L. 89-665)

All areas to be served CAP water as a result of this proposed action already have been subjugated and have been subject to irrigation. The proposed action would not result in changes to existing land use; therefore no effect to cultural resources is expected to occur.

#### Farmland Protection Policy Act (P.L. 97-98)

This law requires identification of proposed actions that would adversely affect any lands classified as prime and unique farmlands and minimizes the unnecessary and irreversible conversion of farmland to nonagricultural uses. The U.S. Department of Agriculture's Natural Resources and Conservation Service administers this act. There will be no changes to current agricultural activities as a result of this proposed action; therefore, no effect to any lands classified as prime and unique farmlands are expected to occur.

#### **Executive Order 11988 (Floodplain Management)**

This Presidential directive encourages Federal agencies to avoid, where practicable alternatives exist, the short- and long-term adverse impacts associated with floodplain development. Federal agencies are required to reduce the risk of flood loss and minimize the impacts of floods on human safety, health and welfare; and restore and preserve the natural and beneficial values served by floodplains in carrying out agency responsibility. The proposed action would not affect floodplains or increase the risk of floods.

#### Executive Order 12898 (Environmental Justice) (EO 12898)

This executive order requires Federal agencies to identify and address, as appropriate, disproportionately high and adverse human health or environmental effects of Federal actions on minority and/or low-income populations. Low-income populations include communities or individuals living in proximity to one another and meeting the U.S. Census Bureau statistical thresholds for poverty. Minority populations are identified where the percentage of minorities in the affected area exceeds 50 percent, or where the minority population percentage of the affected area is meaningfully greater than the minority population's percentage of a much broader area. No adverse effects to low income or minority populations are expected as a result of the implementation of the proposed action.

#### Executive Order 11990 (Wetlands) (EO 11990)

EO 11990 requires federal agencies, in carrying out their land management responsibilities, to take action that would minimize the destruction, degradation of wetlands; and take action to preserve and enhance the natural and beneficial values of wetlands. There are no wetlands in the project area that would be affected.

### Department of Interior, Secretarial Order, Indian Trust Assets (ITAs)

ITAs are legal interests in assets held in trust by the U.S. government for Native American tribes or individuals. These assets can be real property or intangible rights and include water rights, hunting rights, money, lands, minerals, and other natural resources. The trust responsibility requires that all Federal agencies take actions reasonably necessary to protect ITAs. No ITAs are expected to be impacted by the proposed action

## Appendix B SHPO Concurrence



IN REPLY REFER TO: PXAO-15.00 ENV-3.00 SHPO - 205 - 129 (1300 24) ARIZONIC CAATE OF CONTINUE OF CONTINUE

MAR 7 2016



Dr. James Cogswell Archaeologist State Historic Preservation Office Arizona State Parks 1100 West Washington Street Phoenix, Arizona 85007

Subject: Revised Section 106 Consultation on Effect – Temporary Project to Reuse Effluent From Tres Rios' Water Reclamation Facility – Section One (1), Township Thirteen (13) South, Range Twelve (12) East of the Gila and Salt River Baseline and Meridian, Pima County, Arizona

Dear Dr. Cogswell:

The Bureau of Reclamation, Phoenix Area Office (Reclamation) is submitting a revised consultation letter regarding the potential effects to cultural resources that may result from a proposed temporary project that would divert effluent from the Tres Rios Water Reclamation Facility (WRF) to a Ground Water Savings facility north of the WRF. Reclamation previously consulted on this action in letters to your office dated November 2, 2015 and February 4, 2016.

The project consists of 1,100 linear feet of pipe that runs along the perimeter of a retention basin from the WRF to an existing manhole south of Ina Road. A concrete slab will be placed near the WRF connection for a control station, which will be fenced. In consultation with Pima County, designers expressed concerns about potential vandalism of the pipeline if it was left above-ground, as was originally proposed. Reclamation has agreed to bury most of the pipeline to prevent damage from vandalism. The majority of the pipeline will be buried within the exterior southern and western existing, pre-disturbed, retention basin berms, and covered with clean fill provided by Pima County.

The area of potential effect (APE) has been previously surveyed and found to be partially within the site boundaries of AZ AA:12:111(ASM), also referred to as Las Capas, and AZ AA:12:503(ASM), also known as the Costello-King Site. Both of these sites have been previously determined eligible for inclusion in the National Register of Historic Places under Criterion D.

The APE consists of 1.26 acres. Much of the pipeline will be buried in pre-existing artificial berms where no cultural material is present or placed above-ground and covered with fill. It will be necessary to excavate a portion of the pipeline (91 linear feet) running from the control station to the retention basin berm located immediately south of Las Capas and a portion (35 linear feet) running from the northwest edge of the berm to the existing manhole near Ina Road within the boundary of the Costello-King Site. It will also be necessary to level some soil for the concrete pad and excavate holes for fence posts around the pad south of the Las Capas boundary. A revised map of this undertaking has been enclosed with this

letter. These portions of planned ground disturbance are located in areas that have been heavily disturbed by urban development, the expansion of Ina Road, and construction of the WRF.

2

Previous Phase I investigations conducted by Desert Archaeology at Las Capas identified limited subsurface deposits within the retention basin (Locus I). In 2009, Pima County, in consultation with the State Historic Preservation Office, determined that the construction could proceed on the retention basin under the supervision of archaeological monitors. Subsequent monitoring projects conducted by Desert Archaeology encountered a few deeply buried deposits within the northern half of the retention basin (Locus I). Given that the proposed project will have limited ground disturbance, not exceeding 6 feet in depth or 126 feet in length, and that the areas of planned disturbance are located south and west from the previously identified features in the retention basin, Reclamation does not anticipate that any intact subsurface deposits will be encountered during this project. Despite these extensive disturbances and previous investigations, it is possible that the proposed project could potentially impact undisturbed soil.

Because a portion of the APE is within the boundaries of Las Capas and the Costello-King Site, Reclamation had previously determined that this project would have an adverse effect on cultural resources and recommended archaeological monitoring of construction ground-disturbing activities. However, in a conversation with your office on February 29, 2016, you recommended that Reclamation revise its determination to a conditional determination of no adverse effect, pending the results of archaeological monitoring. Reclamation agrees with your recommendation that this is a more appropriate determination given that we do not anticipate that any intact archaeological deposits shall be disturbed during construction. Given the extent of the previous investigations at both the Costello-King Site and Las Capas, and previous recommendations made by Pima County, Reclamation recommends monitoring of all ground disturbing activities into potentially undisturbed soil during construction to ensure intact deposits are not disturbed.

In response to this discussion, Reclamation is submitting this revised letter to your office. Reclamation has conditionally determined that the proposed project shall have no adverse effect on cultural resources, pending the results of archaeological monitoring. We seek your concurrence with the findings above. If you have any questions, please contact Dr. Lauren Jelinek, Archaeologist, at 623-773-6263, or via email at ljelinek@usbr.gov.

Sincerely

Sean Heath

Chief, Environmental Resource Management Division

Enclosure

CONCUR and the Arizona State Historic Preservation Office

JUL 2 2 '16

UNS Childi

NOFCI

In ACL NO.

00

10

de

# Appendix C USFWS Consultation



#### United States Department of the Interior Fish and Wildlife Service

Arizona Ecological Services Office 9828 North 31st Avenue, C#3 Phoenix, Arizona 85051 Telephone: (602) 242-0210 Fax: (602) 242-2513

In Reply Refer to: AESO/SE 02EAAZ00-2016-I-0288

July 14, 2016

#### Memorandum

- To: Area Manager, Phoenix Area Office, Bureau of Reclamation, Phoenix, Arizona (Attention Leslie A. Meyers)
- From: Field Supervisor
- Subject: Review and Conference on the Construction of a Temporary Project to Reuse up to 7,000 Acre Feet of Effluent per Year at a Groundwater Savings Facility in Pima County, Arizona

We are in receipt of your request for informal consultation with the U.S. Fish and Wildlife Service (FWS) pursuant to section 7 of the Endangered Species Act of 1973 (16 U.S.C. 1531-1544 *et seq.*), as amended (Act) on the proposed construction of a temporary project to reuse up to 7,000 acre feet of effluent per year at a groundwater savings facility in Pima County, Arizona (proposed action). Your request was dated February 4, 2016, and was received by us on February 10, 2016.

We have reviewed the Biological Assessment for Construction of a Temporary Project to Reuse up to 7,000 Acre Feet Annually of Effluent at a Groundwater Savings Facility in Pima County (BA) transmitted with your February 4, 2016, memorandum and concur with your determination that the proposed action may affect, but is not likely to adversely affect, the endangered southwestern willow flycatcher (Empidonax traillii extimus) and its critical habitat and the threatened yellow-billed cuckoo (Coccyzus americanus) (and, in conference, its proposed critical habitat). A brief description of the proposed action appears below, and is followed by our rationale for concurrence.

#### **Description of the Proposed Action**

The detailed description of the proposed appearing in the BA (pages 1-4), is incorporated herein by reference, and is briefly summarized in the following paragraphs. The Bureau of Reclamation (Reclamation) proposes to deliver up to 7,000 acre feet per annum (AFA) of treated effluent generated at Pima County's Tres Rios Water Reclamation Facility (WRF) to a Groundwater Savings Facility (GSF). Reclamation would receive Long Term Storage Credits (LTSCs) from the Arizona Department of Water Resources (ADWR) for the amount of effluent that is conveyed to the GSF. Under the proposed action, the effluent would be conveyed to the Cortaro-Marana Irrigation District (CMID) GSF, to be used "in-lieu" of groundwater currently withdrawn by CMID.

The Tres Rios WRF is located in Pima County near Interstate 10 and Ina Road (see Figure 1 in the BA), and currently discharges treated effluent to the Santa Cruz River. Under the proposed action, the effluent generated at the WRF would no longer be discharged to the Santa Cruz River, and would instead leave the facility on the northwest side using a temporary above-ground pipeline connected to an existing manhole south of Ina Road. The manhole already connects to an existing Cortaro-CMID pipeline that discharges to the CMID canal east of I-10, and ultimately to the CMID GSF.

There would be minor construction of about 975 linear feet of pipeline between the Tres Rios WRF and the existing manhole; the pipeline connecting to the CMID canal and GSF is already in place. Approximately 255 linear feet of the pipeline would be buried to an approximate depth of 4 feet under an existing maintenance road. The remaining 720 linear feet of pipeline would be on the surface, but have loose fill laid on top to help hide its placement. The project would be limited to five years due to a planned widening of Interstate 10 that will result in the removal of the CMID pipeline. Reclamation will reevaluate the project at that time.

The action area for the proposed action includes all areas to be directly or indirectly affected by the proposed action, and corresponds to the areas identified as the Project Area and the Lower Santa Cruz Managed Recharge Project, Phase II, in Figure 1 on page 3 of the BA.

#### Background on the Species and Effects of the Proposed Action

The BA (see pages 10-19) contains a thorough accounting of the proposed action's impacts to the hydrology of the Santa Cruz River, and the resulting effects to aquatic and riparian habitat. We considered these effects in detail, and they are incorporated herein via reference.

### Southwestern Willow Flycatcher

The southwestern willow flycatcher was listed as endangered, without critical habitat, on February 27, 1995 (FWS 1995). A definitive determination of critical habitat was published on January 3, 2013 (78 FR 344). A complete description of the biology of the southwestern willow flycatcher is contained in the *Southwestern Willow Flycatcher Recovery Plan* (FWS 2002). The content of these documents is incorporated herein via reference. We also incorporate via reference the BA's detailed description of existing habitat types and their conditions as well as the status of southwestern willow flycatchers within the action area.

No southwestern willow flycatchers have been detected on the Santa Cruz River near the action area. The closest known breeding population is situated approximately 37-miles east on the lower San Pedro River (Sabra Tonn, Arizona Game and Fish Department [AGFD], pers. comm. 2014, as cited in the BA). While riparian habitat on the Santa Cruz River does not provide ideal conditions, it is considered good quality habitat that would at least provide suitable migratory habitat. Surveys organized by the Town of Marana in preparation for replacement of the Ina

2

3

Road Bridge (situated in close proximity to the Tres Rios WRF) have not detected any southwestern willow flycatchers (see page 10 in the BA).

The proposed action's diversion of up to 7,000 AFA of effluent from the Santa Cruz River to the CMID USF would cause the loss of 74.9 acres of riparian habitat along a distance of approximately 5.04 miles. The riparian vegetation, which is primarily composed of Fremont cottonwood (*Populus fremontii*), Goodding's willow (*Salix gooddingii*), and tamarisk (*Tamarix spp.*), would exhibit stress and, ultimately, mortality, after the diversion. The eventual ephemeral ecosystem would eventually be colonized and occupied by xeroriparian species, including velvet mesquite (Prosopis velutina) and foothill and blue palo verde (*Parkinsonia microphylla* and *P. florida*, respectively).

We concur that the proposed action is not likely to adversely affect the southwestern willow flycatcher for the following reasons:

- We are aware of no detections of southwestern willow flycatcher or documentation of breeding activities in the action area. This renders the effects of the proposed action discountable in that they are unlikely to occur.
- The transition from a mesoriparian plant community to a xeroriparian plant community will still permit the site to function as a stopover site for southwestern willow flycatchers, albeit with a reduced insect prey base precipitated by the loss of surface flows. This renders the effects of the proposed action insignificant in that they are unlikely to reach the scale where take occurs.
- There is no southwestern willow flycatcher critical habitat in the action area; therefore, none will be affected.

### Yellow-billed Cuckoo

The yellow-billed cuckoo was listed as a threatened species under the ESA on October 3, 2014 (79 FR 59992) (USFWS 2014b). Critical habitat for the yellow-billed cuckoo was proposed on August 15, 2014 (79 FR 48548) (USFWS 2014a). Proposed critical habitat encompasses 546,335 acres across the western United States. A revised proposed rule that may include additional proposed critical habitat is under development. The biology and status of the species are described in our April 28, 2016, Amended Final Reinitiated Biological and Conference Opinion for the Rosemont Copper Mine, Pima County, Arizona (File Number 22410-2009-F-0389R1) (Rosemont BCO, pages 224-229). The contents of these documents are incorporated herein by reference.

The BA (page 10) states that yellow-billed cuckoos are likely to migrate through the action area (Sabra Tonn, Arizona Game and Fish Department [AGFD], pers. comm. 2014; Susan Sferra, U.S. Fish and Wildlife Service [FWS], pers. comm. 2015, both as cited in the BA). We are not aware of any data that would indicate that yellow-billed cuckoos breed in the action area.

We concur that the proposed action is not likely to adversely affect the yellow-billed cuckoo for the following reasons:

• We are aware of two detections of the yellow-billed cuckoo in the action area; breeding is not known to occur there. This renders the effects of the proposed action discountable in that

they are unlikely to occur.

- The transition from a mesoriparian plant community to a xeroriparian plant community will
  still permit the site to function as a stopover site for yellow-billed cuckoos as well as foraging
  habitat for individuals that may occupy mesoriparian habitat in unaffected areas elsewhere,
  albeit with a reduced insect prey base precipitated by the loss of surface flows. This renders
  the effects of the proposed action insignificant in that they are unlikely to reach the scale
  where take occurs.
- There is no proposed yellow-billed cuckoo critical habitat in the action area; therefore, none will be affected.

This concludes informal consultation for Reclamation's proposed action and further serves as a conference report for the proposed critical habitat for the yellow-billed cuckoo. No further section 7 consultation is required for this project at this time. Should project plans change, or if information on the distribution or abundance of listed species or critical habitat becomes available, our determinations may need to be reconsidered. We note, in particular, there will be a future revision to yellow-billed cuckoo proposed critical habitat followed by the eventual publication of a final critical habitat rule. These future actions may influence the analyses contained in this memorandum of concurrence.

In all future correspondence on this project, please refer to consultation number 02EAAZ00-2016-I-0288. Should you require further assistance or if you have any questions, please contact Jason Douglas at (520) 670-6150 (x226) or Jean Calhoun at (x223).

Steven L. Spangle

cc (hard copy):

Field Supervisor, Fish and Wildlife Service, Phoenix, Arizona (2 copies) Jean Calhoun, Assistant Field Supervisor, Fish and Wildlife Service, Tucson, AZ

cc (electronic copy):

Chief, Habitat Branch, Arizona Game and Fish Department, Phoenix, AZ (pep@azgfd.gov) Raul Vega, Regional Supervisor, Arizona Game and Fish Department, Tucson, AZ

filename: U:SAWRSA Implementation - Santa Cruz River Effluent Recharge/Draft Santa Cruz River SWARSA Effluent Recharge Project Concurrence.docx

Tab Bommarito, Wildlife Biologist, Bureau of Reclamation, Phoenix, AZ

# Appendix D Comments Received

29/2016

DEPARTMENT OF THE INTERIOR Mail - Draft EA comments



Musser, Kimberly <kmusser@usbr.gov>

Draft EA comments
1 message

Lewis, Charles <chip.lewis@bia.gov> To: Kimberly Musser <kmusser@usbr.gov>

Wed, Feb 3, 2016 at 6:13 AM

Ms. Musser,

The Bureau of Indian Affairs, Western Region, Branch of Environmental Quality Services, has taken a cursory look at the Draft Environmental Assessment (EA) for the Construction of a Temporary Project to Reuse up to 7,000 Acre Feet Annually of Effluent at a Groundwater Savings Facility in Pima County. I have also consulted with our Water Resources Branch. No issues or concerns related to the subject Draft EA were identified. Therefore, BIA Western Region has no comment at this time.

Thank you for the opportunity to participate and comment on Reclamation's Draft EA.

Chip Lewis

Chip Lewis Environmental Protection Specialist DOI-BIA/WRO/DOT (602) 379-6782

htps://w.ali.google.com/mail/uO/?u=25&=a0a753b1018ariew=ptSs.ear.ot=inbox5at=152a7449767889ce2.sim(= 152a7449767889ce

1/1



**BRIDLE BIT RANCH, LLC** 

COMMERCIAL BRANGUS/Angus+ CATTLE OWNERS: DeSpain, DeSpain & Pina 12655 N SANDERS ROAD PO BOX 475 MARANA, ARIZONA 85653

MEMBER MANAGERS: C.BRAD & DONNA DESPAIN Ted & Sandra DeSpain & Raul & Rhonda Pina TELEPHONE: 520-682-3914 FAX: 520-682-9478

1/27/2016

----

Ms. Kimberly Musser, Environmental Protection Specialist, Environmental Resources management Division ATTN: PXAO-1500 6150 West Thunderbird Road Phoenix Az. 85306 Ms. Musser

Our Bridle Bit Ranch is located near Sanders Road and the Santa Cruz River (SCR), near the end of where water now flows; therefore, your project will affect us significantly. Like others affected by the subject Groundwater Savings Project we have been using water directly out of the SCR since 1964. And, like other concerned citizens and agencies in the basin we recommend that the water be left in the SCR. As your draft ELS states, the effluent water being discharged provides for a rich riporian area supporting vegetation and animals. So, you might add economic benefits.

We believe it should be made clear in your report that your Project will affect the stretch of the SCR wnstream of the Tres Rios Wastewater Plant located at Ina Rd and the SCR and not or minimally affect the river upstream of Ina Road. On page 2, you mention the Santa Cruz Managed Underground Storage Facility but not the recharge project that really matters, the Lower Santa Cruz Managed Recharge Project (yet it is shown on figure 1.1)

We would like to point out that in comments to the Arizona Department of Water Resources from Pina County, dated 12/23/2015, on the Fourth Management Plan, Piena County addresses several factors regarding water in the SCR that we concur with and that should be addressed. First of all, the amount of water being discharged has decreased the last several years due to a decrease in potable demand. Second, because of improved water quality due to treatment plant improvements, the infiltration of effluent water has increased significantly. We have watched the last year as the combination of these factors has drastically affected flows in the vicinity of Sanders Road. The stretch of the river between Avra Valley Road and Sanders Road must be evaluated when you're saying that 7,000 afa of water will be removed.

Stretches of the river at the limits of flow distance, will bear the brunt of the effects of removing water from the river. In paragraph 3.3.2, your paragraph that describes 'flow distance' and associated table 3.2 suggests that without additional data, infiltration rates cannot be determined. We would like to stress that in summer months when deliveries are being made to the GSF, evaporation rates are also higher and the combination of factors will limit the distance water flows. It looks to us like the 5 mile "impact zone' in your report is merely a guess and note that the true impacts to this critical area have not been specifically addressed in your EIS.

Your report does not provide a seasonal water delivery schedule, only mentioning that no water will be delivered in November, December and January. Please provide a weter delivery schedule for the remaining nine months which will allow us to determine when we can expect dry periods.

Louandiately upstream of our Ranch, Plans County's 'Marana High Plans' recharge project roles on water taken directly from the SCR. We have partnered with and esolated Plans County on this project, removing 7,000 afe is Marky to effect this project.

Five years ago, a significant amount of water used to leave our Basin, past Trico Road, as shown on your figures 3.5 and 3.6 Projects that removed water from the River wade sense. With the two factors (flow quantity and information) dramatically effecting the flow length, it can no lenger be stated the effects still be minimal.

Please give as full consideration of our concervs. We appreciate the apportunity to connexit and if yas have and questions or we need to attend any meetings please feel free-to-contect us.

Sincerely, Bridle Bit Reach, L.L.C.

Chast to Frin C Brod DeSpain

لاحكا

c site A. E - fait

## **Bridle Bit Ranch:**

**Comment**-We believe it should be made clear in your report that your project will affect the stretch of the SCR downstream of the Tres Rios Wastewater Plant located at Ina Rd and the SCR and not or minimally affect the river upstream of Ina Road.

**Response**-It was identified in the Draft EA starting on page 15 that this project will impact the stretch of the river downstream of the Tres Rios Water Reclamation Facility. This project will not affect the river upstream of Ina Road because the only location that water is being diverted from is the Tres Rios Water Reclamation Facility (p. 8 Final EA).

**Comment-***The stretch of the river between Avra valley Road and Sanders Road must be evaluated when you're saying that 7,000 afa of water will be removed.* 

**Response**-The River starting at the Agua Nueva Water Reclamation Facility to the surface flow end point past North Sanders Road was evaluated. That includes the stretch of the river between Avra valley Road and Sanders Road. Information on that evaluation can be found on Pages 15-19 and Pages 33-39 within the Draft EA.

**Comment-***In paragraph 3.3.2, your paragraph that describes 'flow distance' and associated table 3.2 suggests that without additional data, infiltration rates cannot be determined.* 

**Response-**The Draft EA utilized estimated infiltration rates based on recent flow data as stated on Page 15.

**Comment**-Your report does not provide a seasonal water delivery schedule, only mentioning that no water will be delivered in November, December, and January. Please provide a water delivery schedule for the remaining 9 months to determine when we can expect dry periods.

**Response**-A water delivery schedule was not provided because requested deliveries are unknown at this time and will depend on the needs of the farm.

**Comment**-Five years ago, a significant amount of water used to leave our Basin, past Trico Road, as shown on your figures 3.5 and 3.6. Projects that removed water from the River made sense. With the two factors (flow and quantity of infiltration) dramatically affecting the flow length, it can no longer be stated that the effects will be minimal.

**Response**-Historically, the Santa Cruz River functioned as a natural ephemeral and perennial system that is now perennial at various reaches due to the discharge of treated effluent. For more information on the evaluated impacts of this proposed project, please see Section 3.4.2.

### Effluent Reuse at a Groundwater Savings Facility Final EA Appendix D– Comments Received



### **Coalition Members**

ACE Charter High School Center for Biological Diversity Cienega Watershed Partnership Coalition for Sonoran Desert Protection Community Food Bank of Southern Arizona Desert Watch Native Seeds/SEARCH Physicians for Social Responsibility Primavera Foundation Save the Scenic Santa Ritas Sierra Qub - Rincon Group Sky Island Alliance Tucson Audubon Society Tucson Mountains Association Watershed Management Group

### **Business Affiliates**

Borderlands Brewing Company Crow Communications Group, Inc. La Cocina Wells Fargo Advisors – Jennifer Mills Technicians for Sustainability Bureau of Reclamation Environmental Resource Management Division 6150 West Thunderbird Road, Phoenix, AZ 85306 Attention: Kimberly Musser, re: PXAO-1500

### February 2, 2016

Dear Ms. Musser,

The Community Water Coalition urges the Bureau of Reclamation to reconsider the plan to remove 7,000af of effluent from the Santa Cruz River at the Tres Rios water treatment facility. The impacts of even a temporary removal of water will cause enormous damage to the critical riparian area that has been established in the many years of flow supported by effluent discharge in the channel. Our concerns represent the perspectives of diverse interests in the Tucson Basin, including nonprofits, businesses, and individuals with expertise in water and social justice issues, and our objections to this proposal are in line with those of Pima County.

After careful review of the "Draft Environmental Assessment (EA) for the Construction of a Temporary Project to Reuse up to 7,000 Acre Feet Annually of Effluent at a Groundwater Savings Facility in Pima County", the Coalition has the following concerns:

- The Draft EA acknowledges that water volume in the river has already been impacted by the changes in water quality following upgrades at the two WTFs that discharge effluent into the Santa Cruz River. Although these are beneficial for improved recharge, flows no longer extend as far as they once did, which has already had documented negative impacts to users and riparian vegetation downstream. Examples of these impacts include:
  - a. Loss of flow to the property owned and farmed by BKW Farms on Sanders Rd in Marana, leading to increased reliance on pumped groundwater.
  - b. Dieback and distress of cottonwood and willow populations at the North Simpson Farm property managed by Tucson Audubon, which provides a preview of the potential impacts to riparian habitat along the stretches of river that will be impacted by this proposed project. Only 13 months since the cessation of perennial flow, they have recorded substantial dieback rates among the large gallery forest trees (Table 1 in attachment, Gallery Forest Conditions). Only 17% of willow trees are not yet showing signs of stress, while 83% are either dead

or have had more than 25% structural dieback. Cottonwood trees show rates of dieback and distress that are far lower, but still troubling, 34% dead or stressed. These significant impacts are occurring even in light of substantial rains experienced in the region last winter and this winter.

- 2. The 5-mile stretch highlighted as impact area in the Draft EA, where base flow would cease for most of the year encompasses the rich riparian habitat of the Santa Cruz River Oxbow which features hydroriparian species including willow, cottonwood, and mesquite, and is designated as an Important Riparian Area (IRA) on Pima County's Riparian Classification Maps. This area provides important bird habitat, wildlife connections to Tortolita and Tucson mountains, and nesting and foraging for raptors and large mammals, in addition to a social asset as a site for recreation and birding. The months of November January, when effluent would not be diverted to the Groundwater Savings Project, would not provide substantial benefit to this area because water is most needed in the hot, dry months of April June.
- 3. Loss of riparian vegetation in the Draft EA is underestimated. In addition to the estimated loss of flow along the Oxbow channel and downstream that impacts 74 acres, the Draft EA fails to consider impacts to the Marana High Plains Effluent Recharge Project, in which BoR was an original partner, and the Bridle Bit Ranch. Both areas receive water through the Oxbow channel.
  - a. Loss of water to the Marana High Plains Effluent Recharge Project would impact an additional ~10 acres that supports significant riparian species including willow, mesquite, and others. The recharge pond supports habitat for migrating wading and shore birds, in addition to recharging 600af/yr into the local aquifer.
  - b. Loss of water to Bridle Bit Ranch would impact an additional 63 acres that supports pasture for grazing cattle. This land is supported by Pima County to preserve cultural heritage as endorsed in the Sonoran Desert Conservation Plan.
- 4. Loss of these critical riparian areas would not only imperil riparian plants, wildlife, and bird species that rely on these effluent-supported stretches of the Santa Cruz River. There would also be significant impacts to community recreation assets and the local economy. Three examples of where an economic impact of loss of riparian habitat can be expected are:
  - a. Birding and wildlife viewing: In the 2013 study conducted by Tucson Audubon Society, Economic Contributions of Wildlife Viewing to the Arizona Economy: A County-Level Analysis, they found that Pima County received a benefit of \$304,368,133 at watchable wildlife sites visited in 2011. Loss of riparian habitat in the areas affected by this proposal will result in a decline of quality birding and wildlife viewing opportunities.
  - b. The Loop Bicycle and Pedestrian trail: Pima County's 2013 report, Economic, Environmental, Community, and Health Impact Study, was unable to determine a hard dollar amount for annual economic benefit of the Loop to the region. However, they cite benefits to employment, tourism, public health, property values,

and alternative transportation goals that all have a positive impact on the local economy.

c. Mitigation for habitat loss: Pima County Flood Control District estimates a loss of at least 24 acres of hydroriparian habitat along the county-owned portion of the Oxbow. Based on Regulated Riparian Habitat Offsite Mitigation Guidelines for Unincorporated Pima County and using a conservative estimate, of \$40,000/acre, the loss of habitat is estimated at \$960,000. (This is in addition to the \$120,000 value of losing 400 - 600af of storage credits at the Marana High Plains facility.)

In light of these impacts, the Community Water Coalition is strongly opposed to the Bureau's project as proposed. We would encourage the Bureau to instead work with local water experts and groups, such as our own, to find projects that utilize effluent to improve, rather than degrade, riparian habitat in the region. The Community Water Coalition would be happy to work with the Bureau on such efforts.

In addition, the Community Water Coalition is eager to work with Bureau of Reclamation and other entities to advance changes to the recharge credit policy that will allow communities like Tucson that are reaching a high threshold of groundwater recharge to receive 100% credit for instream (managed) effluent recharge projects.

Sonoran Institute, who in partnership with Pima County, tracks conditions along this stretch of the river as part of the Living River Project, also endorses the comments submitted in this letter.

Sincerely,

Jouire Migtel

Randy Serraglio Chair

Louise Misztal Secretary

Lisa Shipek Treasurer

# **Community Water Coalition:**

**Comment-**The Community Water Coalition urges the Bureau of Reclamation to reconsider the plan to remove 7,000 AFA of effluent from the Santa Cruz River at the Tres Rios water treatment facility. The impacts of even a temporary removal of water will cause enormous damage to the critical riparian area that has been established in the many years of flow supported by effluent discharge in the channel. Our concerns represent the perspectives of diverse interests in the Tucson Basin, including nonprofits, businesses, and individuals with expertise in water and social justice issues, and our objections to this proposal are in line with those of Pima County.

**Response-**We understand and evaluated the riparian habitat that would be affected. However, Reclamation has legal obligations it must meet for providing water during shortage and to pay for delivery fees as mandated by law. Reclamation is obligated to find a way to comply with Federal law. To that end, Reclamation as a described need to maximize credits, so we are proposing to reduce our effluent deliveries to the river.

# **Comment**-[Impacts include] Loss of flow to the property owned and farmed by BKW Farms on Sanders Rd in Marana, leading to increased reliance on pumped groundwater.

**Response-** It is anticipated that some water users along the river may have to resort to increased reliance on groundwater. Historically, portions of the Santa Cruz River functioned as a natural ephemeral and perennial system till agricultural surface water diversions, associated erosion, and groundwater pumping ultimately dried up the river in the Tucson region. The portion that runs through Tucson is now perennial due to the discharge of effluent. For more information on the Santa Cruz River, please see Section 3.8.

**Comment**-[Impacts include] Dieback and distress of cottonwood and willow populations at the North Simpson Farm property managed by Tucson Audubon, which provides a preview of the potential impacts to riparian habitat along the stretches of river that will be impacted by this proposed project. Only 13 months since the cessation of perennial flow, they have recorded substantial dieback rates among the large gallery forest trees (Table 1 in attachment, Gallery Forest Conditions). Only 17% of willow trees are not yet showing signs of stress, while 83% are either dead or have had more than 25% structural dieback. Cottonwood trees show rates of dieback and distress that are far lower, but still troubling, 34% dead or stressed. These significant impacts are occurring even in light of substantial rains experienced in the region last winter and this winter.

**Response-** Due to increased infiltration the surface flow end point was recorded just south of West Marana Road during June 2015. The end point was chosen after surveying the river and recording the front of the surface flow and a transition between healthy to dead riparian vegetation. For more information on the streamside riparian vegetation analysis, please see Section 3.4.2.

**Comment-**The 5-mile stretch highlighted as impact area in the Draft EA, where base flow would cease for most of the year encompasses the rich riparian habitat of the Santa Cruz River Oxbow which features hydroriparian species including willow, cottonwood, and mesquite, and is designated as an Important Riparian Area (IRA) on Pima County's Riparian Classification Maps. This area provides important bird habitat, wildlife connections to Tortolita and Tucson mountains, and nesting and foraging for raptors and large mammals, in addition to a social asset as a site for recreation and birding. The months of November-January, when effluent would not be diverted to the Groundwater Savings Project, would not provide substantial benefit to this area because water is most needed in the hot, dry months of April-June.

**Response-** Riparian vegetation is most reliant on water during the hot dry summer months. That is why a surface flow end point was chosen in the month of June to most accurately represent future conditions. For more information see Section 3.4.2.

**Comment-**Loss of riparian vegetation in the Draft EA is underestimated. In addition to the estimated loss of flow along the Oxbow channel and downstream that impacts 74 acres, the Draft EA fails to consider impacts to the Marana High Plains Effluent Recharge Project, in which BoR was an original partner, and the Bridle Bit Ranch. Both areas receive water through the Oxbow channel.

Loss of water to the Marana High Plains Effluent Recharge Project would impact an additional ~10 acres that supports significant riparian species including willow, mesquite, and others. The recharge pond supports habitat for migrating wading and shore birds, in addition to recharging 600af/yr into the local aquifer.

**Response** - Riparian habitat within the Marana High Plains Recharge Project was mapped to be approximately 3.9 acres. That changes the total area of riparian vegetation along the effluent dominated reach to 141.5 acres. The 5-mile Impact Zone changed from 74.9 acres to 78.8 acres. The Upstream Intact Zone will remain 62.7 acres. The impact zone contains 57% of riparian habitat along the effluent dominated reach which is up from the original calculation of 54%.

# Effluent Reuse at a Groundwater Savings Facility Final EA Appendix D – Comments Received

1/26/2016

DEPARTMENT OF THE INTERIOR Mail - plane actime to contact list



Nusser, Kimberly <kmusser@usbr.gov>

please add me to contact list 11 messages

Mead Mier <mmier@pagnet.org> To: kmusser@usbr.gov Fri, Jan 22, 2016 at 10:58 AM

Ms. Kimberly Musser,

Could you please add me to the list for the EA for the SWARSA Effluent at a Groundwater Savings Facility in Pima County and future notices for other projects in Pima County as well?

My primary comment so far is that I would like to request more time to review this please. I have been calling Even Halper to ask if such a project would be emerging and just found out about this release of documents. It would be helpful to have a local meeting regarding it at PAG that I could host, so I would hope for at least 30 more days to comment, if at all possible.

It is critical for water and habitat planning that this decision considers local concerns regarding use of effluent. For instance, the endangered Gila Top minnow was recently discovered to have repopulated upstream in the Santa Cruz River. For water managers and in stream habitat managers, there may be concerns about pulling water off the river during the critically hot and dry seasons when the river habitat relies on the water most as reclaimed water demands are already simultaneously high by Tucson Water. I haven't had time to review the documents thoroughly but am interested in who would do the maintenance on this new project. There also is much discussion locally that it would be ideal to have increased recharge credits for in stream flows, so we appreciate that this is a temporary project that may help multiple parties to consider collaborative agreements.

Regarding: The Bureau of Reclamation has issued a Draft Environmental Assessment (DEA) for the Construction of a Temporary Project to Reuse up to 7,000 Acre Feet Annually (AFA) of Effluent at a Groundwater Savings Facility in Pima County. (Comments due January 29, 2016). 1) ISSUANCE MEMO (.PDF Aprox.90 KB) 2) DRAFT EA (.PDF Aprox. 5.7 MB)

Thanks so much,

Mead

Meed Mier Sustainability Coordinator - Watershed Planning Lead Pinne Association of Governments 1 E. Broadway, Tucson, AZ 85705 Main: 520.792-1093- Direct: 520.495-1464 MMier@PAGregion.com Clean Water Starts With Me! - PAGregion.org

https://mail.google.com/mail/ut//?ui=28ilx=a6a753b1618/view=pi8g=isguminnow%5C&gs=isgue8aearch=guery&ih=1526a7d27dd8d94d8eimi=1526a7d27dd8d94d8eimi=1526a7d27dd8d94d8eimi=1526a7d27dd8d94d

1/27/2016

DEPARTMENT OF THE INTERIOR Mail- Edension of Public Comment Period

BISON CONINE CT

Musser, Kimberly <kmusser@usbr.gov>

### Extension of Public Comment Period 3 messages

Musser, Kimberly <kmussen@usbr.gov> To: mmien@pagnet.org Mon, Jan 25, 2016 at 7:19 AM

Wed, Jan 27, 2016 at 10:01 AM

In response to your request, we have extended the comment period to Feb. 5, 2016. It may bake a few days to update the website, but please be assured we will accept your comments.

Thank you for taking time to comment on the Temporary project.

Very respectfully,

Kimberly Musser Environmental Protection Specialist U.S. Department of the Interior, Bureau of Reclamation Phoenix Area Office 6150 West Thunderbird Road Glendale, AZ 85306-4001 623-773-6216 (office)

Mead Mier <mmier@pagnet.org> To: "Musser, Kimberly" <kmusser@usbr.gov>

Thank you!

Mead Mier Sustainability Coordinator - Watershed Planning Lead Pima Association of Governments 1 E. Broadway, Tucson, AZ 85705 Main: 520.792-1093- Direct: 520. 495-1464 MMier@PAGregion.com Clean Water Starts With Me! - PAGregion.org

From : Musser, Kimberly [mailto:kmusser@usbr.gov] Sent: Monday, January 25, 2016 7:19 AM To: mmier@pagnet.org Subject: Extension of Public Comment Period

(Quoted text hidden)

Musser, Kimberly <kmusser@usbr.gov> To: Mead Mier <mmier@pagnet.org> Wed, Jan 27, 2016 at 11:58 AM

https://m.all.google.com/mail/u0/7ui=254c=a6a763b1616xiew=pt6s.ear.oh=inbox54t=15279270a657(2906s1mi=15279270a657/2906s1mi=152290200657(2906s1mi=152290270a657/2906s1mi=152290270a657/2906s1mi=152290270a657/2906s1mi=152290270a657/2906s1mi=152290270a657/2906s1mi=152290270a657/2906s1mi=152290270a657/2906s1mi=152290270a657/2906s1mi=152290270a657/2906s1mi=152290270a657/2906s1mi=152290270a657/2906s1mi=152290270a657/2906s1mi=152290270a657/2906s1mi=152290270a657/2906s1mi=152290270a657/2906s1mi=152290270a657/2906s1mi=152290270a657/2906s1mi=152290270a657/2906s1mi=152290270a657/290570a657/2906s1mi=152290270a657/2906s1mi=152290270a657/2906s1mi=152290270a657/2906s1mi=152290270a657



February 5, 2016

Ms. Kimberly Musser, Environmental Protection Specialist U.S. Bureau of Reclamation Environmental Resource Management Division 6150 West Thunderbird Road Phoenix, AZ 85306

Attention: PXAO-1500

#### Subject: Draft Environmental Assessment for the Construction of a Temporary Project to Reuse up to 7,000 Acre Feet Annually of Effluent at a Groundwater Savings Facility in Pima County

Dear Ms. Musser:

We appreciate this opportunity to comment on the Droft Environmental Assessment (EA) for the Construction of a Temporary Project to Reuse up to 7,000 Acre Feet Annually of Effluent at a Groundwater Savings Facility in Pima County dated January 2016. We understand the U.S. Bureau of Reclamation's (BOR) desire and need to meet their obligations under the current Southern Arizona Water Rights Settlement Act (SAWRSA) and the purpose of the proposed project to secure 100% credit for recharge of effluent.

The Pima County and the Regional Flood Control District (District) has worked with U.S. Bureau of Reclamation to assist with reclamation of constructed and managed recharge over a period of more than two decades, starting with the Marana High Plains Effluent Recharge Project which was authorized and constructed under the BOR's High Plains Program, and more recently the Effluent Interconnect Pipeline Project for this project and the Lower Santa Cruz River Basin Study. We wish to continue to work with the BOR and to explore ways to optimize the riverine environment for recharge, recreation, riparian and other uses consistent with a multi-benefit approach and the Water Infrastructure Supply and Planning Study Project pursuant to Pima County Board of Supervisors' Resolution 2010-16 and to support the BOR in implementing its obligation under SAWRSA.

Pima County is providing the following comments on the draft EA.

- 1. On Page 2 of the EA, a reference is made to low infiltration rates in recent years. The draft EA should also report that with the new upgrades to the Agua Nueva Water Reclamation Facility (Agua Nueva) and Tres Rios Water Reclamation Facility (Tres Rios), the cleaner effluent infiltrates at much higher rates and that currently for most of the year effluent flow does not go past Sanders Road, which is approximately 5.5 miles upstream of the flow monitor point at Trico Road. This information is backed up by Figure 3.1 in the EA showing recorded surface flows at Trico Road.
- 2. The draft EA indicates the project will divert a maximum of 7,000 acre-feet per year; however, the Intergovernmental Agreement signed by Metro Water and the Cortaro-Marana Irrigation District, the project participants, indicates a target of 2,200 acre-feet per year. It is unclear what the actual volume that is being proposed by the project and what impacts there may be since there is a significant difference in volumes and potential impacts.

Suzanne Shielda, P.E., Director 201 N. Stone Ave, 9th Floor, Tucson, Arizona 85701-1207 • Phone: 520-724-4600 • Fax: 520-724-4621 Ms. Kimberly Musser, Environmental Protection Specialist, U.S. Bureau of Redamation Draft Environmental Assessment for the Construction of a Temporary Project to Reuse up to 7,000 Acre Fest Annually of Effluent at a Groundwater Savings Facility in Pima County February 5, 2016 Page 2

- 3. The draft EA incorrectly states on Page 9 that no wetlands are anticipated to be affected by implementing the proposed action. The National Wetlands Inventory coverage for Arizona shows substantial acreage of wetlands along the Lower Santa Cruz River, and the draft EA identified five miles of effluent flow that may be lost. The U.S. Army Corps of Engineers has designated the Santa Cruz River as a Traditionally Navigable Water under the regulatory authority of Section 404 of the Clean Water Act for protection of Waters of the United States.
- 4. The five-mile impact area where base flow would cease most of the year (Figure 3.2 of the draft EA) would impact at the lush riparlan habitat along the Santa Cruz River Oxbow as well as the Marana High Plains Effluent Recharge Project, which received effluent inflow from the oxbow. The recharge project not only recharges 600 acre-feet per year of effluent, the project also provides riparian habitat for wading and shore birds in the pond and has significant riparian trees consisting of willow, mesquite and other obligate riparian species.
- 5. The draft EA says that the action will not affect floodplains. While there are no direct impacts, reductions in effluent flows will indirectly affect floodplain functions by reducing the quantity and types of riparian vegetation, which provide resistance to flows and induce sediment deposition. Reductions in riparian vegetation can indirectly increase erosion risks.
- The riparian impacts are substantial. No mitigation is discussed or proposed for the loss of aquatic or riparian habitat, or the potential loss of constructed recharge credits at the Marana High Plains project.
  - a. There isn't any information provided about the seasonality of the proposed effluent use. If it were possible to seasonally reduce effluent sent down the pipeline, adverse effects to riparian vegetation and recharge at Marana High Plains could be reduced. The draft EA should discuss both diurnal and seasonal impacts to determine if some level of intermittent effluent flows in the river could reach the Ox Bow riparian area and Marana High Plains project area during irrigation season even if not in the daylight hours.
  - b. A 2016 report by Harris Environmental Group for The Living River shows a decrease in woody tree density, especially Goodding willow and shrub tamarisk occurring in the reaches where effluent flows have been reduced.
  - c. Even if the loss is temporary, the canopy and density of riparian woodlands would take decades to rebuild. Reductions in effluent availability can impair successful recruitment of willow which depends on soil moisture levels not fluctuating greatly with seasons.
  - d. Impacts to wetlands (not analyzed in this draft EA) and the loss of riparian vegetation may cause significant impacts to migratory birds, but no conclusions have been drawn in the draft EA. The BOR has previously sponsored avian studies of the effluent-dependent Santa Cruz River prior to the upgrades, and there is a large body of information about the avian use of the river from other sources.

Ms. Kimberly Musser, Environmental Protection Specialist, U.S. Bureau of Reclamation Draft Environmental Assessment for the Construction of a Temporary Project to Reuse up to 7,000 Acre Feet Annually of Effluent at a Groundwater Savings Facility in Pima County February 5, 2016 Page 3

- 7. The draft EA does not address effects to human enjoyment of the riverine environment resulting from loss of flow. A new U.S. Environmental Protection Agency (EPA) study, published in the journal Landscape and Urban Planning (2015, Volume 133, pages 37-52), shows that the water and trees in the Santa Cruz River are important from the perspective of the general public. The study entitled, "Priority River Metrics for Residents of an Urbanized Arid Watershed" is written by EPA researchers Matthew Weber and Paul Ringold.
- 8. The BOR's action alternative sets a precedent in that its use of the pipeline establishes a requirement for Arizona Department of Transportation (ADOT) to re-build or re-locate the pipeline. Under the No Action alternative, the pipeline would be removed during the Ina Road project by ADOT, and thus would be unavailable for long-term diversion of effluent to agricultural uses. If, under the Action alternative, and as a consequence of this use, the pipeline must be reconstructed by ADOT, then the long-term diversion of effluent should be evaluated.
- 9. On pages 15 and 16, the draft EA describes the proposed Tucson Water and Pima County recharge project that would divert 6,000 acre-feet per year of effluent. This project, the Southeast Houghton Area Recharge Project, will be permitted for up to 4,000 acre-feet per year. The diversion would be from the Agua Nueva. The impacts are not comparable to the BOR's proposed project because the effluent flow from Agua Nueva is considerably less than at Tres Rios and effluent flow currently terminates approximately one mile downstream from Agua Nueva.
- 10. The No Action alternative is not completely correct as the proposed project can still proceed with Metro Water District's effluent.

Again, thank you for the opportunity to comment on the draft EA and proposed project. Please contact me at (520) 724-4681 if you have any questions.

Sincerely. 50

Suzanne Shields, P.E. Director and Chief Engineer

SS/tj

c: John Bernal, Deputy County Administrator – Public Works Jackson Jenkins, Director – Regional Wastewater Reclamation Department Kathy Chavez, Water Policy Manager – Regional Wastewater Reclamation Department Julia Fonseca, Environmental Planning Manager – Regional Wastewater Reclamation Department Bill Zimmerman, Deputy Director – Regional Flood Control District Eric Shepp, P.E., Deputy Director – Regional Flood Control District Joseph Olsen, P.E. General Manager – Metro Water District David Bateman, General Manager – Cortaro-Marana Irrigation District

## **Pima County Flood Control:**

**Comment** - On Page 2 of the EA, a reference is made to low infiltration rates in recent years. The draft EA should also report that with the new upgrades to the Agua Nueva Water Reclamation Facility (Agua Nueva) and Tres Rios Water Reclamation Facility (Tres Rios), the cleaner effluent infiltrates at much higher rates and that currently for most of the year effluent flow does not go past Sanders Road, which is approximately 5.5 miles upstream of the flow monitor point at Trico Road. This information is backed up by Figure 3.1 in the EA showing recorded surface flows at Trico Road.

**Response** - The Draft EA goes into detail reviewing the high infiltration rates on Pages 15-17, 33-34, and 36-38.

**Comment** - The draft EA incorrectly states on Page 9 that no wetlands are anticipated to be affected by implementing the proposed action. The National Wetlands Inventory coverage for Arizona shows substantial acreage of wetlands along the Lower Santa Cruz River, and the draft EA identified five miles of effluent flow that may be lost. The U.S. Army Corps of Engineers has designated the Santa Cruz River as a Traditionally Navigable Water under the regulatory authority of Section 404 of the Clean Water Act for protection of Waters of the United States.

Impacts to wetlands (not analyzed in this draft EA) and the loss of riparian vegetation may cause significant impacts to migratory birds, but no conclusions have been drawn in the draft EA. The BOR has previously sponsored avian studies of the effluent-dependent Santa Cruz River prior to the upgrades, and there is a large body of information about the avian use of the river from other sources.

**Response** - Wetlands are not specifically identified within the Draft EA because wetlands can not only be difficult to define but can also be categorized as a different biological community. What is identified on the Santa Cruz River by the National Wetlands Inventory is Freshwater Forested/Shrub Wetlands which in Arizona is also known as a Riparian Community that historically has been primarily composed of cottonwoods and willows. Today saltcedar is also a part of that mix. That riparian community was evaluated in the Draft EA starting in Section 3.3.2.

**Comment** - The riparian impacts are substantial. No mitigation is discussed or proposed for the loss of aquatic or riparian habitat, or the potential loss of constructed recharge credits at the Marana High Plains project.

**Response** - No mitigation is discussed because there is no effective way to directly mitigate the impacts of the proposed project, the project is temporary. Modifying the effluent delivery schedule will not send enough water downstream during the growing season to benefit the riparian habitat. Further, there is no critical or proposed critical habitat for endangered species in the proposed project area.

**Comment -** Loss of these critical riparian areas would not only imperil riparian plants, wildlife, and bird species that rely on these effluent-supported stretches of the Santa Cruz River. There would also be significant impacts to community recreation assets and the local economy. Three examples of where an economic impact of loss of riparian habitat can be expected are:

Birding and wildlife viewing: In the 2013 study conducted by Tucson Audubon Society, Economic Contributions of Wildlife Viewing to the Arizona Economy: A County-Level Analysis, they found that Pima County received a benefit of \$304,368,133 at watchable wildlife sites visited in 2011. Loss of riparian habitat in the areas affected by this proposal will result in a decline of quality birding and wildlife viewing opportunities.

**Response** – Wildlife watching could be adversely impacted and has been included in Section 3.7.2. However, Reclamation's project is also temporary and the 7,000 AFA is the maximum the pipeline will transmit. There is no critical or proposed critical habitat for endangered species within or directly adjacent to the project area.

**Comment** - The Loop Bicycle and Pedestrian trail: Pima County's 2013 report, Economic, Environmental, Community, and Health Impact Study, was unable to determine a hard dollar amount for annual economic benefit of the Loop to the region. However, they cite benefits to employment, tourism, public health, property values.

**Response** - There are many sections along the Pima trails already constructed and under construction. However, it must be reiterated again that the reason for the diversion is to obtain 100% Long Term Storage Credits to obtain money for water deliveries and Long Term Storage Credits in order to deliver water if there is a shortage on the Colorado River.

# Contract No: CTN-WW-17-064 Amendment No:

This number must appear on all correspondence and documents pertaining to this contract

## INTERGOVERNMENTAL AGREEMENT REGARDING FUNDING, PLANNING, CONSTRUCTION AND OPERATION OF THE EFFLUENT INTERCONNECT PIPELINE PROJECT

This Intergovernmental Agreement ("IGA") dated this \_\_\_\_\_ day of \_\_\_\_\_, 2016, is entered into by and between the CORTARO-MARANA IRRIGATION DISTRICT a political subdivision of the State of Arizona ("CMID"), METROPOLITAN DOMESTIC WATER IMPROVEMENT DISTRICT, a municipal subdivision of the State of Arizona ("MDWID"), PIMA COUNTY, a body politic and corporate, a political subdivision of the State of Arizona ("Pima County") (collectively the "Local Parties") and the BUREAU OF RECLAMATION ("Reclamation") (collectively the "Participants").

### SECTION I. RECITALS.

The following recitals represent the general principles to which the parties have agreed.

- 1.1 The Local Parties are empowered by A.R.S. Title 11, Chapter 7, Article 3 to enter into this IGA.
- 1.2 Pima County owns and operates the Tres Rios Wastewater Reclamation Facility which treats wastewater to produce Effluent.
- 1.3 Multiple entities, including Reclamation and MDWID, have a right under separate agreements to the use of a portion of the Effluent produced by the Tres Rios Wastewater Facility.
- 1.4 CMID has obtained a renewed Facility Permit issued by ADWR for a CMID Groundwater Savings Facility ("Facility"), permit number 72-538100.0007 with an expiration date of March 25, 2019. CMID anticipates renewing this permit.
- 1.5 Reclamation and MDWID have secured Water Storage Permits from ADWR that allow them to accrue Long-term Storage Credits ("LTSCs") by delivering Effluent to the Facility for CMID to use instead of Pumped Water (as defined below).
- 1.6 MDWID has entered into a Storage Agreement with CMID which allows MDWID to deliver Effluent to the Facility for use by CMID and Reclamation is in the process of negotiating a Storage Agreement with CMID to allow Reclamation to deliver Effluent to the Facility for use by CMID.
- 1.7 CMID's use of Effluent instead of Pumped Water, in accordance with the terms of the Facility Permit and the MDWID and Reclamation Water Storage Permits, will result in the accrual of LTSCs by MDWID and Reclamation.
- 1.8 The Participants can benefit from jointly planning, funding, designing, permitting, constructing and operating a temporary effluent interconnection pipeline from the Tres Rios Wastewater Reclamation Facility to the CMID termination manhole at the end of the existing CMID effluent line and an ADWR-compliant measuring

device, all as more fully set forth on Exhibit B (the "Project"), because the Project will enable the delivery of Effluent to the Facility and the use of the Effluent by CMID in lieu of Pumped Water to support the development of LTSCs.

- 1.9 The Local Parties wish to facilitate, and Reclamation wishes to effectuate, the federal obligations to the Tohono O'odham Nation under the provisions of the 1982 Southern Arizona Water Rights Settlement Act ("SAWRSA"), as amended by Title III of the 2004 Arizona Water Settlements Act.
- 1.10 The development of LTSCs by Reclamation through use of Project capacity to deliver Effluent to CMID will help meet the Federal obligations under SAWRSA.

NOW THEREFORE, in consideration of the mutual promises and covenants contained herein, the parties covenant and agree as follows:

## SECTION II. DEFINITIONS.

The following terms have the meanings set forth below when capitalized in this IGA:

- 2.1 "ADWR" means the Arizona Department of Water Resources.
- 2.2 "Authorized Representative" means the person designated in writing to act on behalf of a Participant in the implementation of this IGA.
- 2.3 "Capital Expenditures" means monetary or in-kind contributions for the design, permitting, construction, replacement or repair, to the capital infrastructure constituting the Project, but excluding normal operation and maintenance and repairs from normal wear and tear.
- 2.4 "CMID" means the Cortaro-Marana Irrigation District, a political subdivision of the State of Arizona.
- 2.5 "CWUA" means the Cortaro Water Users' Association, an Arizona non-profit corporation that acts as CMID's operating agent.
- 2.6 "Easement" means temporary use of Pima County property for construction, operation and maintenance of the Project.
- 2.7 "Effluent" means wastewater that has received a minimum of secondary wastewater treatment.
- 2.8 "Facility" means the CMID Groundwater Savings Facility identified by the Facility Permit.
- 2.9 "Facility Permit" means the permit issued by ADWR for the Facility under facility permit number 72-538100.0007 with an expiration date of March 25, 2019, as amended or extended by ADWR.

- 2.10 "Facility Plan of Operation" means the Facility Plan of Operation referenced in the Facility Permit, as amended from time to time by CMID and accepted by ADWR.
- 2.11 "IGA" means this Intergovernmental Agreement.
- 2.12 "Long-Term Storage Credit" or "LTSC" means a storage credit issued by ADWR for Effluent stored in the Facility.
- 2.13 "MDWID" means the Metropolitan Domestic Water Improvement District, a municipal subdivision of the State of Arizona.
- 2.14 "Participant" means any of the named parties that execute this IGA and any entity added as a party pursuant to a subsequent amendment to this IGA.
- 2.15 "Pima County" means Pima County, a body politic and corporate, a political subdivision of the State of Arizona
- 2.16 "Project" means the temporary effluent interconnection pipeline, any extension, improvement or addition of electric lines, an electric pump and the ADWRcompliant measuring device described in Recital 1.8 above and as more fully set forth in Exhibit B attached hereto and incorporated herein by this reference.
- 2.17 "Project User" means a Storer that has or obtains a right to the use of Project capacity in accordance with the terms of this IGA. The initial Project Users are Reclamation and MDWID.
- 2.18 "Pumped Water" means water withdrawn from any of the wells listed in the Facility Plan of Operation and designated by the ADWR as pumping groundwater for the purpose of Title 45 of A.R.S. Chapter 3.1.
- 2.19 "Reclamation" means the United States Bureau of Reclamation.
- 2.20 "Storage Agreement" means an agreement between the Storer and CMID.
- 2.21 "Storer" means a person holding a Water Storage Permit to store Effluent in the Facility.
- 2.22 "Tres Rios Wastewater Reclamation Facility" means the wastewater treatment facility (formerly known as the Ina Road Wastewater Treatment Facility) owned and operated by Pima County.
- 2.23 "Voting Rights" means the right to cast one vote on those matters specified in this IGA.
- 2.24 "Voting Participants" means those Participants with Voting Rights. The initial Voting Participants are Reclamation, CMID, and MDWID. Pima County may become a Voting Participant pursuant to Section 7.2 below. Other Participants,

when added through an amendment to this IGA, may become Voting Participants pursuant to Section 8.1, below.

2.25 "Water Storage Permits" means a permit from ADWR to store Effluent in the Facility.

## SECTION III. PURPOSE.

3.1 The purpose of this IGA is to set forth the terms and conditions for funding, developing, constructing and operating the Project. This IGA does not address, and shall not be construed to affect, the recovery of any LTSCs developed from Effluent delivered through the Project.

## SECTION IV. PROJECT DESIGN, CONSTRUCTION, OPERATION, AND CESSATION.

- 4.1 Reclamation, in consultation with the other Participants, agrees to design the Project. The target capacity for the Project is 1,920 acre-feet per year to 2,200 acre-feet per year. The final design of the Project shall be subject to the unanimous approval of the Participants. MDWID, in consultation with the other Participants, agrees to cause the Project to be constructed. MDWID shall own the Project.
- 4.2 CMID, acting through its operating agent CWUA, agrees to operate, maintain, and repair ("OM&R") the Project in accordance with agreements entered into between CMID and CWUA. CMID shall have full right of access to the Project to carry out its rights and obligations under this IGA.

4.2.1 CMID shall measure, record, and report all Effluent delivered through the Project to the CMID effluent line, in accordance with the Storage Agreements. The point of measurement shall be at the ADWR-compliant measuring device to be installed at the Tres Rios Wastewater Reclamation Facility as part of the Project.

4.2.2 Unless Project Users agree otherwise and provide written notice to CMID, CMID shall record the share of Effluent delivered through the Project to CMID on behalf of each Project User in accordance with each Project User's share of Project capacity. For example, if in a given period CMID delivers 100 acre-feet of Effluent through the Project and if Reclamation and MDWID, as Project Users, each have a fifty percent (50%) right of use of Project capacity, CMID shall record fifty (50) acre-feet of Effluent as being delivered on behalf of Reclamation and fifty (50) acre-feet of Effluent as being delivered on behalf of MDWID.

4.2.3 All Project Users shall provide CMID with such data as CMID requires for preparation of ADWR-required reports relating to the delivery of Effluent through the Project to CMID.

4.2.4 All Participants shall have access to data submitted by all other Participants for preparation of ADWR-required reports relating to the delivery of Effluent

through the Project to CMID, except for any information returned by CMID as unnecessary or mistakenly provided.

4.2.5 CMID may contract with other qualified parties to meet the operational requirements of the Project.

- 4.3 MDWID agrees, upon termination of this IGA or upon cessation of use of the Project, whichever first occurs, to cause Pima County's property to be restored to its pre-Project condition, including removal of all materials and equipment.
- 4.4 All persons performing work on the Project shall hold appropriate licenses, secure all necessary consents, permits, bonds and appropriate insurance to ensure the work complies with all applicable laws and the Participants are protected against any and all claims arising from the construction and operation of the Project.
- 4.5 No Participant shall have a duty or take any action requiring the expenditure of funds on the Project unless the Voting Participants have authorized the expenditure, or funds are otherwise available and may be legally obligated for such purpose, subject to CMID's rights under Section 8.2.4, below

SECTION V. FUNDING OF CAPITAL EXPENDITURES AND OM&R COSTS.

5.1 MDWID and Reclamation shall each pay fifty percent (50%) of the Capital Expenditures up to a cap of One Hundred Thousand Dollars (\$100,000.00) each, for a combined total expenditure of up to Two Hundred Thousand Dollars (\$200,000.00) for the Project. Reclamation and MDWID may mutually agree to exceed this cap, in which event Reclamation and MDWID shall each pay fifty percent (50%) of the exceedance.

5.1.1 MDWID shall, in its capacity as construction manager, invoice Reclamation on a quarterly basis, beginning in the month following the first quarter of construction activity.

- 5.2 CMID shall pay the routine OM&R costs of the Project, including the cost of power to operate the Project following completion thereof.
- 5.3 The Project Users shall pay costs relating to unusual wear, tear and repairs and all replacements in proportion to each Project User's right to use Project capacity, unless otherwise agreed in writing between or among the Project Users.
- 5.4 The Project Users, including any Project User that has withdrawn as a Voting Participant from this IGA in accordance with Section 7.4 below, shall share in the costs of removal and restoration incurred by MDWID under Section 4.3 above. The amount each shall pay shall be established by procedures adopted by the Authorized Representatives, which, after a Voting Participant has withdrawn, may not be changed in a manner which negatively impacts the withdrawing entity.

SECTION VI. PIMA COUNTY EASEMENT.

6.1 Pima County has recorded a temporary easement attached hereto as Exhibit A, which authorizes use of Pima County land by MDWID and CMID for the construction and operation of the Project.

## SECTION VII. USE OF PROJECT CAPACITY AND WITHDRAWAL FROM PROJECT.

7.1 Reclamation and MDWID shall be the initial Project Users and shall initially each have a right to use fifty percent (50%) of Project capacity, subject to Pima County becoming a Project User under Section 7.2 below and subject to other entities becoming Project Users by obtaining a percentage of Project capacity as agreed to by the Authorized Representatives under Section 8.1 below.

7.2 In the event Pima County becomes a Storer, Pima County may, in its sole discretion, pay up to one-third (1/3) the prior Capital Expenditures of the Project. Pima County shall thereafter be a Voting Participant and a Project User and have a right to use a percentage of Project capacity equivalent to the percentage of prior Capital Expenditures paid by Pima County. Reclamation and MDWID capacity use rights shall be reduced accordingly in equal amounts. For example, if Pima County becomes a Storer and pays for twenty percent (20%) of prior Capital Expenditures, Pima County shall become a Voting Participant and Project User and shall have a right to use twenty percent (20%) of Project capacity. MDWID and Reclamation thereafter shall each have a right to use forty percent (40%) of Project capacity.

7.3 Project Users may at any time through mutual written agreement alter their respective percentages of Project capacity use rights subject to such terms and conditions as may then be agreed upon in writing. Project Users shall promptly provide copies of any such written agreements to all other Participants.

7.4 A Voting Participant may permanently withdraw from the Project by paying its proportionate share of all costs authorized under the IGA prior to its provision of written notice of its withdrawal. Withdrawal shall not excuse the Voting Participant from paying its proportionate share of MDWID costs incurred under Section 4.3 above as determined in accordance with procedures to be established by the Authorized Representatives.

7.5 Any Project User not using their allocated share of the Project's capacity shall make their unused capacity available to third parties upon terms and conditions established by the Authorized Representatives of the Voting Participants, subject to the third party becoming a Storer.

7.6 No Participant shall be required to store Effluent in the Facility, except as may be agreed under a separate Storage Agreement.

## SECTION VIII. AUTHORIZED REPRESENTATIVES.

8.1 The Authorized Representatives of the Voting Participants, consistent with this IGA, may: (1) establish procedures under which additional Storers may become Voting Participants and Project Users; (2) establish procedures under which a

Storer provides notice of the quantity of allocated capacity which might be made available in a particular calendar year for use by third parties; (3) establish the procedure consistent with Section 7.4 above, by which the Participants may exercise their right to withdraw from active participation in the Project prior to termination of this IGA; (4) amend or supplement the provisions of this IGA relating to Project OM&R; (5) allocate extraordinary costs following construction of the Project; (6) allocate the Project's unused capacity relinquished on either a temporary or permanent basis by a Project User, and (7) establish procedures to implement this IGA and coordinate and ensure operation of the Project.

- 8.2 The procedure that the Authorized Representatives shall follow to make decisions is set forth as follows:
  - 8.2.1 Annual Meeting: There will be at least one annual meeting of the Authorized Representatives of Participants to review the previous calendar year's operation of the Project, exchange data and plan for the upcoming 12 month period, including providing notice of the amount of Effluent each Participant intends to store at the Facility the next calendar year and a projection of the amount of Effluent that each Participant anticipates to store at the Facility for the next two calendar years. The purpose of annual meetings is to both facilitate reporting compliance and to assist in the mutual planning by the Participants. Timely provision of information to CMID under this Section VIII is a material term of this IGA
  - 8.2.2 Scheduling Meetings: CMID shall, upon its own initiative, or at the request of an Authorized Representative, schedule meetings of Authorized Representatives as necessary to meet CMID's needs for data required to operate the Facility, to resolve Project-related issues among the Participants, to expeditiously resolve any discrepancies within the draft annual storage report, or to enable timely filing of the final annual storage report with ADWR. CMID may schedule an item for inclusion on the agenda of a meeting. An Authorized Representative may request that CMID include additional matters on the agenda and such matters shall be included by CMID
  - 8.2.3 Chair: CMID shall preside over all duly called meetings. In the event of the absence of CMID, the Voting Participants in attendance at the meeting may select a chair from the Voting Participants. CMID or selected chair shall be responsible for securing the preparation of the meeting minutes.
  - 8.2.4 Voting Rights/Decisions: Each Voting Participant shall have one vote. All decisions related to the Project and not otherwise included in the terms of this IGA must be authorized by unanimous vote of the Authorized Representatives of all Participants with Voting Rights at the time of the vote. No vote may be taken unless each Voting Participant has an Authorized Representative present at the meeting. In the case of a failure to secure a unanimous vote supporting an action, there shall be no alterations to the status quo. Notwithstanding the foregoing, CMID, after

notice to the Participants, shall have the authority to suspend operation of the Facility when it reasonably determines such an action is essential to maintaining compliance with the Facility Permit, State or Federal law, with any order of a court or agency or to maintain the operational integrity Upon the request of any Participant, CMID shall further of CMID. confer with the Participants within one (1) business day of receiving the request and provide additional information as to the action and the need therefore. CMID will make a good faith effort to adjust its action to address concerns expressed by the Participants. In the event any Participant whose deliveries are impacted by CMID's action objects thereto and specifies what alternative action by CMID would be acceptable, CMID shall have the burden of demonstrating its actions(s) were/are reasonable under the circumstances in the event any Participant pursues remedies under Section 9.18 below.

### SECTION IX. MISCELLANEOUS PROVISIONS

- 9.1 Force Majeure: In the event any Participant is rendered unable, wholly or in part, by force majeure reasons to carry out its obligations under this IGA, the obligations of the other Participants so far as they are affected by such force majeure shall be suspended during the continuance of any inability so caused, but for no longer period; and such cause shall be so far as possible remedied with the best efforts of the disabled Participant and with all reasonable dispatch. The term "force majeure" as employed in this IGA shall mean acts of God, strikes, lockouts or other industrial or labor disturbances, acts of the public enemy, wars, blockades, insurrections, riots, epidemics, land slides, lightning, earthquakes, fires, storms, floods, washouts, droughts, unavoidable interruptions in electric power to drive pumps, interruptions by government not due to the fault of Participants including injunctions, civil disturbances, explosions, well collapses, breakage or accident to machinery or transmission facilities, or action or nonaction by governmental bodies in approving or failing to act upon applications for approvals or permits which are not due to the negligence or willful action of the Participants. Nothing herein contained shall be construed as requiring any Participant to settle a strike or labor dispute against its will. Nothing herein shall prohibit any Participant at its own expense from using whatever self-help remedies may be available to it.
- 9.2 <u>Precedential Effect</u>: This IGA, the Facility Permit, any Storage Permits, and Recovery Permits or any actions taken or any determinations made by the Participants or ADWR in furtherance thereof regarding the validity, invalidity, nature, legal character, extent or relative priority of a water right or source of water is not binding on the Participants for any other purpose, and shall not create a presumption of the validity, invalidity, nature, legal character, extent or relative priority of a water right or water source in any other administrative proceeding or any judicial proceeding, other than in an action to enforce this IGA. This IGA, the Facility Permit, any Storage Permits, the Recovery Permits, or any actions taken in furtherance thereof shall in no way preclude any Participant from applying for or challenging any future facility permits, or any storage or recovery permits

associated with any future facility permit issued pursuant to A.R.S. §  $45-801.01 \ et$  seq, or waive any legal objection or theory that may be raised in support of or against such application.

- 9.3 Calculation of LTSCs: The calculation of LTSCs at the Facility shall be in accordance with Arizona state law and in accordance with the Storage Agreements entered into between each Project User and CMID.
- 9.4 <u>Compliance with Laws</u>: To the extent applicable to each Participant, the Participants shall comply with federal, state and local laws, rules regulations, standards and executive orders, without limitation to those designated within this IGA.
  - 9.4.1 *Anti-Discrimination:* The provisions of A.R.S. § 41-1463 and Executive Order 75-5, as amended by Executive Order 99-4, issued by the Governor of the State of Arizona are incorporated by this reference as a part of this IGA as if set forth in full herein.
  - 9.4.2 Americans with Disabilities Act: This IGA is subject to all applicable provisions of the Americans with Disabilities Act (Public Law 101-336, 42 U.S.C. §§12101-12213) and all applicable federal regulations under the Act, including 28 CFR Parts 35 and 36, the pertinent provisions of which are incorporated into and made part of this IGA as if set forth in full herein.
  - 9.4.3 *Conflict of Interest:* This IGA is subject to termination for conflict of interest pursuant to A.R.S. §38.511, the pertinent provisions of which are incorporated into and made part of this IGA as if set forth in full herein.
  - 9.4.4. Open Meeting Law: The Participants shall comply with the Arizona Open Meetings Law, A.R.S. §38-431, et seq., to the extent applicable to meetings of the Participants.
- 9.5 Default: In the event of default by any Participant for failure to perform pursuant to the terms of this IGA, the non-defaulting Participants shall notify the defaulting Participant of the default. Said notice(s) shall be in writing and shall state the facts constituting default, including the date and time (if possible) such default is deemed to have occurred, and shall further set forth what action is necessary in the non-defaulting Participants' opinion to cure the default. If the non-defaulting Participants deem no cure possible, the notice(s) shall so state. The defaulting Participant shall have a reasonable time from notice to cure the default. In the event the default is not cured within such time, the Participants shall meet at least once to attempt to resolve said differences. It is agreed that at the time when the Participants are attempting to resolve their differences with respect to an alleged default, the Participants shall continue to fulfill their obligations pursuant to the balance of the provisions of this IGA and such continuance shall not in any way waive the default. If, at the end of sixty (60) days from the date of notice of default, the Participants are unable to resolve their differences, then the

Participants shall have all rights and remedies available to them under law including specific performance.

- 9.6 <u>Attorney's Fees</u>: In the event of any litigation between the Participants to enforce any provision of this IGA or any right of either Participant hereto, the unsuccessful Participant to such litigation agrees to pay to the successful Participant all reasonable costs and expenses, including reasonable attorney's fees, incurred therein by the successful Participant, all of which shall be included in and as part of the judgment rendered in such litigation. The United States shall be exempt from the requirement to pay attorney's fees in the absence of express federal statutory authorization to pay such attorney's fees.
- 9.7 <u>Assignment of IGA</u>: No Participant shall have the right to assign this IGA or any interest herein except to their respective successors. This Section shall not limit the Participant's rights to assign, transfer, or sell LTSCs developed through use of the Project.
- 9.8 <u>Notices</u>: All notices shall be in writing and together with other mailings pertaining to this IGA shall be made to the following persons at the addresses listed below which may be changed at any time by providing written notice to each Participant:

Pima County:

The County Administrator of the Pima County County Administrator's Office Pima County Governmental Center 130 W. Congress St., 10<sup>th</sup> Fl. Tucson, AZ 85701

With a copy to: Director Pima County RWRD 201 N. Stone, 8th Floor Tucson AZ 85701

### MDWID:

General Manager Metro Water District PO Box 36870 Tucson, AZ 85740

With a copy to: Lewis, Roca Rothberger Christie L.L.P. One S. Church Ave, Suite 700 Tucson, AZ 85701-1611

### CMID

General Manager Cortaro-Marana Irrigation District 12253 W. Grier Road Marana, AZ 85653

With a copy to: Michael A. Curtis, P.L.L.C. 148 N Country Club Drive Phoenix, AZ 85014

CWUA: Chairman of the Board Cortaro Water User's Association 12253 W. Grier Road Marana, AZ 85653

With a copy to: Michael A. Curtis, P.L.L.C. 148 N Country Club Drive Phoenix, AZ 85014

Reclamation: Phoenix Area Office Manager Bureau of Reclamation 6150 W. Thunderbird Road Glendale, AZ 85306-4001

- 9.9 <u>Waiver</u>: Waiver by any Participant of any breach of any term, covenant or condition herein contained shall not be deemed a waiver of any other term, covenant or condition, or any subsequent breach of the same or any other term, covenant, or condition herein contained.
- 9.10 <u>Amendment</u>: This IGA shall not be amended except by written instrument mutually agreed upon and executed by the Participants.
- 9.11 <u>Entire Agreement</u>: This IGA, its Exhibits and its recitals which are included herein, constitute the entire agreement between the Participants, and includes all prior oral and written agreements of the Participants. All warranties and guarantees and representations shall survive during the life of this IGA.
- 9.12 <u>Construction and Interpretation</u>: All provisions of this IGA shall be construed to be consistent with the intention of the Participants expressed in the recitals hereof.
- 9.13 <u>Time of the Essence</u>: Time is of the essence in the exercise of all rights and the discharge of all responsibilities and obligations by each of the Participants hereto.
- 9.14 <u>Authority</u>: Each of the undersigned Local Parties represents it has properly and legally authorized and executed this IGA.
- 9.15 <u>Legal Jurisdiction</u>: Nothing in this IGA shall be considered as either limiting or extending the legal jurisdiction of any Participant.
- 9.16 <u>Severability</u>: In the event that any provision of this IGA or the application thereof is held invalid, such invalidity shall have no effect on other provisions and their application which can be given effect without the invalid provision, or application, and to this extent the provisions of this IGA are severable.
- 9.17 <u>Contingent upon Appropriation or Allotment of Funds</u>: The expenditure or advance of any money or the Performance of any obligation by the United States or any other Participant, in any of their respective capacities, under this IGA shall be contingent upon appropriation of funds therefor. In the event funds are not appropriated, no liability shall accrue to the United States or any other Participant, in any of their respective capacities. No Participant shall be obligated to expend funds for dues, operational costs, Capital Expenditures, or any other costs or expenses, except as expressly detailed in the Facility Plan of Operation, unless such expenditure is expressly authorized by each Participant which must appropriate the required funds.
- 9.18 <u>Non-Binding Alternative Dispute Resolution</u>: The following non-binding alternative dispute resolution process shall be followed for any dispute between the Participants arising under this IGA:
  - 9.18.1 The disputant Participants shall meet and confer about any controversy or claim arising out of or related to this IGA, or the breach thereof, in an attempt to resolve the matter. If the matter cannot be resolved between the

respective Participants, each shall appoint one arbitrator to a three-party panel of arbitrators who will decide the dispute. The appointment of the two arbitrators will occur within thirty (30) days of the meeting referred to above.

- 9.18.2 Arbitrators appointed to the arbitration panel should be skilled and experienced in the field or fields that pertain to the dispute. The two selected arbitrators shall meet within 30 days of the later of the two arbitrator's appointment, and at their first meeting they shall appoint a third neutral arbitrator to complete the arbitration panel. The third arbitrator shall act as a chairperson of the arbitration panel and shall direct the arbitration proceedings.
- 9.18.3 The arbitration process shall be limited to the matter submitted by the respective Participants. The arbitration panel shall not rewrite, amend, or modify this IGA or any other agreement or contract between the Participants.
- 9.18.4 There shall be no discovery beyond the information and documents made available during the informal meet and confer process provided for in this section and the exchange of information or documentation provided for in this IGA.
- 9.18.5 No formal evidentiary hearing shall be provided unless one is requested by either Participant in writing, at the same meeting that the neutral arbitrator is appointed. Assuming that no hearing has been requested, the arbitration panel will meet as deemed necessary by the panel and shall, in a manner it deems appropriate, receive evidence, receive argument or written briefs from the respective Participants, and otherwise gather whatever information is deemed helpful by the panel. The arbitration process to be followed shall be informal in nature, and the respective Participants shall not be entitled to trial-type proceedings under, for example, formal rules of evidence.
- 9.18.6 In the event that either Participant requests a hearing, the arbitration panel shall meet to receive evidence, receive argument and written briefs from the respective Participants as follows:
  - 9.18.6.1 The arbitration panel shall, within five (5) days of the appointment of the neutral arbitrator, schedule a date for a hearing that shall be held within sixty (60) days of the appointment of the neutral arbitrator.
  - 9.18.6.2 Within ten (10) days of the appointment of the neutral arbitrator, the Participants shall each submit a brief of no longer than fifteen (15) pages setting forth its case. The brief shall include discussion of all issues relevant to the party's case. Each party shall, as an attachment to its brief, include declarations of not

more than two experts and any relevant factual witness. Declarations of expert witnesses must include all opinions to be elicited upon direct testimony and a complete explanation of the basis of these opinions. Disputes with respect to the sufficiency of declarations or the appropriateness of the testimony shall be resolved by the witnesses available for cross-examination at the time of the arbitration hearing. Factual witnesses for whom a declaration is prepared shall be made available for crossexamination at the time of the arbitration hearing only if requested by the other party.

- 9.18.6.3 Each party shall have the opportunity, within five (5) days of the close of hearing, to submit a closing brief not to exceed ten (10) pages. The closing brief shall be argument with no additional factual evidence to be submitted.
- 9.18.6.4 There shall be no testifying witness on direct except for expert witnesses.
- 9.18.6.5 Each party shall have a maximum of four (4) hours to present its case in total. This time shall include opening and closing statements, direct presentation and any cross-examination of the other party's witnesses. Each party shall have the right to reserve part of its time to present up to one (1) hour of rebuttal testimony.
- 9.18.6.6 The matter shall be deemed submitted at the submission of closing briefs.
- 9.18.6.7 The panel of arbitrators shall render its final decision in the dispute within sixty (60) days after the date of naming the third arbitrator. If the arbitrators disagree as to the determination, any two of the three arbitrators may join to form a majority and the decision of those two arbitrators will be final for the panel. The panel will issue a written decision for the Participants.
- 9.18.6.8 The decision of the arbitrators shall be a non-binding decision. Any Participant may thereafter pursue any remedy otherwise available to it. Nothing herein shall be construed as a waiver of the sovereign immunity of the United States. The decision of the panel and record of the arbitration shall not be privileged and may be submitted as part of the record in any forum by any Participant.
- 9.18.7 The Participants participating in the alternative dispute resolution process shall share all costs incurred by the arbitration panel equally, and the expenses of the arbitration panel shall be paid expeditiously.

9.18.8 During the period of time in which a disagreement is being addressed in this Alternative Dispute Resolution process or appropriate judicial proceeding, the Participants agree that no default or breach of any agreement being addressed in the process will have occurred.

### SECTION X. TERM

10.1 This IGA, or any amendment of this IGA, shall not be of any force or effect until properly executed by all of the named parties.

10.2 The term of this IGA shall expire on March 25, 2019, unless terminated earlier or extended by mutual agreement of the Participants.

IN WITNESS WHEREOF, the Participants hereto have hereunto set their hands the day and year first above written.

[SIGNATURE PAGE FOLLOWS]

CORTARO MARANA (RRIGATION DISTRICT By:

Chair of the Board

ATTEST By: of the Board

APPROVED AS TO FORM

By

APPROVED AS TO FORM

METROPOLITAN-DOMESTIC WATER/IMPROVEMENT DISTRICT

By: harrot the Boa ATTEST: By: Clerk of the Board

**PIMA COUNTY** 

By: \_\_\_\_\_\_CHAIR, BOARD OF SUPERVISORS

ATTEST: By: \_\_\_\_

Clerk of the Board

## **BUREAU OF RECLAMATION**

By: \_

Lower Colorado Regional Director

APPROVED AS TO FORM

В County Attorne CHARLES WESSELHOFT

trict Attorney

**PIMA COUNTY** 

B

By Director

The foregoing Intergovernmental Agreement, being an agreement between the Local Governments established under the authority of the State of Arizona, has been reviewed pursuant to A.R.S. § 11-952 by the undersigned Attorneys of Record for the various local governments, all of whom have determined that it is in proper form and is within the powers and authority granted under the laws of the State of Arizona to those local governments, represented by the following undersigned:

By: Attorney for Cortaro Marana Irrigation District This 13 day of September, 2016. By: John Kulton Afformey for Metropolitan Domestic Water Improvement District day of See This 2016 By: for Pima Coun Ą This 15 day of Schrenker 2016.