

BOARD OF SUPERVISORS AGENDA ITEM REPORT

Requested Board Meeting Date: 5/3/2022

*= Mandatory, information must be provided

Click or tap the boxes to enter text. If not applicable, indicate "N/A".

*Title:

Co12-93-11 SABINO ESTATES AT SABINO SPRINGS (LOT 31)

*Introduction/Background:

The applicant requests a plat note modification to increase allowable grading on Lot 31 from 9,200 square feet to 11,000 square feet to provide an area for a level backyard and a pool.

*Discussion:

There is an overall grading limit within the Sabino Springs Specific Plan. Grading was allotted to each subdivision development within Sabino Springs. Within the subject Sabino Estates subdivision, after estimating grading for infrastructure, each lot was then allotted grading limits as well. A subsequent as-built grading study determined that less disturbance for infrastructure occurred than was originally estimated for the subdivision. The reduced disturbance equals approximately 1,800 square feet for each of the "44 remaining lots" as described in the study report. This same modification has been approved by the Board of Supervisors for 17 lots to date.

*Conclusion:

The grading allotments are the primary method to enforce the grading cap placed on the entire Sabino Springs Specific Plan. The determination that this 45-lot subdivision has excess grading to be utilized allows for an even distribution of excess grading for 44 lots within the subdivision that were remaining to be developed at the time of the grading study.

*Recommendation:

Staff recommends APPROVAL.

*Fiscal Impact:

0

*Board of Supervisor District:

Department: Development Services - Planning	Telephone: 520-724-8800	
Contact: Donna Spicola, Senior Planner	Telephone: 520-724-9513	
Department Director Signature:		Date: 4/12/22
Deputy County Administrator Signature:	200	Date: 4/12/2022
County Administrator Signature:	¥	Date: 4 12 2007



TO: Honorable Rex Scott, Supervisor, District 1

FROM: Chris Poirier, Deputy Director

Public Works-Development Services Department-Planning Division

DATE: April 12, 2022

SUBJECT: Co12-93-11 SABINO ESTATES AT SABINO SPRINGS (LOT 31)

The above referenced Plat Note Modification is within your district and is scheduled for the Board of Supervisors' **TUESDAY**, **MAY 3**, **2022** hearing.

REQUEST: For a **plat note modification** of restrictive administrative control note #20(B) to

increase the area of the development envelope from 9,200 square feet to 11,000 square feet on Lot 31 (1.08 acres) of the Sabino Estates at Sabino Springs Subdivision (Bk. 45, Pg. 07), a portion of the Sabino Springs Specific Plan. The subject property is zoned SP (BZ) (Specific Plan - Buffer Overlay Zone) and is located on the south side of E. Sabino Estates Drive, approximately two-thirds of a mile east of the intersection of N. Bowes Road and E. Sabino Estates Drive.

addressed as 10030 E. Sabino Estates Drive.

OWNER: William Tucker and Beckie Wahlin

1120 S. 2nd St., Apt 1008 Minneapolis, MN 55415-1280

AGENT: Same

DISTRICT: 1

STAFF CONTACT: Donna Spicola, Senior Planner

PUBLIC COMMENT TO DATE: As of April 12, 2022, staff received no public comment.

STAFF RECOMMENDATION: APPROVAL

MAEVEEN MARIE BEHAN CONSERVATION LANDS SYSTEM DESIGNATIONS: A portion of the property is located within the Maeveen Marie Behan Conservation Lands System (CLS) Multiuse Management Area designation.

TD/DS Attachments



BOARD OF SUPERVISORS MEMORANDUM

Subject: Co12-93-11 Page 1 of 3

FOR MAY 3, 2022 MEETING OF THE BOARD OF SUPERVISORS

TO: HONORABLE BOARD OF SUPERVISORS

FROM: Chris Poirier, Deputy Director Ton Orangewski

Public Works-Development Services Department-Planning Division

DATE: April 12, 2022

UNADVERTISED ITEM FOR PUBLIC HEARING

PLAT NOTE MODIFICATION

Co12-93-11 SABINO ESTATES AT SABINO SPRINGS (LOT 31)

William Tucker and Beckie Wahlin request a **plat note modification** of restrictive administrative control note #20(B) to increase the area of the development envelope from 9,200 square feet to 11,000 square feet on Lot 31 (1.08 acres) of the Sabino Estates at Sabino Springs Subdivision (Bk. 45, Pg. 07), a portion of the Sabino Springs Specific Plan. The subject property is zoned SP (BZ) (Specific Plan - Buffer Overlay Zone) and is located on the south side of E. Sabino Estates Drive, approximately two-thirds of a mile east of the intersection of N. Bowes Road and E. Sabino Estates Drive, addressed as **10030 E. Sabino Estates Drive.** Staff recommends **APPROVAL.**

(District 1)

STAFF RECOMMENDATION

Staff recommends **APPROVAL** of a modification of subdivision plat restrictive administrative control note #20(B) to allow an increase in the development envelope (grading) from 9,200 square feet to 11,000 square feet as requested for Lot 31 of the Sabino Estates at Sabino Springs subdivision.

REQUEST OF APPLICANT

The applicant requests a modification of plat restrictive administrative control note #20(B) which limits the area of the development envelope (grading) for each of 45 lots within the Sabino Estates at Sabino Springs subdivision to a maximum of 9,200 square feet. Due to the slope of lot 31, the applicant requests an 1,800-square-foot increase in permitted graded area for a total of 11,000-square-foot maximum graded area in order to provide a level back yard and a pool area for the new 2,902-square-foot residence. The applicant also states that they have "...situated the home and shifted the driveway to move as few Saguaros as possible."

Co12-93-11 Page 2 of 3

PLANNING REPORT

Staff supports the requested 1,800-square-foot increase in grading on Lot 31 because there is excess grading allowance for the subdivision from that originally assigned for this portion of the Sabino Springs Specific Plan. A past as-built grading study (attached) performed by an engineering firm and accepted by the Development Services Department, demonstrated that environmentally friendly methods employed during construction of the subdivision infrastructure reduced originally estimated grading disturbance by 78,312 square feet (1.8 acres). The excess grading allowance, if distributed among what was described in the report as "...the remaining 44 lots in Sabino Estates..." allows a grading increase of approximately 1,800 square feet per lot. However, due to the administrative control note, it was determined that the proportional distribution of the excess grading would be allowed based upon the Board of Supervisors' approval of the modification of the administrative control note on a per-lot basis. To date, requests for seventeen lots have been approved by the Board for the 1,800-square-foot grading increase. The lot numbers are 1-4, 6, 9, 11, 12, 17, 25, 29, 34, 35 and 42-45. (Board Minutes attached).

The 15.97-acre grading limit (Restrictive Note #10) within the 80.03-acre subject plat derives from the Sabino Springs Specific Plan, which was conditioned upon a maximum grading limit of 55% (now 56% through a past-approved amendment) of its 428.35 acres. The various developments within the Specific Plan have been assigned portions of the grading allowance. After accounting for disturbance for infrastructure (roads, common driveways, drainage structures), each lot within the subject plat area was allotted 9,200 square feet for grading disturbance.

Subject Lot 31 is currently vacant and has many saguaro cacti (a protected species), and is located within the Buffer Overlay Zone, being near the Coronado National Forest. Review for compliance with the Hillside Development Overlay Zone standards, the Native Plant Preservation Ordinance including preservation and potential mitigation of saguaros, Flood Control requirements, and Buffer Overlay Zone standards have not been conducted for this request.

Preservation of the site is furthered by the restrictive note #20(D) requiring the remaining undisturbed areas outside of the development envelope to be dedicated as a conservation easement.

A portion of the subject lot is located within the Conservation Lands System (CLS). The Specific Plan was approved with conservation elements; and General Administrative Note #11 for this platted subarea of the Specific Plan indicates that 80.03 percent of Sabino Estates will remain undisturbed. The potential for disturbance of 11,000 square feet of the 1.08-acre subject lot constitutes approximately 23.4 percent of the lot, leaving 76.6 percent as natural.

The owners should note that a property owner within the subdivision may privately enforce plat notes, even if the Board of Supervisors grants a modification.

Public notice is being sent to all property owners within the subdivision and within 300 feet of the boundaries of the subdivision.

ENVIRONMENTAL PLANNING

The subject property, Lot 31 of the Sabino Estates Subdivision, is approximately 52,954 square feet. Approximately 13% of the property (approximately 6,837.22 square feet) is within the Multiuse Management Area designation of the Maeveen Marie Behan Conservation Lands System (CLS). The CLS Guidelines for this designation call for two (2) acres of natural open space to be conserved for every acre developed.

Co12-93-11 Page 3 of 3

Applying the 2:1 mitigation ratio, the property owner can achieve compliance with the CLS Guidelines onsite by limiting the amount of disturbance within the designated area to no more than 2,279.1 square feet. (Existing onsite disturbance that predates CLS applicability does not count against the total allowable disturbance calculated here.)

According to the site plan submitted by the applicant, the entire area designated as Multi-use Management Area falls within the required 30-foot front setback from Sabino Estates Drive. This setback limits new disturbance in the designated area to only the driveway, which is necessary to provide access to the property. In light of this, OSC has no objection to this proposal.

REGIONAL FLOOD CONTROL DISTRICT

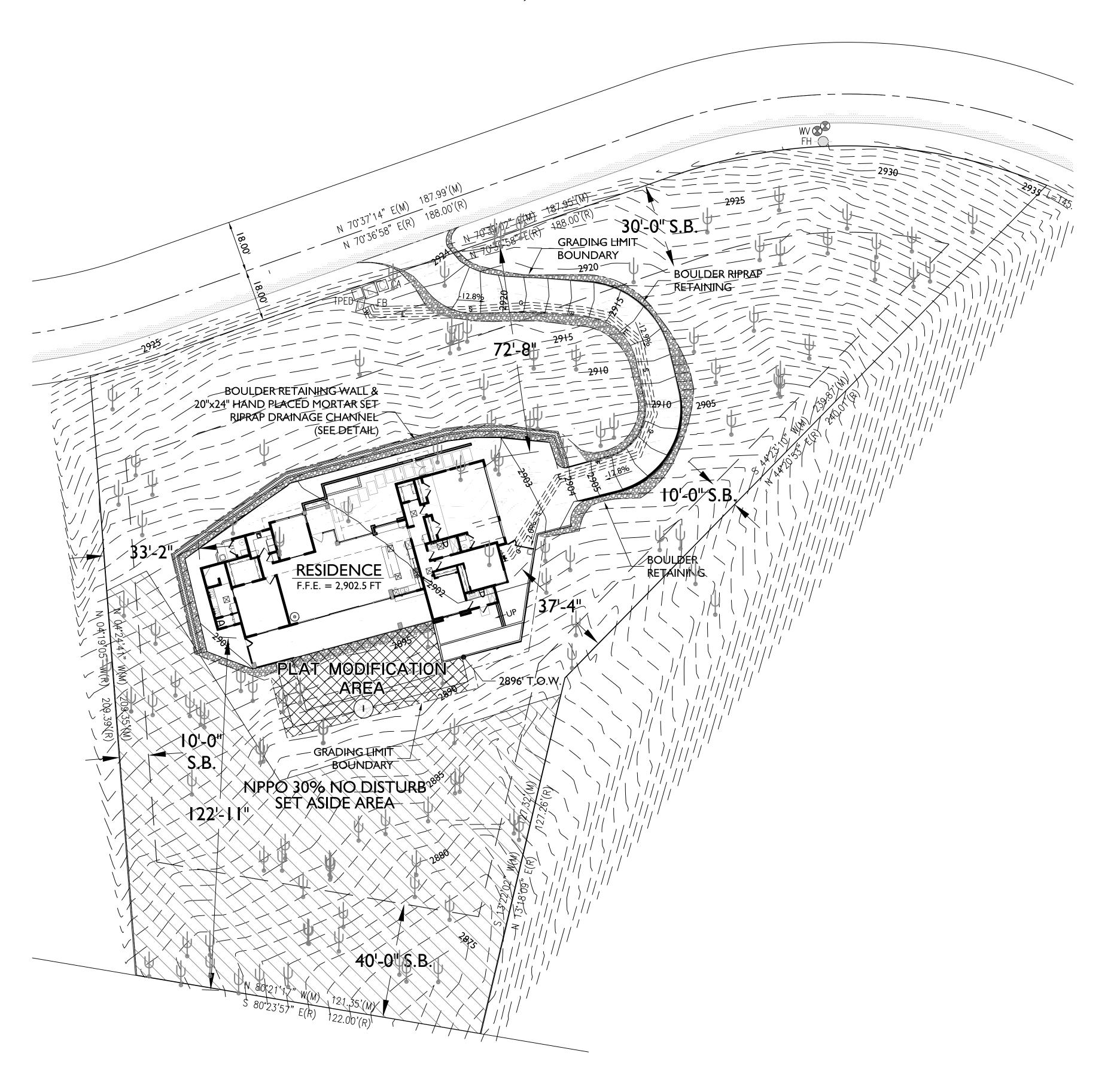
The Regional Flood Control District has no objection to the modification to the plat note to increase the area of the development envelope from 9,200 square feet to 11,000 square feet on Lot 31 of the Sabino Estates at Sabino Springs Subdivision (Bk. 45, Pg. 07). The Flood Control Resource Area does not impact this property.

TD/DS Attachments

c: William Tucker and Beckie Wahlin Files: Co12-93-11 & P22SA00003

Tucker Residence

10030 E. Sabino Estates Dr. Tucson, Arizona 85749



Sheet Index

SITE PLAN PLAT MODIFICATION

Zoning Information

ZONING:

SETBACKS:

30 FT PC - 10 FT; ARC - 30 FT

Plat Modification Grading Calculations

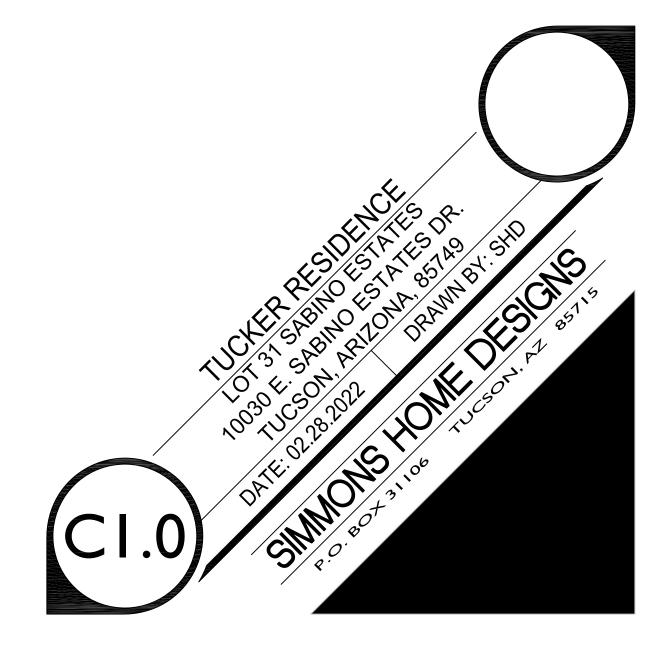
TOTAL LOT AREA:
HOUSE, YARD & TURN-AROUND
DRIVEWAY/ UTILITIES
PROPOSED PLAT MODIFICATION

46,948 SF 7,745 SF 1,455 SF **1,800 SF**

TOTAL: TOTAL LOT GRADING:

23.4% (WITH DRIVEWAY)

PROPOSED PLAT MODIFICATION AREA 1,800 SF



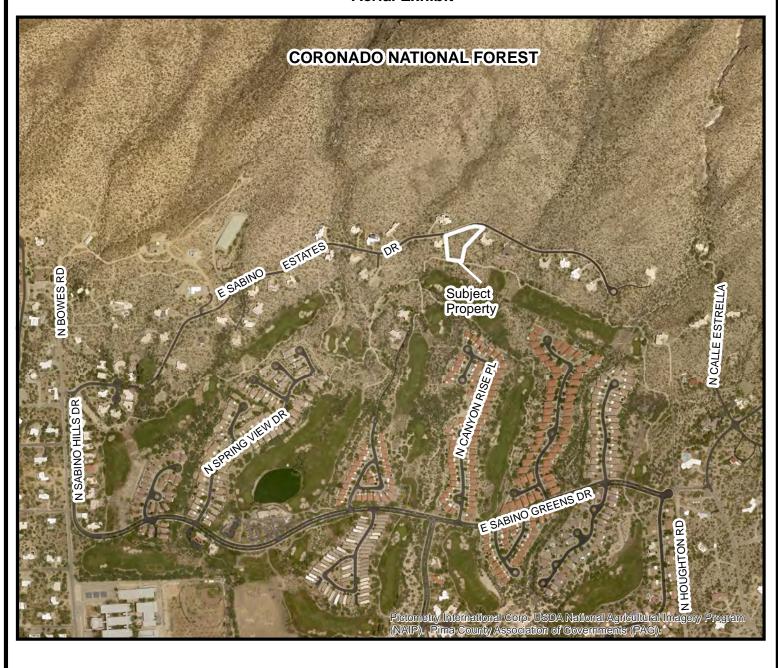
SITE PLAN PLAT MODIFICATION SCALE I" = 20'-0" (SEE SITE GRADING PLAN)


Case #: CO12-93-11

Case Name: SABINO ESTATES AT SABINO SPRINGS (Lot 31)

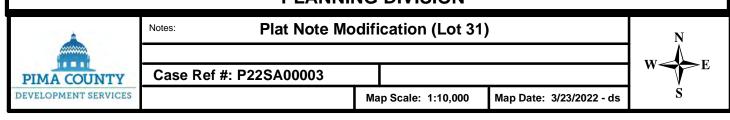
Tax Code(s): 114-07-2070

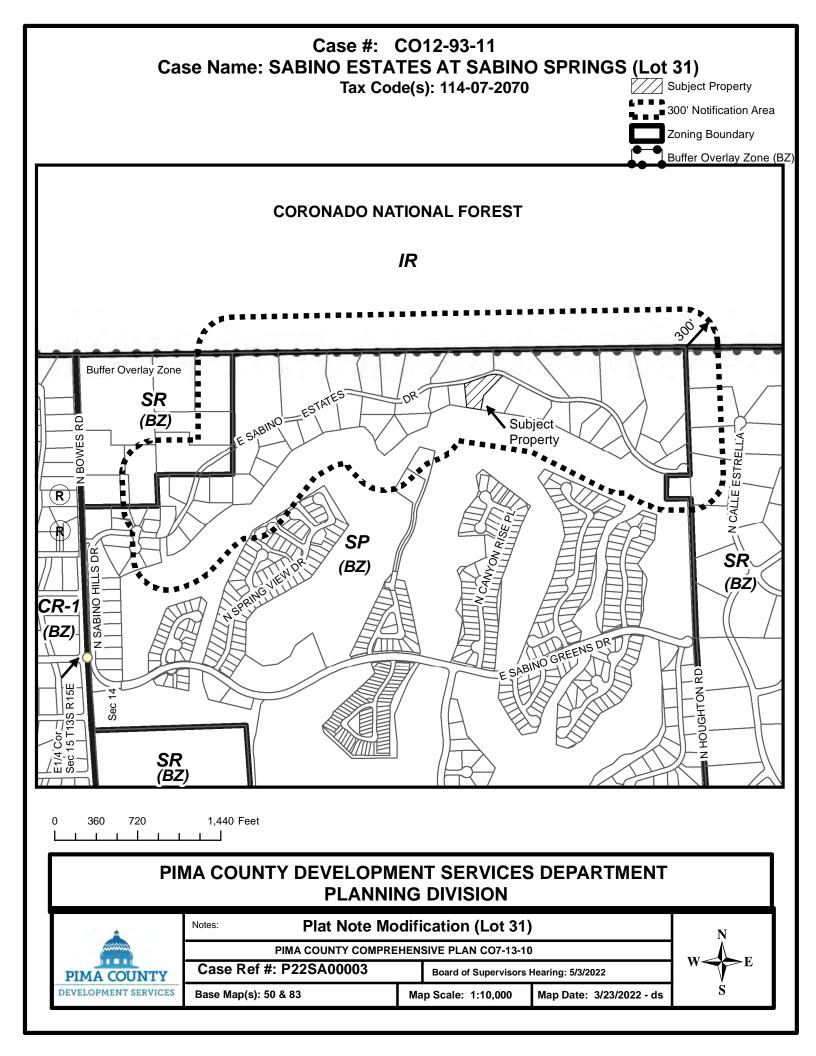
Aerial Exhibit

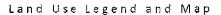




PIMA COUNTY DEVELOPMENT SERVICES DEPARTMENT PLANNING DIVISION









Planned Development Community (PDC)

Objective: To designate existing approved specific plans. Specific plans comprise a unique zoning regimen within a planned community. Specific plan documents include detailed information on the intent for the community as a whole, as well as the individual planning and zoning districts within the specific plan area. Applications for amendments to individual specific plans shall be done in accordance with Section 18.90 (Specific Plans) of the Pima County Zoning Code.

Exception: State Trust land in the proposed Sahuarita East Conceptual Plan is designated a PDC under Special Area Policy S-36 in Chapter 9.

Case #: CO12-93-11

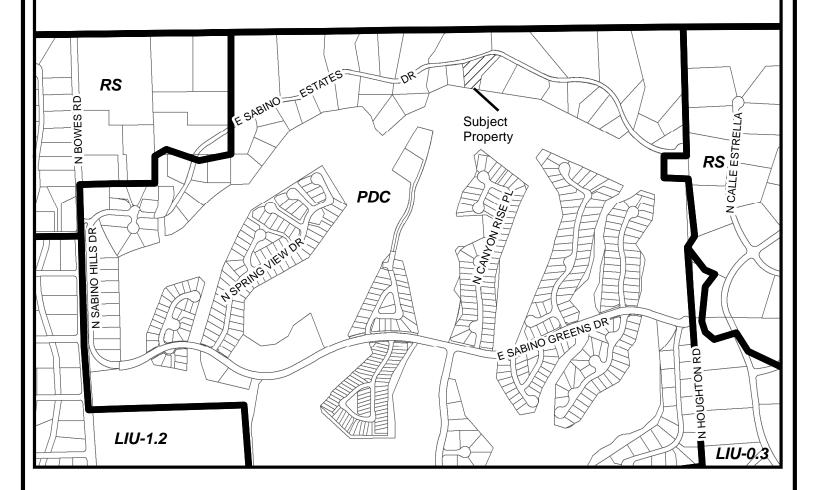
Case Name: SABINO ESTATES AT SABINO SPRINGS (Lot 31)


Tax Code(s): 114-07-2070

Comprehensive Plan Exhibit

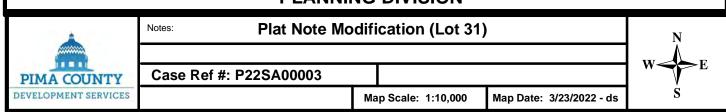
CORONADO NATIONAL FOREST

RS





PIMA COUNTY DEVELOPMENT SERVICES DEPARTMENT PLANNING DIVISION



As-Built Grading Study

Stantec Consulting Inc. 4911 East Broadway Blyd, ' Tucson AZ 85711-3611 Tel: (520) 750-7474 Fax: (520) 750-7470 stantec.com



10 July, 2002 File: 85611402

Tel: 740-6816 Fax: 740-6878

Mr. Carmine Debonis, Jr. Operations Administrator Pima County Development Services 201 North Stone Avenue Tucson, AZ 85701

Reference: Sabino Estates

Dear Carmine:

Per the request of our client, Stantec has analyzed the area referred to as Sabino Estates (Bk. 45, M&P, Pg. 7) via orthophotogrammetry to establish the extent of asbuilt grading for the site. To the best of our knowledge and belief, based upon a review of past records presented to us by our client, the following numbers were formulated in the same manner as the original clearing estimate given at the time of recordation of the Final Plat.

As-Built Grading

1.	Street Right-of-Way
2	Common Driveyous

3. Drainage Structures

Slopes

167,163 SF / 3.84 AC 20,890 SF / 0.48 AC 10,617 SF / 0,24 AC 7,900 SF / 0.18 AC

Environment

Buildings

206,570 SF / 4.74 AC

Industrial

transportation

When compared to the original clearing estimate of 284,882 SF (6.54 AC), we have concluded that the conscientious and environmentally friendly methods employed by our client during construction of the infrastructure resulted in a 78,312 SF (1.8 AC) reduction in the total amount of grading. Distribution of this savings across the remaining 44 lots in Sabino Estates resulted in an increase in grading of 1,780 SF per lot.

Urban Land

Therefore, it is our opinion that the "Allowable Lot Grading" as defined in Administrative Control Notes should be increased, from the 9,200 is Ecument to a new threshold of 10,980 SF (or approximately 11,000 SF) like our further opinion that this appears to be consistent with the interpretation by the County of the Specific Plan when the Sabino Estates Plat was approved. For clarity we have attached

10 July 2002 Mr. Carmine Debonis Page 2 of 2

Reference: Sabino Estates

a conceptual exhibit detailing the areas analyzed ingenerating the actual areas of disturbance.

We trust the above information is sufficient for yourneeds at this time. Feel free to contact us should you have any further questions.

Sincerely,

STANTEC CONSULTING INC.

Robert I. Iannarino, PE, RLS Principal, Land Development riannarino@stantec.com

RJI:ic

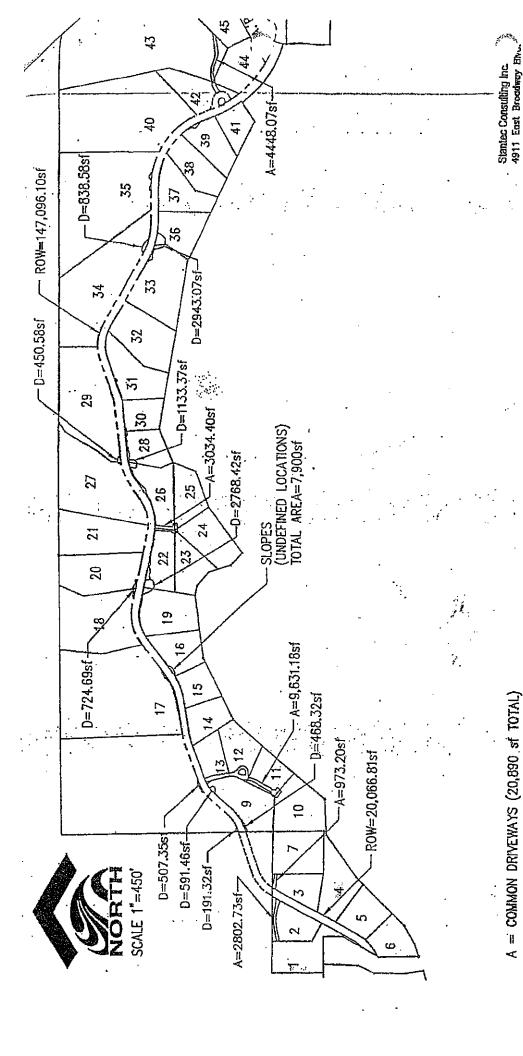
Enc.

Copy: John Cote

Lawrence M. Hecker, Ésq.

Mike Grassinger Chuck Huckelberry





GRADING EXH PAGE 7 SABINO BOOK AS-BUII

ROW = STREET RIGHT-OF-WAY (167,153 sf TOTAL)

SCALE COLOR PHOTOGRAPHY SUPPORTING

1"=40' MAPPING SCALE.

COOPER AERIAL; FUGHT DATE 8--21-01, COOPER JOB NO. 010411-13927; 1:4000

LS-BUILT GRADING PER ORTHO-RECTIFIED

TOTAL : AREA = 206,570 sf SLOPES (7,900 sf TOTAL)

MERIAL PHOTO IMAGE PROVIDED BY

D = DRAINAGE EASEMENT (10,617 sf. TOTAL)

520.750.7474

ww.stantec.com

Fucson AZ USA

85711-3649 펄 Station.

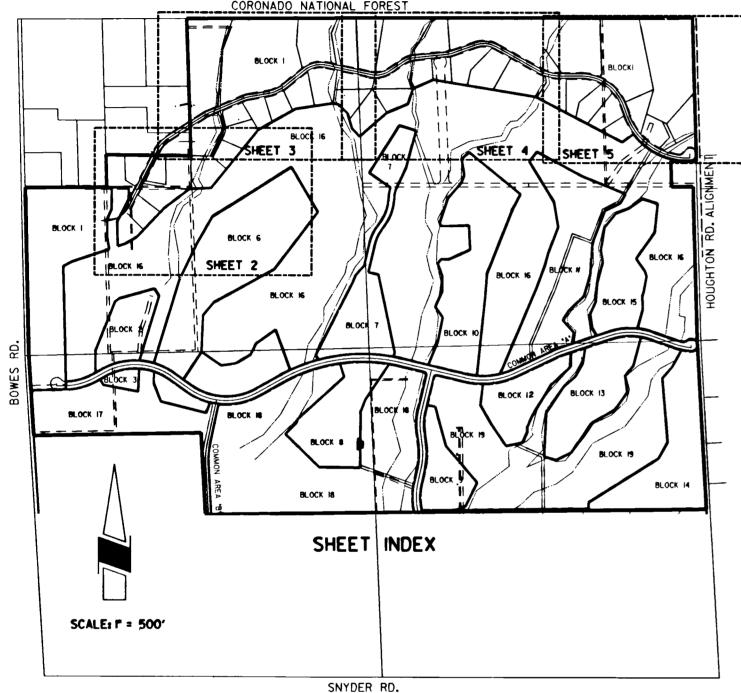
JOB NO. 85611402-94

SABINO ESTATES AT SABINO SPRINGS LOTS 1-45 & COMMON AREAS "A" & "B"

MP 45007 RECORDED: JULY 29, 1993 ***THE FOLLOWING PLAT IS AN ANNOTATED VERSION OF THE ORIGINAL DOCUMENT. IT HAS BEEN ALTERED BY PIMA COUNTY DEVELOPMENT SERVICES TO SHOW ADDITIONAL INFORMATION. ORIGINAL COPIES MAY BE OBTAINED FROM THE PIMA COUNTY RECORDER***

SABINO ESTATES

AND COMMON AREAS "A



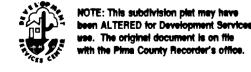
Adm. Control Notes ************

STATEMENT OF WATER ADEQUACY

SUBDIVISION DORDINATOR DATE:

ASSURANCES

ASSURANCES IN THE FORM OF A THIRD PARTY TRUST AGREEMENT, TRUST NO. T-1208
FROM TITLE GUARANTY AS RECORDED IN BOOKSIN-PAGE 218 HAS BEEN
PROVIDED TO CUARANTEE IMPROVEMENTS AS REQUIRED BY THE PIMA COUNTY
ZONING CODE CHAPTER 18.69 (SUBDIVISION STANDARDS) IN THIS SUBDIVISION.
BY:





ANNOTATED COPY

APPROVALS

DEDICATION

WE, THE UNDERSIGNED, HEREBY WARRANT THAT WE ARE ALL AND THE ONLY PARTIES HAVING ANY TITLE INTEREST IN THE LAND SHOWN ON THE PLAT, AND WE CONSENT TO THE SUBDIVISION OF SAID LAND IN THE MANNER SHOWN HEREON.

WE, THE UNDERSIGNED, DO HEREBY HOLD HARMLESS PMA COUNTY AND THE PMA COUNTY DEPARTMENT OF TRANSPORTATION AND FLOOD CONTROL DISTRICT, ITS SUCCESSORS, ASSIGNS, THEIR EMPLOYEES, OFFICERS, AND AGENTS FROM ANY AND ALL CLAIMS FOR DAMAGES RELATED TO THE USE OF THE PROPERTY DEPICTED ON THIS PLAT NOW AND IN THE FUTURE BY REASONS FLOODING, FLOWAGE, EROSION, OR DAMAGE CAUSED BY WATER, WHETHER

WE HEREBY CONVEY TO PIMA COUNTY WASTEWATER AND ALL UTILITY COMPANIES ALL EASEMENTS AS SHOWN HEREON FOR THE PURPOSE OF ACCESS FOR INSTALLATION AND MAINTENANCE OF SEWERS AND UTILITIES AND OTHER USES AS DESIGNATED BY THIS PLAT.

PRIVATE STREETS AND COMMON AREAS, AS SHOWN HEREON, ARE RESERVED FOR THE PRIVATE USE AND CONVENIENCE OF ALL OWNERS OF PROPERTY WITHIN THIS SUBDIVISION AND ARE GRANTED AS EASEMENTS TO PIMA COUNTY AND ALL UTILITY COMPANES FOR THE INSTALLATION AND MAINTENANCE OF ABOVE GROUND AND UNDERCROUND UTILITIES AND SEWERS, TITLE TO THE LAND OF ALL PRIVATE STREETS AND COMMON AREAS SHALL BE VESTED IN AN ASSOCIATION OF INDIVIDUAL LOT OWNERS AS ESTABLISHED BY COVENANTS, CONDITIONS AND RESTRICTIONS RECORDED IN DOCKET_9522 AT PAGES_SLIM. THE OFFICE OF THE PIMA COUNTY RECORDER, THIS ASSOCIATION WILL ACCEPT THE RESPONSIBILITY FOR CONTROL, MAINTENANCE, AD VALOREM TAXES AND LIABILITY FOR THE PRIVATE STREETS AND COMMON AREAS WITHIN THE SUBDIVISION.

TITLE GUARANTY AGENCY OF ARIZONA, INC. AN ARIZONA CORPORATION, AS TRUSTEE UNDER TRUST NO. T-1206, AS TRUSTEE ONLY AND NOT IN ITS CORPORATE CAPACITY.

AS DISCLOSED BY THE RECORDS OF SAID TRUST IS:

PURSUANT TO A.R.S. SECTION 33-404(8). THE NAME AND ADDRESS

PERMILAND AND DEVELOPMENT COMPANY 940 NORTH FINANCE CENTER DRIVE SUITE 207

STATE OF ARIZONA

SUSAN G. JOHNSON Notary Public - Arizona PIMA COULTY Comm. Expires Feb. 5. 1996

THE FOREGOING INSTRUMENT WAS ACKNOWLEDGED
BEFORE ME THIS DAY 101 1993, BY

DEPTE DAY 1993, BY

GUARANTY AGENCY OF ARIZONA, AN ARIZONA CORPORATION, ON BEHALF OF THAT CORPORATION IN ITS CAPACITY AS TRUSTEE UNDER

.. PURSUANT TO A.R.S. SECTION 33-404(B), THE NAMES AND REVOCABLE TRUST ARE AS FOLLOWS:

DANIEL J. JACOB JR. 921LOOKOUT MESA SAN ANTONIO, TX. 78255 KIMBERLY A. JACOS P.O. BOX 34296 PHOENIX, AZ. 85067

ELIZABETH WOOD

2544 GOLFERS ST. LAS VEGAS, NV. 89/22

7009 E. RIVERCREST UCSON, AZ. 85715 4107 AVENIDA DE MONTEZUMA TUCSON, AZ. 85749

9625 E. 3RD ST.

TUCSON, AZ. 85748

CERTIFICATION OF SURVEY

IHEREBY CERTIFY THAT THIS PLAT REPRESENTS A SURVEY MADE BY ME OR UNDER MY SUPERVISION AND THAT ALL BOUNDARY MONUMENTS INDICATED HEREON ACTUALLY EXIST, AND THEIR LOCATION, SIZE AND MATERIAL ARE

CORRECTED SHOWN Patrick R Laid





Co12-93-11 Col2-92-25 Co23-89-02 Col3-61-13 Co20-90-02

LEGEND

- 2" BRASS CAP SURVEY MONUMENT TO BE SET
- TO BE SET, 1/2" REBAR TAGGED 18547
- FOUND SURVEY MONUMENT, AS NOTED

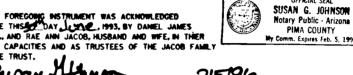
SECTION CORNER

CITY/COUNTY LIMITS PROPOSED DRIVEWAY LOCATION (ON CORNER LOTS)


DEDICATION (cont.)

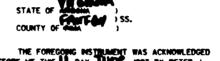
STATE OF ARIZONA


THE FOREGOING INSTRUMENT WAS ACKNOWLEDGED BEFORE ME THIS DAY 1993, BY DANIEL JAMES JACOB, SR., AND RAE ANN JACOB, HUSBAND AND WIFE, IN THIER



PIMA COUNTY My Comm. Expires Feb. 5, 1996 NDIVIDUAL CAPACITIES AND AS TRUSTEES OF THE JACOB FAMIL REVOCABLE TRUST.







STATE OF ARIZONA

CAROL A. CASTRO
Netroy Public Asions
MAA COUNTY
My Commission Element
February 14, 1990 THE FOREGOING INSTRUMENT WAS ACKNOWLEDGED BEFORE ME THIS TOTAL 1993, BY H. WILLIAM NICKERSON, ALSO KNOWN AS HOWARD WILLIAM NICKERSON

GENERAL NOTES

L THE GROSS AREA OF THIS SUBDIVISION IS 80.03 ACRES. THE OWNER COVENANTS THAT THERE WILL BE NO FURTHER SUBDIVIDING OR LOT SPLITTING WITHOUT THE WRITTEN APPROVAL OF THE BOARD OF

THIS

SCALE:

3' = IMILE

PROJECT.

22

SCHOOL

10 CORONADO NATIONAL FOREST 12

LOCATION MAP

SECTION 14, T. 13 S., R.15 E. G. & S.R.M.

PIMA COUNTY, ARIZONA

30-9

23

- BASIS OF BEARINGS IS THE WEST LINE OF THE SOUTHWEST QUARTER OF SECTION 14, TOWNSHIP IS SOUTH, RANGE IS EAST, GILA & SALT RIVER MERIDIAN. BEARING BEING NORTH 03 DEGREES 29 MINUTES 58 SECONDS
- TOTAL MILES OF NEW PUBLIC STREETS IS: 0 MILES.
 TOTAL MILES OF NEW PRIVATE STREETS IS: LOT MILES.
- 5. COMMON AREAS: COMMON AREA "A" (PRIVATE ROAD): 218,700 SF COMMON AREA "B" (OPEN AREA): 33,037 SF
- 6. THIS PROJECT IS SUBJECT TO ADMINISTRATIVE CONTROL NOTES AS EVIDENCED IN THE PIMA COUNTY SUBDIVISIONS COORDINATOR'S OFFICE FILE Col2-93-II.
- DETENTION/RETENTION REQUIREMENTS MAVE BEEN MET FOR THIS SUBDIVISION WITH THE GOLF COURSE DEVELOPMENT PLAN, THEREFORE, DETENTION/RETENTION WILL NOT BE REQUIRED FOR THIS SUBDIVISION.
- LOCAL THAIL NO. 85 AS DESCRIBED IN THE EASTERN PINA COUNTY TRAIL SYSTEM
 MASTER PLAN RUNS ALONG THE HOUSHTON HD. ALISAMENT JUST TO THE EAST OF
 THIS SUBDIVISION. PINA COUNTY OWNS A 30 FT. UTILLTY/PECESTRIAN ESMT. IN
 SECTION 15 ALONG THE SECTION. LINE AND A 30 FT. HYGRESS/EGRESS ESMT. IN
 SECTION 14 ALONG THE SECTION LINE FROM THE SOUTHEAST CORNER OF THIS
 SUBDIVISION SOUTH TO SNYDER RD.
 THE MINIMUM LOT SIZE FOR THIS. SUBDIVISION IS 21,780 SQ. FT. THE MINIMUM
 YARD REQUIREMENTS ARE: FRONTYARD 30.00'
 SIDEYARD 10.09'
 REARYARD 40.00'
 CORONADO MATIONAL FOREST BOURDARY=100.00'

THIS PLAT IS SUBJECT TO CERTAIN DECLARATION OF COVENANTS, CONDITIONS, AND RESTRICTIONS FOR SABINO SPRINGS AS RECORDED IN DOCKET 9522 AT PAGE 551

AS DETERMINED BY REVIEW OF A BUILDING SITE SLOPE ANALYSIS (AT THE TIME OF BUILDING PERMIT SUBMITTAL) BY THE DEPARTMENT OF TRAN AND FLOODCONTROL DISTRICT, ANY DEVELOPMENT TO BE PLACED THEREON MALL BE SHOWN TO CONFORM TO THE REQUIREMENTS OF THE HILLSIDE BEVELOPMENT OVERLAY ZONE PRIOR TO THE ISSUANCE OF ANY BUILDING PERMITS

12. THE TWO 24' MORESS/EGRESS EASEMENTS SERVING LOTS 1,11,12 AND 23, 24,25, & 43
46, RESPECTIVELY, WILL BE PAVED PRIOR TO THE ISSUANCE OF BUILDING
PERMITS FOR ANY OF THE ABOVE - MENTIONED LOTS.
CROSSED OUT LOTS PER HERB SUDDUTH, 3/8/2006.

REFER TO LAST SHEET FOR ALL ADMIN & PERMITTING NOTES, PER TED ROBERT 10/26/2004

MAP 50, 83 ZONE SP

Adm. Address = 9610 E. Sabino Estates Dr.

LEGAL DESCRIPTION

THIS PLAT IS A RESUBDIVISION OF A PORTION OF BLOCK I OF SABINO SPRINGS MASTER PLAT AS RECORDED IN BOOK 44, PAGE 78 OF MAPS AND PLATS, SAID PLAT IS ON FILE AT THE PIMA COUNTY RECORDERS OFFICE, PIMA COUNTY, ARIZONA.

RELEASED 7-19-02

**NO PERMITS ON THIS PLAT DUE TO EROSION

HAZARD REVISIONS. RE-PLATTING REQUIRED

FINAL PLAT FOR (EFFECTIVE 5-22-02)

SABINO ESTATES

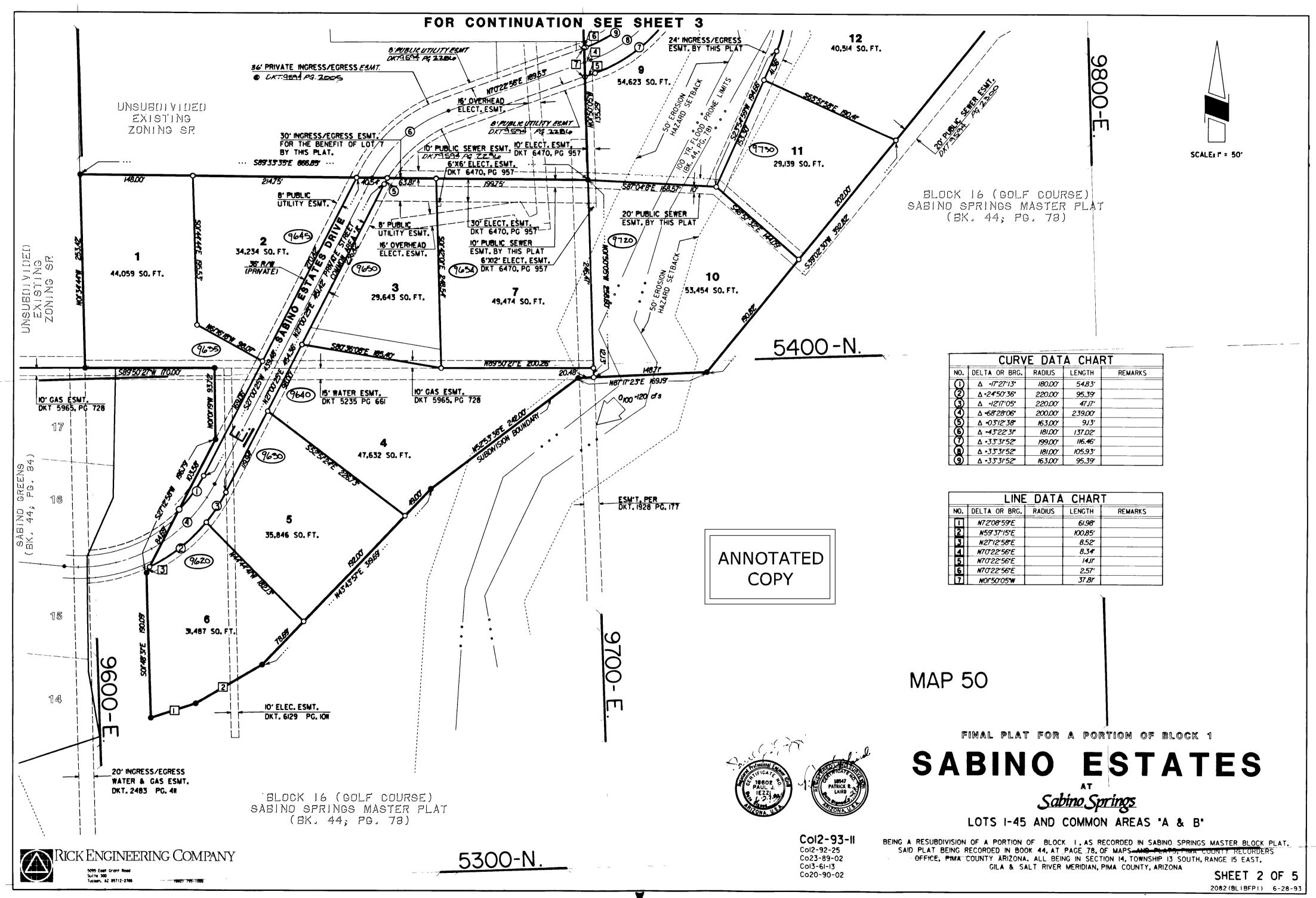
Sabino Springs

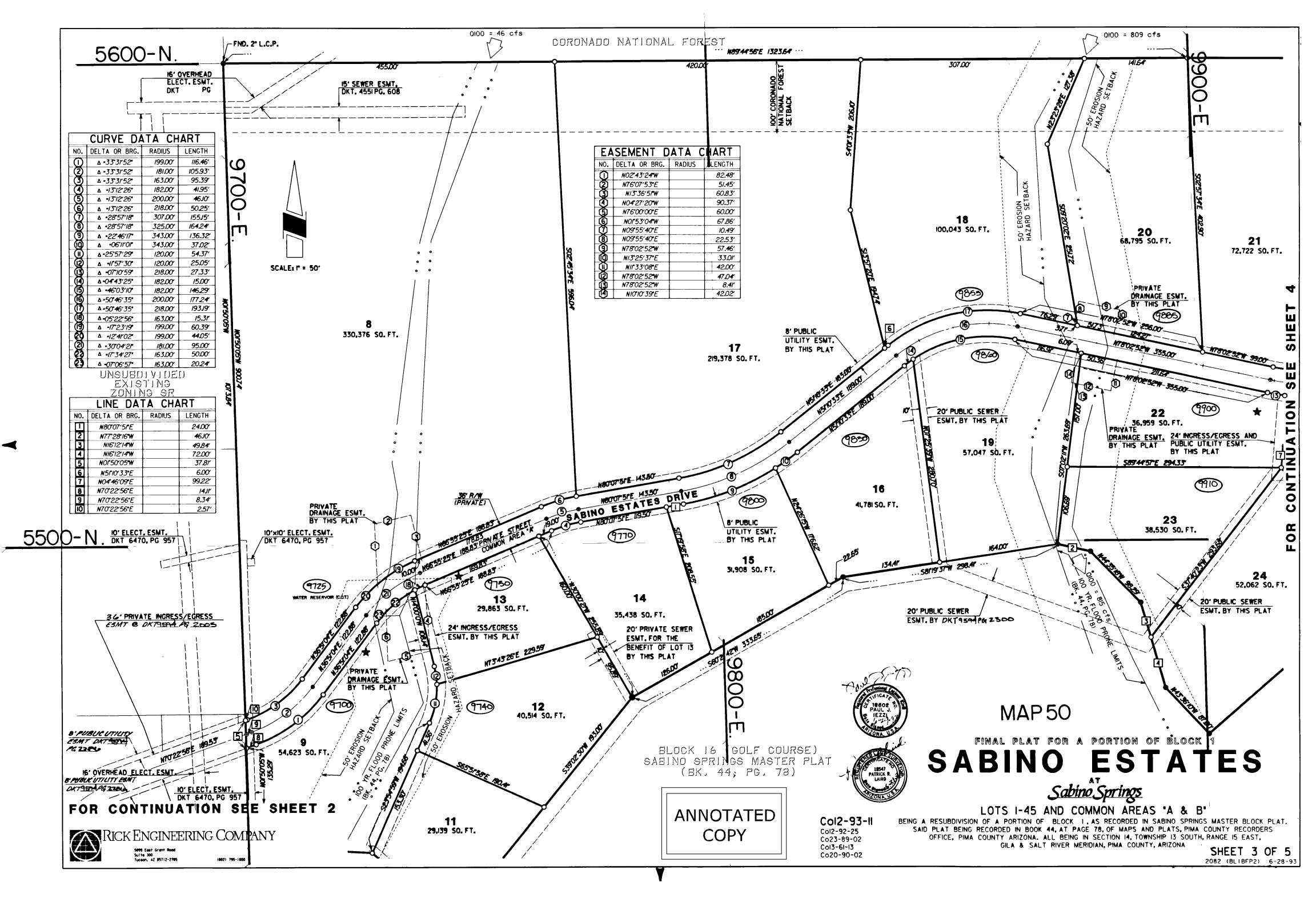
LOTS 1-45 AND COMMON AREAS "A & B"

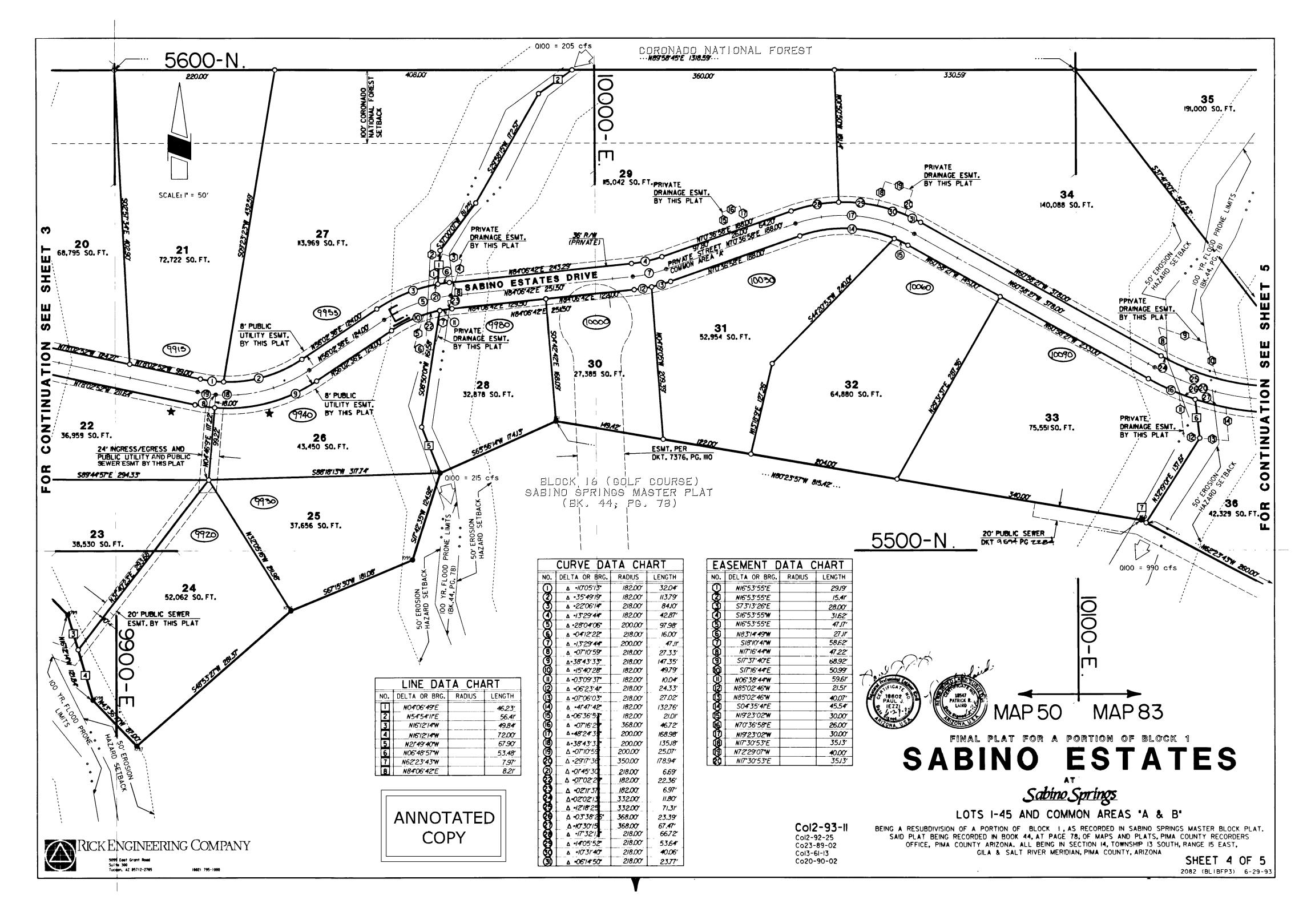
BEING A RESUBDIVISION OF A PORTION OF BLOCK L.AS RECORDED IN SABINO SPRINGS MASTER BLOCK PLAT. SAID PLAT BEING RECORDED IN BOOK 44, AT PAGE 78, OF MAPS AND PLATS, PIMA COUNTY RECORDERS OFFICE, PIMA COUNTY ARIZONA, ALL BEING IN SECTION 14, TOWNSHIP 13 SOUTH, RANGE 15 EAST. GILA & SALT RIVER MERIDIAN, PIMA COUNTY, ARIZONA

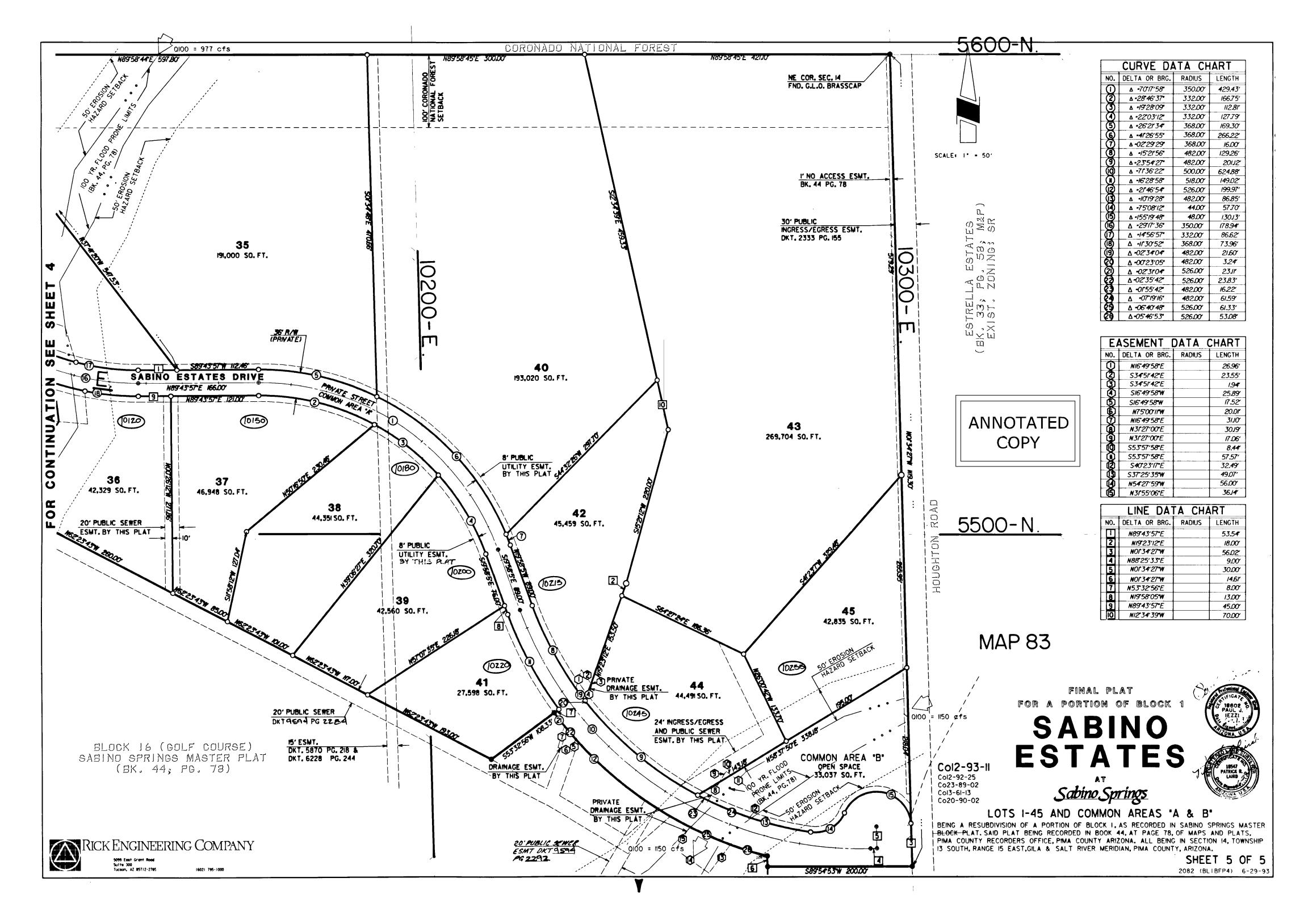
SHEET 10F 5











ADMINISTRATIVE CONTROL NOTES

SABINO ESTATES Lots 1-45 and Common Areas "A" AND "B" as recorded in Book 45at Page 07 on duly 29, 1993. Co12-93-11

RESTRICTIVE NOTES

- EXISTING ZONING IS SP AND WILL REMAIN.
- MINIMUM LOT SIZE PER THE APPROVED SABINO SPRINGS SPECIFIC PLAN
- THIS DEVELOPMENT IS SUBJECT TO THE BOARD OF SUPERVISORS REZONING CONDITIONS AS ARTICULATED IN ADOPTED PIMA COUNTY ORDINANCE NOS. 1990-53 AND 1992-61.
- APPROVAL OF THIS PLAT DOES NOT AFFIRM, CERTIFY, OR APPROVE ANY LAND DIVISION THAT MAY BE CONTRARY TO STATE LAW, NOR DOES IT CERTIFY THE EXISTENCE OR COMPLIANCE WITH ANY DEED RESTRICTIONS
- THE DEVELOPMENT CATEGORY OF THIS SUBDIVISION, PER THE APPROVED SABINO SPRINGS SPECIFIC PLAN (Co23-89-2), IS RA-1.

1 OF 5

- 15. THIS PLAT IS SUBJECT TO LANDSCAPE, PRESERVATION AND MITIGATION REQUIREMENTS AS CONTAINED IN THE SABINO SPRINGS VEGETATION MITIGATION PLAN AND A DETAILED XERISCAPE/LANDSCAPE PLAN TO BE
- LOTS 1-45 MAY BE SUBJECT TO THE HILLSIDE DEVELOPMENT OVERLAY ZONE AS DETERMINED BY REVIEW OF A BUILDING SITE SLOPE ANALYSIS (AT THE TIME OF BUILDING PERMIT SUBMITTAL) BY THE DEPARTMENT OF TRANSPORTATION AND FLOODCONTROL DISTRICT. ANY DEVELOPMENT TO BE PLACED THEREON SHALL BE SHOWN TO CONFORM TO THE REQUIREMENTS OF THE HILLSIDE DEVELOPMENT OVERLAY ZONE PRIOR TO THE ISSUANCE OF ANY BUILDING PERMITS.
 - THAT PORTION OF ANY LOT'S DEVELOPMENT ENVELOPE WHICH LIES WITHIN THE 100' CORONADO NATIONAL FOREST SETBACK SHALL BE TREATED IN ACCORDANCE WITH SECTION 18.67 (BUFFER OVERLAY ZONE).
 - 18. THIS PROJECT IS SUBJECT TO THE DESIGN REVIEW COMMITTEE CONDITIONS FOUND IN CASE NUMBER CO20-90-02 AS APPROVED ON 02-
 - GRADING TO ACCOMMMODATE THE INGRESS/EGRESS FOR LOTS 3, 9, 11 THE OVERALL ROADWAY GRADING.
- AT THE TIME OF BUILDING PERMIT APPLICATION FOR EACH LOT, THE APPLICANT SHALL PROVIDE A BUILDING PLOT PLAN WHICH ACCOMPLISHES THE FOLLOWING:
 - DELINEATES THE SPECIFIC DEVELOPMENT ENVELOPE FOR THE LOT; SAID ENVELOPE SHALL INCLUDE ALL AREAS TO BE USED FOR BUILDINGS, PATIOS, DRIVEWAYS, EXTERIOR PARKING ETC. SUCH THAT THE DEFINED ENVELOPE REPRESENTS THE TOTAL CONTIGUOUS AREA TO BE GRADED ON THE LOT.
 - VERIFIES THAT THE AREA OF DEVELOPMENT ENVELOPE DOES NOT EXCEED 9200 SQ. FT. IN ACCORDANCE WITH THE APPROVED
 - SABINO SPRINGS SPECIFIC PLAN.
 VERIFIES THAT THE "BUILDING SITE SLOPE" (AS PER SECTION 18.61.030.A.3) OF DEFINED DEVELOPMENT ENVELOPE DOES NOT

4 OF 5

ONCE THE DELINEATED DEVELOPMENT ENVELOPE HAS BEEN FOUND TO SATISFY THE ABOVE THREE CRITERIA BY THE CENTRAL PERMITS DIVISION. THE APPLICANT SHALL GRANT A CONSERVATION EASEMENT OVER THE REMAINING PORTION OF THE LOT (OUTSIDE

- PRIOR TO THE REQUEST FOR RELEASE OF ASSURANCES, AN ENGINEER MUST CERTIFY AS TO THE COMPLETION, FORM, LINE, AND SUBSTANTIAL CONFORMANCE TO APPROVED PLANS OF ALL PUBLIC AND PRIVATE OADWAYS AS SHOWN HEREON.
- ALL PUBLIC AND PRIVATE ROADS AND DRAINAGE IMPROVEMENTS ON OR ADJACENT TO THIS SUBDIVISION SHALL BE CONSTRUCTED TO MINIMUM PIMA COUNTY STANDARDS, IN ACCORDANCE WITH PLANS ACCEPTED BY PIMA COUNTY DEPARTMENT OF TRANSPORTATION AND FLOOD CONTROL
- THIS DEVELOPMENT IS SUBJECT TO THE SABINO SPRINGS SPECIFIC PLAN MASTER PLATTING AND IMPROVEMENTS PHASING SCHEDULE. THIS SCHEDULE IDENTIFIES SPECIFIC STUDIES, TASKS, ETC. WHICH MUST BE COMPLETED AT VARIOUS STAGES OF THIS PROJECT AND IDENTIFIES THE RESPONSIBLE PARTY FOR EACH TASK. THIS APPROVED SCHEDULE IS KEPT ON FILE WITH THE PIMA COUNTY SPECIFIC PLAN ADMINISTRATOR.
- PER THE APPROVED SABINO SPRINGS MASTER PLATTING AND IMPROVEMENTS PHASING SCHEDULE ON FILE WITH THE PIMA COUNTY SPECIFIC PLAN ADMINISTRATOR, THE FOLLOWING ITEMS SPECIFIC TO THIS SUBDIVISION MUST BE COMPLETED AND APPROVED PRIOR TO THE APPROVAL OF THIS FINAL PLAT:

 - DEVELOPMENT-RELATED ASSURANCES PLANT PRESERVATION PLAN/XERISCAPE LANDSCAPE PLAN
- THE TOTAL AMOUNT OF GRADING ALLOWED FOR THE SABINO SPRINGS SPECIFIC PLAN SITE, CO23-89-2, SHALL NOT EXCEED 55% OR 225.31 ACRES. A RUNNING TOTAL SHALL BE PRESENTED WITHIN THE RESTRICTIVE NOTES OF ALL SABINO SPRINGS TENTATIVE RESUBDIVISION PLATS AND DEVELOPMENT PLANS SO AS TO ALLOW PIMA COUNTY STAFF TO TRACK THIS TOTAL AMOUNT OF ALLOWABLE GRADING. THE TOTAL AREA TO BE GRADED IN CONJUNCTION WITH THIS FINAL PLAT IS 15.97 ACRES OR 3.90%. RUNNING TOTAL OF GRADING TO DATE IS AS FOLLOWS:

2 OF 5

THE DEVELOPMENT ENVELOPE). SAID CONSERVATION EASEMENT TO BE EXECUTED PRIOR TO THE ISSUANCE OF BUILDING PERMITS.

GENERAL NOTES

- THE USE OF THIS PROJECT IS SINGLE FAMILY DETACHED RESIDENTIAL.
- COVENANTS, CONDITIONS, AND RESTRICTIONS FOR THE DEVELOPMENT ARE RECORDED IN DOCKET 9522 AT PAGE 551.
- THE BASE FLOOD PEAK DISCHARGES AS SHOWN ON THE PLAT ARE ROVIDED BY THE OWNER FOR INFORMATIONAL PURPOSES ONLY.
- THE AREAS WITHIN THE 100-YEAR FLOODPRONE LIMITS AS SHOWN ON THIS PLAT REPRESENT AN AREA WHICH IS SUBJECT TO FLOODING FROM THE REGULATORY FLOOD EVENT. ALL LAND WITHIN THIS DELINEATED FLOODPRONE AREA SHALL BE RESTRICTED TO USES THAT ARE COMPATIBLE WITH THE CURRENT FLOODPLAIN AND EROSION HAZARD
- PRIOR TO THE ISSUANCE OF BUILDING PERMITS ALL PUBLIC SANITARY SEWER FACILITIES WILL BE CONSTRUCTED IN ACCORDANCE WITH PLANS APPROVED BY THE PIMA COUNTY WASTEWATER MANAGEMENT
- THE OWNERS OF LOTS 3, 7, 9, 10, 11, 16, 19, 23, 24, 36 AND 37 SHALL KEEP THE AREA WITHIN THE SEWER EASEMENT FREE FROM ANY OBSTRUCTION OR ENCROACHMENT, INCLUDING WALLS OR FENCES.
- THE WATER COMPANY THAT WILL SERVICE THIS DEVELOPMENT IS
- ALL-WEATHER ACCESS WILL BE PROVIDED TO ALL LOTS WITHIN THIS
- THIS PROJECT IS SUBJECT TO CERTAIN RESTRICTIONS, COVENANTS, AND CONDITIONS AS PER THE FOLLOWING INSTRUMENTS FOUND IN:

DOCKET 7761 AT PAGE 974 DOCKET 7390 AT PAGE 507 DOCKET 8865 AT PAGE 1490

5 OF 5

- AREA OF GRADING % OF TOTAL SITE CASE # CO12-92-25 CO12-92-46 2.35% 2.40 AC 6.74 AC 0.59% 1.64% 1.74% CO12-92-48 CO12-92-50 CO12-93-11 7.12 AC 3.90% 21.53% 31.75% 97.70 AC CO12-92-47
- BASED UPON THE TOTAL GROSS AREA OF THIS SUBDIVISION (80.03 AC).
 AND THE TOTAL AREA TO BE GRADED WITH THIS PROJECT (15.97 AC). THE PERCENTAGE AREA OF SABINO ESTATES TO BE LEFT IN ITS NATURAL, UNDISTURBED CONDITION IS 80.04%.
- 12. THE TOTAL NUMBER OF DWELLING UNITS ALLOWED PER THE SABINO SPRINGS SPECIFIC PLAN (CO23-89-2) IS 496. A RUNNING TOTAL OF UNITS TO DATE IS AS FOLLOWS:

CASE #	UNITS/LO
CO12-92-46	9
CO12-92-48	22
CO12-92-50	20
CO12-93-11	<u>45</u>
TOTAL LOTS	5 96

EROSION HAZARD REVISIONS

THE NUMBER OF UNITS REMAINING FOR THE OVERALL SABINO SPRINGS PROJECT IS 400.

13. AS PER ARTICLE 12, SECTION 12.1 OF THE MASTER SABINO SPRINGS CC&R'S, AN OPEN SPACE PROTECTION PLAN SHALL BE DEVELOPED IN CONJUNCTION WITH PIMA COUNTY TO FULLY ADDRESS NATURAL OPEN SPACE (NOS) REQUIREMENTS OF THE OVERALL SABINO SPRINGS PROJECT. ANY NOS DEDICATIONS REQUIRED ATTENDANT TO THIS PARTICULAR RESUBDIVISION WILL BE ACCOMPLISHED CONCURRENT WITH THIS PROJECT.



EVERY NEW STRUCTURE, BUILDING, FILL, EXCAVATION, OR DEVELOPMENT LOCATED WITHIN THE REGULATORY FLOODPLAIN OR EROSION HAZARD AREA ON LOTS 7-13, 18-20, 22-29, 33-36, 44, AND 45 SHALL REQUIRE A FLOODPLAIN USE PERMIT PRIOR TO THE ISSUANCE OF ANY PERMITS BY THE ZONING INSPECTOR.

3 OF 5

NO FURTHER PERMITS TO BE ISSUED FROM

FROM THIS PLAT. REPLATTING IS REQUIRED DUE TO

<u>(EFFECTIVE 5-22-02)</u> ★★ RELEASED 7-19-02

ANNOTATED COPY

BOS Minutes Plat Note Modifications Approvals

Plat Note Modification Approval Lot 29 Bos Jumutes 6-5-12

the previous use, the applicant would be required to submit a traffic study to the Pima County Department of Transportation.

The Chairman inquired whether anyone wished to be heard. No one appeared. It was thereupon moved by Supervisor Bronson, seconded by Supervisor Elías and unanimously carried by a 5-0 vote, to close the public hearing, approve the waiver of the the addition of the traffic study condition as proposed by the County Administrator, and the additional condition prohibiting the use of the site for a fast food drive-thru.

DEVELOPMENT SERVICES: Plat Note Modification 29.

Co12-93-11, SABINO ESTATES AT SABINO SPRINGS (LOT 29)

Request of Manning Family Trust, represented by Kevin B. Howard Architects, for a plat note modification of administrative control note No. 20(B) to increase the area of development envelope from 9,200 square feet to 11,000 square feet on Lot 29 of the Sabino Estates at Sabino Springs Subdivision (Bk. 45, Pg. 07), a portion of the Sabino Springs Specific Plan. The subject property is 2.64 acres zoned SP (BZ) (Specific Plan) (Buffer Overlay Zone) and is located on the north side of Sabino Estates Drive, approximately one half mile east of Bowes Road and south of the Coronado National Forest. Staff recommends APPROVAL. (District 4)

Chris Poirier, Assistant Planning Director, reported this request pertained to increasing the size of the last lot to be platted in this development to provide a drive way turnaround. He stated that staff had received no public comment to date and recommended approval of the request.

Joseph Brown and Nancy Zepeda, Architects with Kevin B. Howard Architects, Inc., explained the need for the increased lot size to accommodate off street parking and a driveway turn around.

On consideration, it was moved by Supervisor Carroll, seconded by Supervisor Bronson and unanimously carried by a 5-0 vote, to close the public hearing and approve Co12-93-11.

DEVELOPMENT SERVICES: REZONING ORDINANCES

- ORDINANCE NO. 2012 28 , Co9-11-08, Andrada Investors L.L.C. Andrada Road (Alignment) Rezoning. Owner: Andrada Investors L.L.C. (District 4)
- ORDINANCE No. 2012 29, Co9-11-04, Hennessy Tr. Mission Road В. Rezoning. Owner: Hemessy B. TR, c/o Michael E. Hennessy TR (District 5)
- ORDINANCE NO. 2012 30, 57-65, Kissinger, et al. Rezoning. Owners: C. Timothy and Sharon Houser, Antonio and Mary Cardenas and the City of Tucson 6-5-2012 (26) (District 1)

Plat Not Modification Afroval Lofs 43, 44, 445 BOS Winutes 8-20-12

conditions of rezoning give Property Owner any rights, claims or causes of action under the Private Property Rights Protection Act (Arizona Revised Statutes Title 12, chapter 8, article 2.1). To the extent that the rezoning or conditions of rezoning may be construed to give Property Owner any rights or claims under the Private Property Rights Protection Act, Property Owner

hereby waives any and all such rights and/or claims pursuant to A.R.S. § 12-1134(I)." Either the property shall be addressed from Hacienda del Sol or on-site directional signage shall be provided directing traffic to the Hacienda del Sol primary access/entrance. 21.

22. A Final Integrated Water Management Plan (FIWMP) including water harvesting shall be approved prior to development plan approval.

Arlan Colton, Planning Director, offered the staff report and stated that three notices of public comment were received but only one in opposition from a neighbor within 500 feet. Mr. Colton noted for the record that Condition No.11 allowed for the 34 foot height for one building.

On consideration, it was moved by Supervisor Day, seconded by Supervisor Sarroll and unanimously carried by a 5-0 vote, to close the public hearing and approve Co9-12-02, subject to standard and special conditions.

DEVELOPMENT SERVICES: Plat Note Modification 19.

Co12-93-11, SABINO ESTATES AT SABINO SPRINGS (LOTS 43, 44 and 45)

Request of Jacob Family Revocable Trust, represented by Randel Jacob Design Group, P.L.L.C., for a plat note modification of administrative control note No. 20(B) to increase the area of development envelope from 9,200 square feet to 11,000 square feet on Lots 43 (6.19 acres), 44 (1.02 acres), and 45 (.98 acre) of the Sabino Estates at Sabino Springs subdivision (Bk. 45, Pg. 07), a portion of the Sabino Springs Specific Plan. The subject properties are zoned SP (BZ) (Specific Plan) (Buffer Overlay Zone) and are located on the north side of Sabino Estates Drive, approximately one quarter mile north of Houghton Road, south of the Coronado National Forest, and three quarters of a mile east of Bowes Road. Staff recommends APPROVAL. (District 4)

Arlan Colton, Planning Director, provided the staff report and noted that the Board had previously approved a similar request and may see more in the future given the topography of the sites to allow for access.

On consideration, it was moved by Supervisor Carroll, seconded by Supervisor Bronson and unanimously carried by a 5-0 vote, to close the public hearing and approve Co12-93-11.

DEVELOPMENT SERVICES: Rezoning Ordinance 20.

ORDINANCE NO. 2012 - 44, Co9-85-13, Armenta - Tanque Verde Road Rezoning. Owner: Comanchero Associates, L.L.C. (District 4)

Plat No Modification Applical Lot34 BOS Minutes 1-22-13

- In rural neighborhoods, a 300 foot notification area was not enough as lots could be several acres.
- Suggested that on dirt roads not maintained by the County, all residents responsible for maintenance of the road be notified.
- Appreciation was given for the efforts of the Development Services Department to accommodate neighbor concents.
- A continuance was looked upon favorably due to the late submittal of the most recent update, rather than disperied content.
- Recommended that the County dopt a policy to alert neighborhoods about changes in the Code that may have an effect on them.

Supervisor Miller stated that numerous comments had been received by her office concerning increased traffic to neighborhoods, cooking smells, lack of proper notice for review of proposed changes and other issues. She said the amendment had not been clear written as there were too many components.

It was thereupon moved by Supervisor Miller, seconded by Supervisor Carroll and unanthously carried by a 5-0 vote, to continue this matter to the Board of Sufervisors' Meeting of February 5, 2013.

17. DEVELOPMENT SERVICES: PLAT NOTE MODIFICATION

Co12-93-11, SABINO ESTATES AT SABINO SPRINGS (LOT 34) Request of Williad E., Jeanne A. and David Lee Northcraft TR, represented by Randel Jacob Design Group, P.L.L.C., for a plat note modification of administrative control note No. 20(B) to increase the area of development envelope from 9,200 square feet to 11,000 square feet on Lot 34 (3.21 acres) of the Sabino Estates at Sabino Springs Subdivision (Bk. 45, Pg. 7), a portion of the Sabino Springs Specific Plan. The subject property is zoned SP (BZ) (Specific Plan) (Buffer Overlay Zone) and is located on the north side of Sabino Estates Drive, south of the Coronado National Forest, and approximately three quarters of a mile east of Bowes Road. Staff recommends APPROVAL. (District 1)

Chris Poirier, Assistant Planning Director, provided the staff report and noted that no neighbor comment had been received.

On consideration, it was moved by Supervisor Miller, seconded by Supervisor Bronson and unanimously carried by a 5-0 vote, to close the public hearing and approve Co12-93-11.

DEVELOPMENT SERVICES: REZONING RESOLUTION

RESOLUTION NO. 2013 4 Cog-83-29, Tucson Estates, Inc. - Kinney Road Rezoning. Owner: Accent Homes, Inc. (District 3)

The Chairman inquired whether anyone wished to be heard. No one appeared.

Plat Not Modification App. avail Lot 6 1305 Minutes 9-3-13

rainwater harvesting system as a permitted use in all zones subject to requirements and exceptions, and Section 18.07.050 (Development Standards Exceptions) to modify and add to development standards exceptions for projections into yards and for height limits; and amending Chapter 18.73 (Landscaping, Buffering and Screening Standards), Section 18.73.050 (Amenity Landscaping Requirements) to add vegetated roofs as an amenity landscape requirement option. On motion, the Planning and Zoning Commission world 8-0 (Commissioners Mangold and Johns absent) to recommend APPROVAL. Staff recommends APPROVAL. (All Districts)

If approved, pass and adopt: ORDINANCE NO. 2013-42

The Chairman inquired whether anyone wished to be heard. No one appeared. It was moved by Supervisor Elfas, seconded by Supervisor Bronson and unanimously carried by a 5-0 vote, to close the public hearing, approve Co8-13-02 and adopt the ordinance.

21. Plat Note Modification

Co12-93-11, SABINO ESTATES AT SABINO SPRINGS, (LOT 6)

Request of Phillip Ferranti, represented by The WLB Group, for a plat note modification of administrative control note No. 20(B) to increase the area of development envelope from 9,200 square feet to 11,000 square feet on Lot 6 of the Sabino Estates at Sabino Springs Subdivision (Bk. 45, Pg. 07), a portion of the Sabino Springs Specific Plan. The subject property is approximately .82 acres zoned SP (BZ) (Specific Plan) (Buffer Overlay Zone) and is located on the south side of Sabino Estates Drive, approximately 700 feet east of Bowes Road and approximately one quarter of a mile south of the Coronado National Forest. Staff recommends APPROVAL WITH A CONDITION. (District 1)

Staff recommends the addition of the following condition:

 The property owner shall provide 980 square feet of on-site mitigation with plant/seed mix from the Buffer Overlay Zone plant list and shall include the mitigated area within the conservation easement dedication.

The Chairman inquired whether anyone wished to be heard. No one appeared. It was moved by Supervisor Miller, seconded by Supervisor Bronson and unanimously carried by a 5-0 vote, to close the public hearing and approve Co12-93-11; for a plat note modification with a condition.

TRANSPORTATION

22. Traffic Resolution

RESOLUTION NO. 2013 - 81, of the Board of Supervisors, permitting the temporary closure of Ajo Well No. 1 Road, Fundicion Street, La Mina Avenue, Lomita Avenue and Plaza Street in Ajo, Pima County, Arizona, for an annual parade on Friday, September 20, 2013. Staff recommends APPROVAL. (District 3)

Plat Noi-Modification Aproval Lots 1,4,9,11442 Bos minuter 9-17-13

The Chairman inquired Whether anyone wished to address the Board. No one appeared. It was moved by Supervisor Miller, seconded by Supervisor Bronson and unanimously carried by a 5-0 vote, to close the public hearing and approve Co9-97-53, with modified standard and special conditions.

24. Plat Note Modification

Co12-93-11, SABINO ESTATES AT SABINO SPRINGS (Lots 1, 4, 9, 11, and 42) Request of Nicholas Loffredo (Lot 1, approximately .96 acres), Donald Davern (Lot 4, approximately 1.04 acres), Wallace Petersen (Lot 9, approximately 1.31 acres), Leonard Loffredo (Lot 11, approximately .76 acres), and Keith Davern (Lot 42, approximately 1.00 acre) all represented by The WLB Group, for a plat note modification of administrative control note No. 20(B) to increase the area of development envelope from 9,200 square feet to 11,000 square feet on Lots 1, 4, 9, 11, and 42 of the Sabino Estates at Sabino Springs Subdivision (Bk. 45, Pg. 07), a portion of the Sabino Springs Specific Plan. The subject properties are zoned SP (BZ) (Specific Plan) (Buffer Overlay Zone) and are located on the north and south side of Sabino Estates Drive, approximately 450 feet south of the Coronado National Forest. Staff recommends APPROVAL. (District 1)

The Chairman inquired whether anyone wished to address the Board. No one appeared. It was moved by Supervisor Miller, seconded by Supervisor Bronson and unanimously carried by a 5-0 vote, to close the public hearing and approve Co12-93-11.

25. Rezoning Ordinance

ORDINANCE NO. 2013 - 43, Co9-13-06, Trubee - N. Bear Canyon Road Rezoning. Owner Tanya Trubee. (District 4)

The Chairman inquired whether anyone wished to address the Board. No one appeared. It was moved by Supervisor Carroll, seconded by Supervisor Bronson and unanimously carried by a 5-0 vote, to close the public hearing and adopt Ordinance No. 2013 - 43.

PRESENTATION/PROCLAMATION

26. Presentation of a proclamation to Elena West, Director of Las Artes, proclaiming Saturday, September 28, 2013 to be: "MARY H.MELTON DAY"

It was moved by Supervisor Bronson, seconded by Supervisor Elias and unanimously carried by a 5-0 vote, to approve the item.

Chairman Valadez made the presentation to Elena West.

9-17-2018 (14)

Plat Note Modification Approval Let 17 BOS Minuter 11-19-13

Tom Coyle, Principal Planner, provided the staff report and stated no public comment had been received.

The Chairman inquired whether anyone Wished to address the Board. No one appeared. It was moved by Supervisor Miller, seconded by Supervisor Bronson and unanimously carried by a 5-0 vote, to close the public hearing and approve Co9-08-08, with modified standard and special conditions.

23. Plat Note Modification

Co12-93-11, SABINO ESTATES AT SABINO SPRINGS (Lot 17)

Request of Monterra Group L.P., L.L.P., represented by Randel Jacob Design Group, P.L.L.C., for a plat note modification of administrative control note No. 20(B) to increase the area of the development envelope from 9,200 square feet to 11,000 square feet on Lot 17 of the Sabino Estates at Sabino Springs subdivision (Bk. 45, Pg. 07), a portion of the Sabino Springs Specific Plan. The subject property is approximately 5.03 acres zoned SP (BZ) (Specific Plan) (Buffer Overlay Zone) and is located on the north side of Sabino Estates Drive, approximately one third of a mile east of Bowes Road and south of the Coronado National Forest. Staff recommends APPROVAL. (District 1)

Chris Poirier, Assistant Planning Director, provided the staff report and stated no public comment had been received.

The Chairman inquired whether anyone wished to address the Board. No one appeared. It was moved by Supervisor Miller, seconded by Supervisor Bronson and unanimously carried by a 5-0 vote, to close the public hearing and approve Co12-93-11.

TRANSPORTATION

24. Fraffic Ordinance

ORDINANCE NO. 2013 - <u>58</u>, of the Board of Supervisors, regulating parking on Sabino Canyon Road in Plima County. Staff recommends APPROVAL. (Districts 1 and 4)

A motion was made by Supervisor Elías to adopt the ordinance. The motion was withdrawn.

Supervisor Miller stated parking around the entrance to the Sabino Canyon Recreational Area had been an ongoing problem and her office had received a written complaint.

Priscilla Cornelio, Transportation Director, explained the ordinance presented was a housekeeping matter which consolidated three existing ordinances.

Plat Note Modification Approval Lot25 BOS Minuter 1-6-15

and Mobile Home-1) and is located on the north side of Arivaca Road, approximately 600 fest-west of Nogales Highway. Staff recommends APPROVAL. (District 3)

The Chair inquired whether anyone wished to address the Board. No one appeared. It was moved by Chair Bronson, seconded by Supervisor Elias and unanimously carried by a 5-0 vote, to close the public hearing and approve Co9-89-52, as recommended by staff.

-> 21 Plat Note Modification

Co12-93-11, SABINO ESTATES AT SABINO SPRINGS (LOT 25)

Request of <u>Larry Koussa</u>, represented by <u>Simmons Home Designs</u>, for a plat note modification of administrative control note No. 20(B) to increase the area of development envelope from 9,200 square feet to 11,000 square feet on Lot 25 of the Sabino Estates at Sabino Springs Subdivision (Bk. 45, Pg. 07), a portion of the Sabino Springs Specific Plan. The subject property is approximately .86 acres, zoned SP (BZ) (Specific Plan) (Buffer Overlay Zone) and is located on the south side of Sabino Estates Drive, approximately one half mile east of Bowes Road and approximately 600 feet south of the Coronado National Forest. Staff recommends APPROVAL. (District 1)

The Chair inquired whether anyone wished to address the Board. No one appeared. It was moved by Supervisor Miller, seconded by Supervisor Elias and unanimously carried by a 5-0 vote, to close the public hearing and approve Co12-93-11, as recommended by staff.

22 Rezoning Ordinance

ORDINANCE NO. 2015 - 1, Co9-14-10, Arthur Naiman Living Trust - N. Rock Canyon Road Easement Rezoning. Owner: Arthur Naiman Living Trust. (District 1)

The Chair inquired whether anyone whehed to address the Board. No one appeared. It was moved by Supervisor Elias, seconded by Supervisor Carroll and unanimously carried by a 6-0 vota to close the public hearing and adopt the Ordinance.

23. Rezoning Resolution

RESOLUTION NO. 2015 - 2, Co9-00-12, Read - Oracle Road Rezoning. Owner: T. Read Holdings, L.L.C. (Tamara Reed) (District 1)

The Chair inquired whether anyone wished to address the Board. No one appeared. It was moved by Supervisor Elias, seconded by Supervisor Canal and unanimously carried by a 5-0 vote, to close the public hearing and adopt the Resolution.

Plat Note Modification Approval Lot12 BOS Minutes 6-7-16

24. Hearing - Plat Note Modification

Co12-93-11, SABINO ESTATES AT SABINO SPRINGS (LOT 12)

Request of John and Carolyn Bliley, represented by Talavera Homes, Inc., for a plat note modification of Administrative Control Note No. 20(B) to increase the area of the development envelope (grading) from a maximum of 9,200 square feet to a maximum of 11,000 square feet on Lot 12 of the Sabino Estates at Sabino Springs subdivision (Bk. 45, Pg. 07). The subject property is approximately .93 acres, zoned SP (BZ) (Specific Plan - Buffer Overlay Zone) and is located approximately 1,750 feet northeast of the intersection of N. Bowes Road and E. Sabino Estates Drive. Staff recommends APPROVAL. (District 1)

Chris Poirier, Planning Official, provided the staff report and stated that 14 other lots within the subdivision had come before the Board for approval to increase grading to 11,000 square feet. He stated that there were letters of concern from neighbors to the north, and after review, stood by their recommendation for approval.

John and Barbara Stalder addressed the Board regarding the amount of time given for due diligence. They were concerned about the disturbance of their view, removal of vegetation on their lot, and requested a meeting to discuss their concerns.

Supervisor Miller questioned if there had been any communication between the Stalders, the staff or the owners.

Linda Talavera, Talavera Homes Corporate Secretary, read a letter previously submitted into the record which addressed the concerns of the Stalders.

Mr. Poirier responded there would be some disturbance, the driveway would be closer to the Stalder's lot and that the applicant's design retained a significant number of Saguaros which minimized the overall disturbance.

It was moved by Supervisor Miller, seconded by Chair Bronson and carried by a 4-0 vote, Supervisor Carroll absent, to close the public hearing and approve the plat note modification, Co12-93-11.

25. Hearing - Rezoning Ordinance

ORDINANCE NO. 2016 - 32, P15RZ00009, Magee Como Development Assoc., L.L.C. - N. La Cholla Boulevard Rezoning. Owner Magee Como Development Assoc., L.L.C. (District 1)

The Chair inquired whether anyone wished to address the Board. No one appeared. It was moved by Supervisor Miller, seconded by Chair Bronson and carried by a 4-0 vote, Supervisor Carroll absent, to close the public hearing and adopt the Ordinance.

C-R-93-11 Plat Note Madication Approval Lot 35 BOS Windes 9-3-19

was moved by Supervisor Willer seconded by Supervisor Christy and unanimously carried by a 5-0 vote, to close the public hearing and approve Co9-00-39, subject to standard and special conditions.

20. Hearing - Plat Note Modification

Co12-93-11, SABINO ESTATES AT SABINO SPRINGS (LOT 35)

Request of <u>Baier Family Revocable Trust</u>, represented by <u>Soloway Designs</u>, Inc., for a plat note modification of Restrictive Administrative Control Note No. 20(B) to increase the area of the development envelope (grading) from a maximum of 9,200 square feet to a maximum of 11,000 square feet on Lot 35 of the Sabino Estates at Sabino Springs subdivision (Bk. 45, Pg. 07). The subject property is approximately 4.38 acres, zoned SP (BZ) (Specific Plan - Buffer Overlay Zone) and is located on the north side of E. Sabino Estates Drive, approximately 4,500 feet northeast of the intersection of N. Bowes Road and E. Sabino Estates Drive and is addressed as 10151 E. Sabino Estates Drive. Staff recommends APPROVAL. (District 1)

The Chairman inquired whether anyone wished to be heard. No one appeared. It was moved by Supervisor Miller, seconded by Supervisor Christy and unanimously carried by a 5-0 vote, to close the public hearing and approve Co12-93-11.

14. Hearing - Rezoning Ordinance

ORDINANCE NO. 2019 - <u>22</u>, P18RZ00012, Robert Lee Boykin - N. Camino de Oeste Rezoning. Owner: Robert Lee Boykin. (District 1)

The Chairman inquired whether anyone wished to be heard. No one appeared. It was moved by Chairman Elías, seconded by Supervisor Miller and unanimously carried by a 5-0 vote, to close the public hearing and adopt the Ordinance.

22. Hearing - Rezoning Resolution

RESOLUTION NO. 2019 - <u>62</u>, P18CA06007, Pima County - West River Road Plan Amendment. Owner: Pima County Flood Control District. (District 1)

The Chairman inquired whether anyone wished to be heard. No one appeared. It was moved by Chairman Elías, seconded by Supervisor Miller and unanimously carried by a 5-0 vote, to close the public hearing and adopt the Resolution.

23. Hearing - Rezoning Resolution

RESOLUTION NO. 2019 - <u>63</u>, Co9-83-94, Transamerica Title No. 8155 - Suprise Drive Rezoning (Modification of a Rezoning Condition - Non Substantial Change). Owner: Ventana Canyon Alliance, L.L.C. (District 1)

CO12-93-11 PLAT NOTE MODIFICATION APPROVAL (IOT 3) BOS MINUTES 8/17/20

Andrew Flagg, Chief Civil Deputy County Attorney, responded that the notifications on impacted districts was an internal process not a statutory requirement, therefore there would be no legal implication.

It was moved by Chairman Valadez, seconded by Supervisor Villegas and unanimously carried by a 5-0 vote, to continue this item to the Board of Supervisors' Meeting of September 15, 2020.

38. Hearing - Plat Note Modification

Co12-93-11, SABINO ESTATES AT SABINO SPRINGS (LOT 3)

Request of <u>Kieckhefer Revocable Trust</u>, represented by <u>Chris Evans</u>, <u>Architect</u>, for a plat note modification of Restrictive Administrative control Note No. 20(B) to increase the area of the development envelope (grading) from a maximum of 9,200 square feet to a maximum of 11,000 square feet on Lot 3 of the Sabino Estates at Sabino Springs subdivision (Bk. 45, Pg. 07). The subject property is approximately 0.68 acres, zoned SP (BZ) (Specific Plan - Buffer Overlay Zone) and is located on the east side of E. Sabino Estates Drive, approximately 1,000 feet northeast of the intersection of N. Bowes Road and E. Sabino Estates Drive and is addressed as 9650 E. Sabino Estates Drive. Staff recommends APPROVAL. (District 1)

Chris Poirier, Deputy Director, Development Services Department, indicated that this was a request for a modification of a plat note. He stated that this request would allow for the expansion of the allowable building envelope. He added that the main spine road for the subdivision was built at a shorter length. He indicated that staff recommended approval.

The Chairman inquired whether anyone wished to address the Board. No one appeared. It was moved by Supervisor Miller, seconded by Chairman Valadez and unanimously carried by a 5-0 vote, to close the public hearing and approve Co12-93-11, as recommended by staff.

39. Hearing - Rezoning Ordinance

ORDINANCE NO. 2020 - 25, Co9-62-84, Valley View Acres Subdivision Rezoning (Lot 100). Owner: Gerard Gilbert. (District 3)

The Chairman inquired whether anyone wished to address the Board. No one appeared. It was moved by Chairman Valadez, seconded by Supervisor Villegas and unanimously carried by a 5-0 vote, to close the public hearing and adopt the Ordinance.

Co12-93-11 Plat Note Modification Approval Lot 2 - BOS Minutes 6-22-21

area at the time a tentative plat, development plan or request for building permit is submitted for review.

- 8. The property owner shall execute and record the following disclaimer regarding Proposition 207 rights. "Property Owner acknowledges that neither the rezoning of the Property for the conditions of rezoning give Property Owner any rights, claims or causes of action under the Private Property Rights Protection Act (Arizona Revised Statutes Title 12, chapter 8, article 2.1). To the extent that the rezoning or conditions of rezoning may be construed to give Property Owner any rights or claims under the Private Property Rights Protection Act, Property Owner hereby waives any and all such rights and/or claims pursuant to A.R.S. §12-1134(I)."
- 9. In the event the subject property is annexed, the property owner shall adhere to all applicable rezoning conditions, including, but not limited to, development conditions which require financial contributions to, or construction of infrastructure, including without limitation, transportation, flood control, or sewer facilities.
- 10. During the development plan stage, the applicant shall contact Tucson Unified School District (TUSD) concerning the provision of adequate space for safe bus stops, bus turn-arounds and pedestrian access to the appropriate schools.
- 11. Structures shall be limited to a maximum height of 24 feet and shall be sited and landscaped to minimize negative visual impacts. The color of structures shall be in context with the surrounding environment.
- 12. In addition to the requirements of the Native Plant Preservation Ordinance, all transplantable saguaros 6 feet or less in height inside the disturbance area envelopes shall either be preserved in place or transplanted within the site.
- 13. The developer shall consult with the Coalition for Sonoran Desert Protection and Pima County prior to submittal of a subdivision plat to explore ways to reduce the need for large basins located along the downstream edge of the property while still meeting detention requirements. Any basins to be constructed throughout the site shall be designed using permaculture concepts and incorporate gradual slopes of natural materials in order to facilitate wildlife movement.
- 14. The developer shall consult with the Coalition for Sonoran Desert Protection and Pima County prior to submittal of a subdivision plat on lot configuration and placement of building envelopes, particularly those that are impacted by "flows under the regulatory threshold per the submittal, but are significant," (reference Commission staff report pg. 8) and on lots 19 and 22 where buildable area incurs into the Erosion Hazard Setback.
- 15. Signage indicating the prohibition of motorized vehicles shall be posted on trail easements.
- 16. The "Proposed Pedestrian Access Easement to TUSD School Property" shall be removed from the Preliminary Development Plan.
- 17. Perimeter lot fencing within the designated natural open space is prohibited.
- 18. All single-family dwelling units are required to be equipped with a fire sprinkler system.

The Chair inquired whether any comments or requests to speak on this item were submitted. Letters of opposition were received and placed in the record; however, there were no speakers. It was moved by Chair Bronson, seconded by Supervisor Scott and unanimously carried by a 5-0 vote, to close the public hearing and approve Co9-15-04, subject to original and modified standard and special conditions.

45. Hearing - Plat Note Modification

Co12-93-11, SABINO ESTATES AT SABINO SPRINGS (LOT 2)

<u>Darrell and Ana Stipp</u> request a plat note modification of restrictive administrative control note No. 20(B) to increase the area of the development envelope from 9,200 square feet to 11,000 square feet on Lot 2 (.79 acres) of the Sabino Estates at Sabino Springs Subdivision (Bk. 45, Pg. 07), a portion of the Sabino Springs Specific Plan. The subject property is zoned SP (BZ) (Specific Plan - Buffer Overlay Zone) and is

located on the west side of E. Sabino Estates Drive, approximately 1,000 feet northeast of the intersection of N. Bowes Road and E. Sabino Estates Drive, addressed as 9645 E. Sabino Estates Drive. Staff recommends APPROVAL. (District 1)

The Chair inquired whether any comments or requests to speak on this item were submitted. None had been received. It was moved by Supervisor Scott, seconded by Chair Bronson and unanimously carried by a 5-0 vote, to close the public hearing and approve Co12-93-11.

46. Hearing - Rezoning Ordinance

ORDINANCE NO. 2021 - 15, P20RZ00014, Stewart Title and Trust TR 3734 - W. Curtis Road Rezoning. Owner: Stewart Title and Trust TR 3734. (District 3)

The Chair inquired whether any comments or requests to speak on this item were submitted. None had been received. It was moved by Chair Bronson, seconded by Supervisor Grijalva and unanimously carried by a 5-0 vote, to close the public hearing and adopt the Ordinance.

HEALTH

47. Hearing - Code Text Amendment

ORDINANCE NO. 2021 - 16, of the Board of Supervisors, relating to the general regulations governing immunization by the Pima County Health Department, amending the Pima County Code, Chapter 8.12, Health and Safety.

The Chair inquired whether any comments or requests to speak on this item were submitted. None had been received. It was moved by Chair Bronson and seconded by Supervisor Scott to close the public hearing and adopt the Ordinance. No vote was taken at this time.

Supervisor Christy inquired whether adopting this Ordinance would fiscally impact the General Fund.

Chuck Huckelberry, County Administrator, confirmed that the General Fund would not be fiscally impacted if the Ordinance was adopted.

Upon the vote, the motion unanimously carried 5-0.

BOARD OF SUPERVISORS

48. In-Persøn Board of Supervisors Meetings

Disgussion/Action regarding resuming in-person Board of Supervisors Meetings. (District 3)

Co12-93-11 Lot 42 Plat Note Modification Approval. BOS Minutes 1-18-22

21. Hearing - Plat Note Modification

Co12-93-11, SABINO ESTATES AT SABINO SPRINGS (LOT 42)

Mark and Michelle Beres, represented by Randy Gilliam, request a plat note modification of restrictive administrative control note #20(B) to increase the area of the development envelope from 9,200 square feet to 11,000 square feet on Lot 42 (1.04 acres) of the Sabino Estates at Sabino Springs Subdivision (Bk. 45, Pg. 07), a portion of the Sabino Springs Specific Plan. The subject property is zoned SP (BZ) (Specific Plan - Buffer Overlay Zone) and is located on the north side of E. Sabino Estates Drive, approximately one mile east of the intersection of N. Bowes Road and E. Sabino Estates Drive, addressed as 10215 E. Sabino Estates Drive. Staff recommends APPROVAL. (District 1)

Supervisor Scott inquired whether any comments or requests to speak on this item were submitted. None had been received. It was moved by Supervisor Scott, seconded by Chair Bronson and unanimously carried by a 5-0 vote, to close the public hearing and approve Co12-93-11.

22. Hearing - Rezoning Ordinance

ORDINANCE NO. 2022 - 1, P21RZ00001, Ramirez - S. Sheridan Avenue Rezoning. Owner: Michelle Ramirez. (District 5)

The Chair inquired whether any comments or request to speak on this item were submitted. None had been received. It was moved by Chair Bronson, seconded by Supervisor Grijalva and unanimously carried by a 5-0 vote, to close the public hearing and adopt the Ordinance.

23. **Hearing - Rezoning Ordinance**

ORDINANCE NO. 2022 - 2, P21RZ00006, Hernandez/Noriega - W. Michigan Street Rezoning. Owners: Jesus Hernandez and Ana Noriega. (District 3)

The Chair inquired whether any comments or request to speak on this item were submitted. None had been received. It was moved by Chair Bronson, seconded by Supervisor Grijalva and unanimously carried by a 5-0 vote, to close the public hearing and adopt the Ordinance.

24. Hearing - Rezoning Resolution

RESOLUTION No. 2022 - 1, Co9-15-04, Landmark Title TR 18109 - W. Sunset Road Rezoning. Owner: Landmark Title TR 18109. (District 3)

The Chair inquired whether any comments or request to speak on this item were submitted. None had been received. It was moved by Chair Bronson, seconded by Supervisor Grijalva and unanimously carried by a 5-0 vote, to close the public hearing and adopt the Resolution.



201 N. Stone Avenue, Tucson, AZ 85701 (520) 724-9000 www.pima.gov/developmentservices

BIOLOGICAL IMPACT REPORT

(Not applicable for rezonings that require a site analysis)

The Biological Impact Report assists staff in assessing a proposed project's potential to impact sensitive biological resources and is required by the Pima County Zoning Code Chapter 18.91. A project's design should conserve these important resources.

The report will include information provided by both Pima County Planning staff (Part I) and the Applicant (Part II).

INSTRUCTIONS FOR SAVING FORM: 1) Download form to computer. 2) Fill out form as applicable. 3) Save completed form to computer. 4) Submit completed form to Pima County Development Services. If you fill out the form before you download it, the info you entered will not be saved.

Project ID (case no., APN no., address, or other identifying info):

Part I. Information Provided by Pima County Staff

Pima County Planning staff will provide the following information for the project site, as applicable:

- 1. Is the project located within any Maeveen Marie Behan Conservation Lands System (CLS) designation(s)? (Hold SHIFT for multiple selections)
- 2. Is the project within a CLS Special Species Management Area?
- 3. Is the project in the vicinity of any of the six Critical Landscape Linkages?
- 4. Is the project designated for acquisition as a Habitat Protection or Community Open Space property?
- 5. Is the project located within a Priority Conservation Area for any of the following species?
 - a. Cactus ferruginous pygmy-owl:
 - b. Western burrowing owl:
 - c. Pima pineapple cactus:
 - d. Needle-spined pineapple cactus:

Part II. Information Provided by the Applicant

The Applicant will provide the following information to the best of their knowledge, as applicable:

- Has the owner of the project site had any communications with County staff about Pima County potentially acquiring the property?
 If yes, provide a summary of those communications:
- 2. The following species are of particular interest to Pima County conservation efforts; please fill out the following table to the best of your knowledge:

Species	Ever found on project site?	If yes, date of last observation/survey?	Future surveys planned?
Cactus ferruginous pygmy owl			
Western burrowing owl			
Pima pineapple cactus			
Needle-spined pineapple cactus			

Questions about this form?

Contact the Office of Sustainability and Conservation at (520) 724-6940.

To: Donna Spicola

Pima County Development Services

From William H Tucker – 443-994-8867

Beckie R Wahlin – 612-414-0838

1120 S 2nd St. Unit 1008 Minneapolis, MN 55415 btucker@atagra.com bwahlin32@gmail.com

Re: Request for plat note modification of restrictive administrative control note #20(B) to increase the area of the development envelope from 9,200 square feet to 11,000 square feet on Lot 31 of Sabino Estates.

My wife Beckie and I are moving from Minneapolis to Tucson as soon as practicable, and are building a home at 10030 E Sabino Estates Dr. in Tucson. We're 100 percent in sync with honoring the unique character and sensitivities of the Sonoran environment. We're there to fit in, help protect and contribute, in architecture and use of land. The lot is approximately 46,948 sq. ft. The home is modest in size because that is all that our lifestyle requires, and we're not there to stand out or push boundaries. We've situated the home and shifted the driveway to move as few Saguaros as possible and those that get moved will be lovingly cared for. We feel the home will fit very well and add to the aesthetic of the community. We need 11,000 square feet rather than 9,200 because the driveway requires inclusion in the calculation, and we would like some level back yard area for grandkids, possibly for a pool, or possibly just for having a yard, given the slope of the lot.

We would like to get started as quickly as possible. We're looking forward to becoming part of, and adding to Tucson and Pima County.

Thank you in advance,

(itwell

William Tucker