AGENDA MATERIAL DATE 8/10/21 TEM NO. PA 9

From:

Carolyn Campbell <carolyn.campbell@sonorandesert.org>

Sent:

Sunday, August 15, 2021 4:33 PM

To:

COB_mail

Subject:

CSDP to BOS on I-11 Reso, Agenda Item 9

Attachments:

2021 08 15 CSDP BOS I11 Resolution FINAL pdf

CAUTION: This message and sender come from outside Pima County, if you did not expect this message, proceed with caution. Verify the sender's identity before performing any action, such as clicking on a link or opening an attachment.

Clerk of the Board,

Please see attached comments from the Coalition for Sonoran Desert Protection regarding an item on the August 16th Board of Supervisors agenda.

Please distribute to the Board members, thank you. Carolyn

Carolyn Campbell
Executive Director
Coalition for Sonoran Desert Protection
738 N. 5th Ave, Suite 205
please note new Suite number
Tucson, AZ 85705

520-388-9925 (office); ****CURRENTLY WORKING REMOTELY***
www.sonorandesert.org

Pronouns: She/her

NETESTIMOSOTINGENTE



Coalition for Sonoran Desert Protection

738 N. 5th Ave., Suite 205 Tucson, Arizona 85705 520.388.9925 # sonorandesert.org

August 15, 2021

Arizona Center for Law in the Public Interest Arizona Native Plant Society

Bat Conservation International

Cascabel Conservation
Association

Center for Biological Diversity

Center for Environmental Ethics

Defenders of Wildlife

Desert Watch

Environmental Law Society

Friends of Cabeza Prieta Friends of Ironwood Forest

Friends of Madera Canyon

Friends of Saguaro National Park

Friends of Tortolita

Gates Pass Area Neighborhood Association

Genius Loci Foundation

Great Old Broads for Wilderness—Tucson

Native Seeds / SEARCH

Protect Land and Neighborhoods

Safford Peak Watershed Education Team

Save the Scenic Santa Ritas

Sierra Club — Grand Canyon Chapter

Sierra Club — Rincon Group Sky Island Alliance

Southwestern Biological Institute

Tortolita Alliance

Tucson Audubon Society

Tucson Herpetological Society

Tucson Mountains Association

Wildlands Network

Chair Sharon Bronson and Members Pima County Board of Supervisors 33 N. Stone Ave, 11th Floor Tucson, AZ 85701

RE: RESOLUTION NO. 2021 – 50, In Opposition to Construction of the Western Option of an Interstate 11 Highway Proposal that Bypasses Tucson and Traverses Pristine and Invaluable Sonoran Desert

Chair Bronson and Members of the Board:

I want to thank you for placing Resolution No. 2021-50 on your August 16th Board of Supervisors agenda, reaffirming the Board's 2007 resolution in opposition to an I-10 Bypass (in the current federal and state process, this is now the Interstate 11 Preferred Alternative West Option).

The Coalition agrees with the Board of Supervisors' Resolution for the many reasons outlined in Resolution No. 2021-50. The proposed "West Option" significantly impacts our preserved and biologically important lands that have been protected for decades in Pima County. The Sonoran Desert Conservation Plan and Multi-Species Conservation Plan that were developed by the County in the last two decades with ongoing implementation today, have resulted in enormous strides in protecting lands and buffeted a century of public lands designations. A new freeway also contradicts Pima County's commitments toward policies and actions to mitigate climate change. Transportation projects that increase capacity for car and truck travel will have an enormous negative effect on climate change. We need to be engaging in the opposite type of transportation planning, prioritizing projects that increase non-fossil fuel-burning transportation options.

We believe it is important to reaffirm your position opposing any new freeway in Avra Valley, and specifically the Interstate 11 Preferred Alternative West Option now being considered, as the Federal Highway Administration and Arizona Department of Transportation finalize the Tier 1 Environmental Impact Statement and move toward a Record of Decision.

Thank you for this Resolution. I hope that the Board of Supervisors will unanimously support this on August 16th.

Sincerely,

Carolyn Campbell Executive Director

Carolyn Campbell

From:

Topor, Irene L - (ilt) <ilt@arizona.edu>

Sent:

Monday, August 16, 2021 5:53 AM

To:

COB_mail

Cc:

Topor, Irene L - (ilt)

Subject:

I-11 opposition through Avra Valley

CAUTION: This message and sender come from outside Pima County. If you did not expect this message, proceed with caution. Verify the sender's identity before performing any action, such as clicking on a link or opening an attachment.

rear Pima County Board of Supervisors,

Thank you for drafting and considering a resolution that opposes the West Option for I-sa support this resolution and encourage you to please vote YES on this resolution at your meeting on...

Thank you for opposing a new highway located in an area that would sever critical wildlife corridors, have a negative impact on Saguaro National Park and the Arizona Sonoran Desert Museum, and affect protected public lands.

From:

Frank Staub <

Sent:

Monday, August 16, 2021 2:37 AM


To:


COB_mail


Subject:


Don't Destroy This Desert - No I-11 West of the Tucson Mts

CAUTION: This message and sender come from outside Pima County. If you did not expect this message, proceed with caution. Verify the sender's identity before performing any action, such as clicking on a link or opening an attachment.






























If interstate 11 is built west of the Tucson Mountains it would pass through some or all of these scenes, all of which show unspoiled desert areas within the proposed western I-11 corridor.

That would not only be a tragedy for Pima County, but also for the world because it would forever damage the rural and natural character of some of America's great landscapes.

I hope you will use the strongest language possible to oppose Interstate 11 through Avra Valley and Picture Rocks.

If you would like to see additional pictures of what would be lost if Interstate 11 is built away from the existing interstates go to: https://www.frankstaub.com/Folders/Here-Today-Projects-I-11-Bike-Ranch-Villages-at-Vigneto/Interstate-11-What-Would-be-Lost

Thanks for your attention and thanks for this opportunity to express my opinion.

Frank Staub Sent from Mail for Windows

From:

Frank Staub <

Sent:

Monday, August 16, 2021 3:02 AM

To:


COB_mail


Subject:

Don't Let I-11 Damage These Riparian Areas

CAUTION: This message and sender come from outside Pima County. If you did not expect this message, proceed with caution. Verify the sender's identity before performing any action, such as clicking on a link or opening an attachment.
















As you probably know, riparian environments are vital parts of every terrestrial ecosystem. That's especially true in the desert.

Each of these scenes show riparian areas within the proposed western I-11 corridor in Pima County. The highway could do serious damage to each.

I hope you will use the strongest language possible to oppose Interstate 11 through Avra Valley and Picture Rocks.

If you would like to see additional pictures of what would be lost if Interstate 11 is built away from the existing interstates go to: https://www.frankstaub.com/Folders/Here-Today-Projects-I-11-Bike-Ranch-Villages-at-Vigneto/Interstate-11-What-Would-be-Lost

Thanks for your attention and thanks for this opportunity to express my opinion.

Frank Staub

Sent from Mail for Windows

From:

Frank Staub <

Sent:

Monday, August 16, 2021 3:52 AM

To:

COB_mail

Subject:

Don't Let I-11 Destroy The Rural Heart of Avra Valley and Picture Rocks

CAUTION: This message and sender come from outside Plma County. If you did not expect this message, proceed with caution. Verify the sender's identity before performing any action, such as clicking on a link or opening an attachment.

If interstate 11 is built West of the Tucson Mountains it would cause some people to lose their homes, force others to live next to a noisy interstate, and destroy the rural character of a number of neighborhoods. At least one those scenarios fits the subjects in each of these photos, all of which were shot within the western I-11 corridor.

